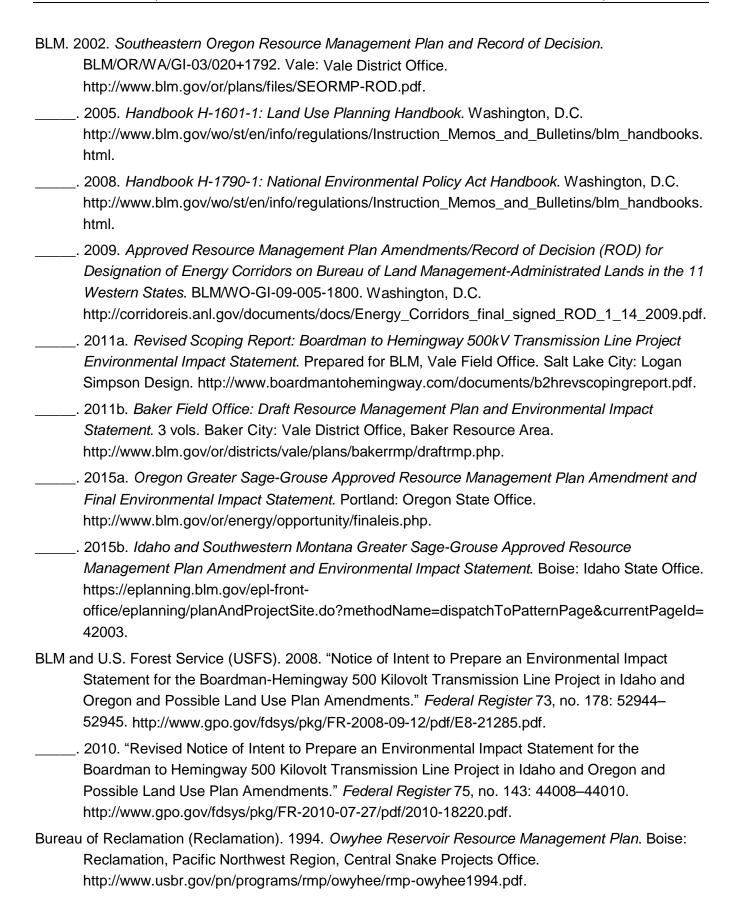
Chapter 6 REFERENCES

EXECUTIVE SUMMARY

ı	of Land Management (BLM). 1989. <i>Baker Resource Management Plan: Record of Decision,</i> Rangeland Program Summary. Baker City: Vale District Office, Baker Resource Area. http://www.blm.gov/or/plans/files/Baker_RMP.pdf.
(1999. Owyhee Resource Management Plan. Boise: Lower Snake River District, Boise Field Office. https://eplanning.blm.gov/epl-front-office/projects/lup/35607/41983/44484/Owyhee_RMP_ROD_1999.pdf.
E	2002. Southeastern Oregon Resource Management Plan and Record of Decision. BLM/OR/WA/GI-03/020+1792. Vale: Vale District Office. http://www.blm.gov/or/plans/files/SEORMP-ROD.pdf.
ı	2011. Revised Scoping Report: Boardman to Hemingway 500kV Transmission Line Project Environmental Impact Statement. Prepared for BLM, Vale Field Office. Salt Lake City: Logan Simpson Design. http://www.boardmantohemingway.com/documents/b2hrevscopingreport.pdf
(d U.S. Forest Service (USFS). 2008. "Notice of Intent to Prepare an Environmental Impact Statement for the Boardman-Hemingway 500 Kilovolt Transmission Line Project in Idaho and Oregon and Possible Land Use Plan Amendments." <i>Federal Register</i> 73, no. 178: 52944–52945. http://www.gpo.gov/fdsys/pkg/FR-2008-09-12/pdf/E8-21285.pdf.
[[2010. "Revised Notice of Intent to Prepare an Environmental Impact Statement for the Boardman to Hemingway 500 Kilovolt Transmission Line Project in Idaho and Oregon and Possible Land Use Plan Amendments." <i>Federal Register</i> 75, no. 143: 44008–44010. http://www.gpo.gov/fdsys/pkg/FR-2010-07-27/pdf/2010-18220.pdf.
	ower Company. 2007a. Application for Transportation and Utility Systems and Facilities on Federal Lands, Standard Form 299 (December). Submitted to BLM (OROR-065375). Boise.
	2007b. Boardman to Hemingway Transmission Line Project. Preliminary Plan of Development. Boise.
	2010a. Application for Transportation and Utility Systems and Facilities on Federal Lands, Standard Form 299. Revised application (June). Boise.
:	2010b. Boardman to Hemingway Transmission Line Project Siting Study. Boise.
	2011a. Application for Transportation and Utility Systems and Facilities on Federal Lands, Standard Form 299 (February). Revised application. Boise.
	2011b. Application for Transportation and Utility Systems and Facilities on Federal Lands, Standard Form 299 (November). Revised application. Boise.

Idaho Power Company. 2011c. Revised Plan of Development: Boardman to Hemingway Transmission Line Project (February). Boise.
2011d. Revised Plan of Development: Boardman to Hemingway Transmission Line Project (November). Boise.
2012. Boardman to Hemingway Transmission Line Project Supplemental Siting Study. Boise. http://www.boardmantohemingway.com/documents/20120609_IPC_SitingStudySupplement.pd
2015a. Application for Transportation and Utility Systems and Facilities on Federal Lands. Standard Form 299 (September). Revised application. Boise
2015b. Application for Transportation and Utility Systems and Facilities on Federal Lands. Standard Form 299 (November). Revised application. Boise.
2015c. Application for Easement on Naval Weapons System Training Facility Boardman to Naval Air Station Whidbey Island (June). Boise.
2015d. Integrated Resource Plan 2015 (June). Boise.
2016. Application for Transportation and Utility Systems and Facilities on Federal Lands. Standard Form 299 (May). Revised application. Boise.
International Commission on Non-Ionizing Radiation Protection (ICNIRP). 1998. "Guidelines for Limitin Exposure to Time-Varying Electric, Magnetic, and Electromagnetic Fields (up to 300 GHz)." Health Physics 74, no. 4: 494–522. http://www.icnirp.org/cms/upload/publications/ICNIRPemfgdl.pdf.
2010. "Guidelines for Limiting Exposure to Time-Varying Electric and Magnetic Fields (1 Hz to 100 kHz)." <i>Health Physics</i> 99, no. 6: 818–836.
http://www.icnirp.org/cms/upload/publications/ICNIRPLFgdl.pdf.
Oregon Natural Desert Association v. BLM. 2010. 9th Circuit. Docket No. 05-35931. Filed August 31, 2010.
U.S. Forest Service (USFS). 1991. Manual Amendment 2600-91-5.
Chapter 1 Introduction Baker County. 1983. Comprehensive Land Use Plan (as amended), Ordinance 83-2. Baker City: Baker County.
2010. Baker County Natural Resources Plan. Prepared for Baker County Board of Commissioners. Baker City: Baker County Natural Resources Advisory Committee.
Bureau of Land Management (BLM). 1989. Baker Resource Management Plan: Record of Decision, Rangeland Program Summary. Baker City: Vale District Office, Baker Resource Area. http://www.blm.gov/or/plans/files/Baker_RMP.pdf.
1999. Owyhee Resource Management Plan. Boise: Lower Snake River District, Boise Field Office. https://eplanning.blm.gov/epl-front-office/projects/lup/35607/41983/44484/Owyhee_RMP_ROD_1999.pdf.



- Reclamation. 2008. Engineering and O & M Guidelines for Crossings: Bureau of Reclamation Water Conveyance Facilities (canals, Pipelines, and Similar Facilities). Colorado.
- Hagen, C. 2011. *Greater Sage-Grouse Conservation Assessment and Strategy for Oregon: A Plan to Maintain and Enhance Populations and Habitat.* Bend: Oregon Department of Fish and Wildlife. http://www.dfw.state.or.us/wildlife/sagegrouse/docs/20110422_GRSG_April_Final%2052511.pd f.

• •	07a. Application for Transportation and Utility Systems and Facilities on ndard Form 299 (December). Submitted to BLM (OROR-065375). Boise.
2007b. Boardman t Boise.	o Hemingway Transmission Line Project. Preliminary Plan of Development.
• •	or Transportation and Utility Systems and Facilities on Federal Lands, (April). Submitted to USFS. Amended application.
2009. "Letter from I manager, April 3."	D.J. Dockter, Idaho Power Company to L. Lucero, BLM national project
• •	for Transportation and Utility Systems and Facilities on Federal Lands, (June). Revised application. Boise.
2010b. Boardman t	o Hemingway Transmission Line Project Siting Study. Boise.
2010c. <i>Preliminary</i> (June). Boise.	Plan of Development: Boardman to Hemingway Transmission Line Project
	for Transportation and Utility Systems and Facilities on Federal Lands, (February). Revised application. Boise.
• •	for Transportation and Utility Systems and Facilities on Federal Lands, (November). Revised application. Boise.
2011c. Revised Pla (February). Boise.	n of Development: Boardman to Hemingway Transmission Line Project
2011d. Revised Pla (November). Boise.	nn of Development: Boardman to Hemingway Transmission Line Project
	Hemingway Transmission Line Project Supplemental Siting Study. Boise. antohemingway.com/documents/20120609_IPC_SitingStudySupplement.pdf.
2013. Integrated Re	esource Plan (June). Boise.
• •	for Transportation and Utility Systems and Facilities on Federal Lands. (September). Revised application. Boise.
• •	for Transportation and Utility Systems and Facilities on Federal Lands. (November). Revised application. Boise.
• •	for Easement on Naval Weapons System Training Facility Boardman to hidbey Island (June). Boise.

- Idaho Power Company. 2015d. Integrated Resource Plan 2015 (June). Boise. . 2016. Application for Transportation and Utility Systems and Facilities on Federal Lands. Standard Form 299 (May). Revised application. Boise. Malheur County. 1982. Malheur County Comprehensive Plan. Vale: Malheur County. Morrow County. 1986. Morrow County Comprehensive Plan (as amended). Vale: Morrow County. Owyhee County. 2002. Owyhee County Comprehensive Plan (as amended). Murphy: Owyhee County. Umatilla County. 1983. Umatilla County Comprehensive Plan (as amended). Pendleton: Umatilla County Planning Department. Union County, 1979. Land Use Plan: Union County, Oregon (as amended). La Grande: Union County Planning Department. U.S. Department of Energy (DOE) and BLM. 2008. Final Programmatic Environmental Impact Statement, Designation of Energy Corridors on Federal Land in the 11 Western States. DOE/EIS-0386. Washington, D.C.: Office of Electricity Delivery and Energy Reliability. http://corridoreis.anl.gov/documents/fpeis/index.cfm. U.S. Department of the Navy (Navy). 2012. Environmental Assessment, Integrated Natural Resources Management Plan for Naval Weapons Systems Training Facility Boardman, Boardman, Oregon. Whidbey Island: Navy, Naval Facilities Engineering Command Northwest and Naval Air Station Whidbey Island. 2013. Range Complex Management Plan for the Northwest Training Range Complex. Prepared for: Commander, U.S. Fleet Forces and Commander, U.S. Pacific Fleet, Pear Harbor; and Commanding Officer Engineering Field Activity, Northwest Naval Facilities Engineering Command. Contract No. N68711-02-D-8043. . 2015. Military Readiness Activities at Naval Weapons Systems Training Facility Boardman: Final Environmental Impact Statement. Silverdale. http://nwstfboardmaneis.com/DocumentsandReferences/EISDocuments/FinalEnvironmentalImp actStatement.aspx. . 2016. "Notice of Availability of Record of Decision for the Final Environmental Impact Statement for Military Readiness Activities at the Naval Weapons System Training Facility Boardman. Oregon." Federal Register 81, no. 68: 20627. U.S. Forest Service (USFS). 1990. Land and Resource Management Plan: Wallowa-Whitman National Forest. Baker City: Pacific Northwest Region, Wallowa-Whitman National Forest. http://www.fs.usda.gov/Internet/FSE_DOCUMENTS/stelprdb5260139.pdf.
- USFS. 2009. Designation of Section 368 Energy Corridors on National Forest System Land in 10
 Western States Decision by Secretary of Agriculture to Amend Land Management Plans
 Described as the Environmentally Preferred Alternative, Record of Decision. Washington, D.C.

Chapter 2 Proposed Action and Alternatives

Avian Power Line Interaction Committee (APLIC). 2006. Suggested Practices for Avian Protection on Power Lines: State of the Art in 2006. Sacramento: Edison Electric Institute, APLIC, and the California Energy Commission. . 2012. Reducing Avian Collisions with Power Lines: The State of the Art in 2012. Washington, D.C.: Edison Electric Institute and APLIC. Bonneville Power Administration (BPA). 2016. I-5 Corridor Reinforcement Project: Final Environmental Impact Statement. Portland: BPA. https://www.bpa.gov/Projects/Projects/I-5/Pages/EIS.aspx.Bureau of Land Management (BLM). 2008. Handbook H-1790-1: National Environmental Policy Act Handbook. Washington, D.C.: USDI, BLM. http://www.blm.gov/wo/st/en/info/regulations/Instruction Memos and Bulletins/blm handbooks. html. . 2009. Approved Resource Management Plan Amendments/Record of Decision (ROD) for Designation of Energy Corridors on Bureau of Land Management-Administrated Lands in the 11 Western States. BLMWO-GI-09-005-1800. Washington, D.C. http://corridoreis.anl.gov/documents/docs/Energy_Corridors_final_signed_ROD_1_14_2009.pdf. BLM, U.S. Forest Service, U.S. Fish and Wildlife Service, Environmental Protection Agency, and National Oceanic and Atmospheric Administration Fisheries (BLM, USFS, USFWS, EPA, and NOAA Fisheries). 2014. Updated Interior Columbia Basin Strategies: A Strategy for Applying the Knowledge Gained by the Interior Columbia Basin Ecosystem Management Project to the Revision of Land Use Plans and Project Implementation. BLM, USFS, USFWS, EPA, and NOAA Fisheries. http://www.icbemp.gov/html/ICBEMP Frameworkmemorandum-andstrategy_2014.pdf. Council of Environmental Quality (CEQ). 1981. Forty Most Asked Questions Concerning CEQ's National Environmental Policy Act Regulations. Washington, D.C. http://www.energy.gov/sites/prod/files/G-CEQ-40Questions.pdf. Idaho Power Company. 2010. Boardman to Hemingway Transmission Line Project Siting Study. Boise. _____. 2011. Revised Plan of Development: Boardman to Hemingway Transmission Line Project (November). Boise. . 2012. Boardman to Hemingway Transmission Line Project Supplemental Siting Study. Boise. http://www.boardmantohemingway.com/documents/20120609 IPC SitingStudySupplement.pdf. . 2015. Avian Protection Plan. Idaho Power Company. 2016. Comments and revisions to the project description for the Boardman to Hemingway Transmission Line Project. May 26. Institute of Electrical and Electronics Engineers. 2011. National Electrical Safety Code. Standard C2-

2011. New York: Institute of Electrical and Electronics Engineers Standards Association.

- Oregon State Police Oregon State Fire Marshal (OSFM). 2007. "Conflagrations' FAQs: What is the Conflagration Act?" Last modified July 2007. http://www.oregon.gov/OSP/SFM/Pages/Conflagration Information 2007.aspx.
- Oregon Department of Environmental Quality (ODEQ). 2003. "Wildfire Chapter: Oregon Natural Hazards Mitigation Plan." Last modified August 19, 2003. http://www.deq.state.or.us/aq/burning/wildfires/neap/appendixD.pdf.
- U.S. Department of Energy (DOE) and BLM. 2008. Final Programmatic Environmental Impact Statement, Designation of Energy Corridors on Federal Land in the 11 Western States. DOE/EIS-0386. Washington, D.C., Office of Electricity Delivery and Energy Reliability. http://corridoreis.anl.gov/documents/fpeis/index.cfm.
- U.S. Department of the Navy (Navy). 2015. *Military Readiness Activities at Naval Weapons Systems Training Facility Boardman: Final Environmental Impact Statement*. Silverdale: Navy. http://nwstfboardmaneis.com/DocumentsandReferences/EISDocuments/FinalEnvironmentalImpactStatement.aspx.
- USFS. 1995. Decision Notice and Finding of No Significant Impact for the Inland Native Fish Strategy: Interim Strategies for Managing Fish-Producing Watersheds in Eastern Oregon and Washington, Idaho, Western Montana and Portions of Nevada (INFISH). Washington, D.C. http://www.fs.usda.gov/Internet/FSE_DOCUMENTS/fsbdev3_033158.pdf.
- _____. 2009. Designation of Section 368 Energy Corridors on National Forest System Land in 10
 Western States Decision by Secretary of Agriculture to Amend Land Management Plans
 Described as the Environmentally Preferred Alternative, Record of Decision. Washington, D.C.
- USFS and BLM. 1995. Decision Notice/Decision Record Finding of No Significance Impact
 Environmental Assessment for the Interim Strategies for Managing Anadromous Fish-Producing
 Watersheds in Eastern Oregon and Washington, Idaho, and Portions of California (PACFISH).
 Washington, D.C. http://www.fs.usda.gov/Internet/FSE_DOCUMENTS/fsbdev3_033465.pdf.
- Western Electricity Coordinating Council (WECC). 2013. Separation of Multiple Circuits in a Corridor. Salt Lake City.

Chapter 3 Affected Environment and Environmental Consequences 3.1 Introduction

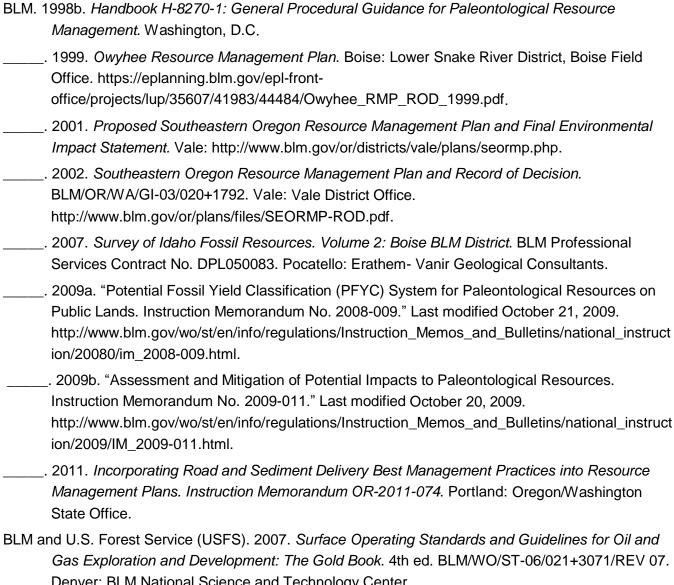
No references.

3.2 RESOURCES ANALYZED

No references.

3.2.1 EARTH RESOURCES

- Bureau of Land Management (BLM). 1989. *Baker Resource Management Plan: Record of Decision, Rangeland Program Summary*. Baker City: USDI, BLM, Vale District Office, Baker Resource Area. http://www.blm.gov/or/plans/files/Baker_RMP.pdf.
- _____. 1998a. Manual 8270: Paleontological Resource Management. Washington, D.C.



- Gas Exploration and Development: The Gold Book. 4th ed. BLM/WO/ST-06/021+3071/REV 07.

 Denver: BLM National Science and Technology Center.

 http://www.blm.gov/style/medialib/blm/wo/MINERALS__REALTY__AND_RESOURCE_PROTE
 CTION_/energy/oil_and_gas.Par.18714.File.dat/OILgas.pdf.
- Centers for Disease Control and Prevention. n.d. "Landslides and Mudslides: Fact Sheet." *Department of Health and Human Services*. Atlanta: Centers for Disease Control and Prevention. Accessed May 16, 2016. http://emergency.cdc.gov/disasters/landslides.asp.
- Colorado Geological Survey. 2016. "Debris Flows-Fans/Mudslides: A Definition." Accessed September 2016. http://coloradogeologicalsurvey.org/geologic-hazards/debris-flows-fans-mudslides/definition/.
- Department of Geology and Mineral Industries (DOGAMI). 2011a. "Oregon Geologic Data Compilation." Portland. http://www.oregongeology.com/sub/ogdc/index.htm.

- DOGAMI. 2011b. Statewide Landslide Information Database for Oregon, Release 2 [SLIDO-2]. Portland. CD-ROM.
- Environmental Protection Agency (EPA). 2012. *National Pollutant Discharge Elimination System General Permit for Discharges from Construction Activities*. Washington, D.C. http://www.epa.gov/npdes/pubs/cgp2012_finalpermit.pdf.
- Farooqui, S. M., J. D. Beaulieu, R. C. Bunker, D. E. Stensland, and R. E. Thoms. 1981. "Dalles Group: Neogene Formations Overlying the Columbia River Basalt Group in North-Central Oregon."

 Oregon Geology 43, no. 10: 131–141.
- Federal Emergency Management Agency (FEMA). 2016. "Definition of Flood Zones." Last modified April 27, 2016. https://www.fema.gov/flood-zones.
- Idaho Geological Survey. 2011. "Earthquakes in Idaho 1872–2000 (Beta version: 12.20.2004)." Accessed September 23, 2011. http://www.idahogeology.org/livemaps/IdahoEpicenters/index.html.
- Idaho Power Company. 2011. Revised Plan of Development: Boardman to Hemingway Transmission Line Project (November). Boise.
- International Code Council. 2011. 2012 International Building Code. Janesville: International Code Council, Inc.
- Louie, J. 1996. "What is Richter Magnitude?" *University of Nevada at Reno, Department of Geological Sciences and Engineering, Nevada Seismological Laboratory*. Last modified October 9, 1996. http://crack.seismo.unr.edu/ftp/pub/louie/class/100/magnitude.html.
- Ludington, S., B. C. Moring, R. J. Miller, P. A. Stone, A. A. Bookstrom, D. R. Bedford, J. G. Evans, et al. 2007. *Preliminary Integrated Geologic Map Databases for the United States, Western States: California, Nevada, Arizona, Washington, Oregon, Idaho, and Utah.* USGS Open-file Report No. 2005-1305.
- Natural Resources Conservation Service (NRCS). 2015. "Soil Data Viewer." *NRCS Soils*. Accessed June 2015. http://soils.usda.gov/sdv/index.html.
- Office of Pipeline Safety (OPS). 1996. *Natural Disaster Study: National Pipeline Risk Index Technical Report (Task 2)*. Washington, D.C.: The Federal Emergency Management Agency Mitigation Directorate and the U.S. Department of Transportation, Research and Special Programs Administration.
- Oregon Department of Environmental Quality (ODEQ). 2010. "NPDES Stormwater Discharge Permits-Construction Activities." *Water Quality Permit Program*. Portland: Oregon Department of Environmental Quality. Accessed December 1, 2016. http://www.deq.state.or.us/wq/stormwater/construction.htm.
- Pritchard, D. 2011. BLM Vale District Office archaeologist. Personal communication regarding Vale District paleontological resources. April 18, 2011.

- Scott, W. E., R. M. Iverson, J. W. Vallance, and W. Hildreth. 1995. *Volcanic Hazards in the Mount Adams Region, Washington*. USGS Open-file Report No. 95-492. USDI, USGS. http://vulcan.wr.usgs.gov/Volcanoes/Adams/Hazards/OFR95-492/OFR95-492.pdf.
- Shotwell, J. A. 1970. *Pliocene Mammals of Southeast Oregon and Adjacent Idaho*. Bulletin of the Museum of Nation History No. 17. Eugene: Museum of Natural History, University of Oregon.
- Smith, G. R., K. Swirydczuk, P. G. Kimmel, and B. H. Wilkinson. 1982. "Fish Biostratigraphy of Late Miocene to Pleistocene Sediments of the Western Snake River Plain, Idaho." *Cenozoic Geology of Idaho: Idaho Bureau of Mines and Geology* 26: 519–541.
- Strelile, G. P., K. D. Shields, J. L. Stroh, L. M. Bagaasen, G. Whelan, J. P. McDonald, J. G. Droppo, et al. 1996. "5.3.2 Soil Erodibility Factor." In *The Multimedia Environmental Pollutant Assessment System (MEPAS): Source-Term Release Formulations*. Richland: DOE, Pacific Northwest National Laboratory. http://mepas.pnnl.gov/mepas/formulations/source_term/5_0/5_32/5_32.html.
- Uinta Paleontological Associates. 2010. Assessment of Existing Paleontological Data and Results of Preliminary Field Surveys on Public Lands Along the Proposed Sunstone Pipeline Corridor in Oregon.
- USGS. 2013. "Landslide Types and Processes." Last modified January 9, 2013. http://pubs.usgs.gov/fs/2004/3072/fs-2004-3072.html.
- _____. 2016. "U.S. Volcanoes and Current Activity Alerts." Accessed August 2016. http://volcanoes.usgs.gov/index.html.

3.2.2 WATER RESOURCES

- Bureau of Land Management (BLM). 2008. *Handbook H1740-2: Integrated Vegetation Management*. Washington, D.C.: USDI, BLM. http://www.blm.gov/style/medialib/blm/wo/Information_Resources_Management/policy/blm_handbook.Par.59510.File.dat/H-1740-2.pdf.
- Cowardin, L. M., V. Carter, F. C. Golet, and E. T. LaRoe. 1979. *Classification of Wetlands and Deepwater Habitats of the United States*. FWS/OBS-79/31. Washington, D.C.: USDI, USFWS, Office of Biological Services.
- Danehy, R. J., C. G. Colson, K. Parrett, and S. D. Duke. 2005. "Patterns and Sources of Thermal Heterogeneity in Small Mountain Streams within a Forested Setting." *Forest Ecology and Management* 208, no. 1–3: 287–302.
- Environmental Protection Agency (EPA). 2012. "National Pollutant Discharge Elimination System: General Permit for Discharges from Construction Activities." Last modified February 16, 2012. http://www.epa.gov/npdes/pubs/cgp2012_finalpermit.pdf.
 ______. 2013a. "Sole Source Aquifers Region 10: The Pacific Northwest." Last modified May 19, 2013. https://yosemite.epa.gov/r10/water.nsf/Sole+Source+Aquifers/ssamaps.
 ______. 2013b. "Level III Ecoregions of the Continental United States." National Health and Environmental Effects Research Laboratory. Last modified April, 2013. ftp://newftp.epa.gov/EPADataCommons/ORD/Ecoregions/us/Eco_Level_III_US.pdf.
 ______. 2016a. "Region 10 Summary of State Information: Impaired Waters Listed by State." Last modified May 19, 2016. https://ofmpub.epa.gov/waters10/attains_region_cy.control?p_region=10#imp_water_by_state.
 ______. 2016b. "An Overview of the Sole Source Aquifer Protection Program in EPA Region 10." Last modified May 6, 2016. https://yosemite.epa.gov/r10/water.nsf/Sole+Source+Aquifers/Overview/.
 _____. 2016c. "Region 10 Summary of State Information: Approved TMDLs By State." Last modified May 19, 2016.
- Federal Emergency Management Agency (FEMA). 2015a. "The National Flood Insurance Program." Last modified December 10, 2015. http://www.fema.gov/national-flood-insurance-program.
- FEMA. 2015b. "Map Service Center: National Flood Hazard Level (by County)." Accessed May 9, 2015. https://msc.fema.gov/portal.

https://ofmpub.epa.gov/waters10/attains_region_cy.control?p_region=10#tmdls_by_state.

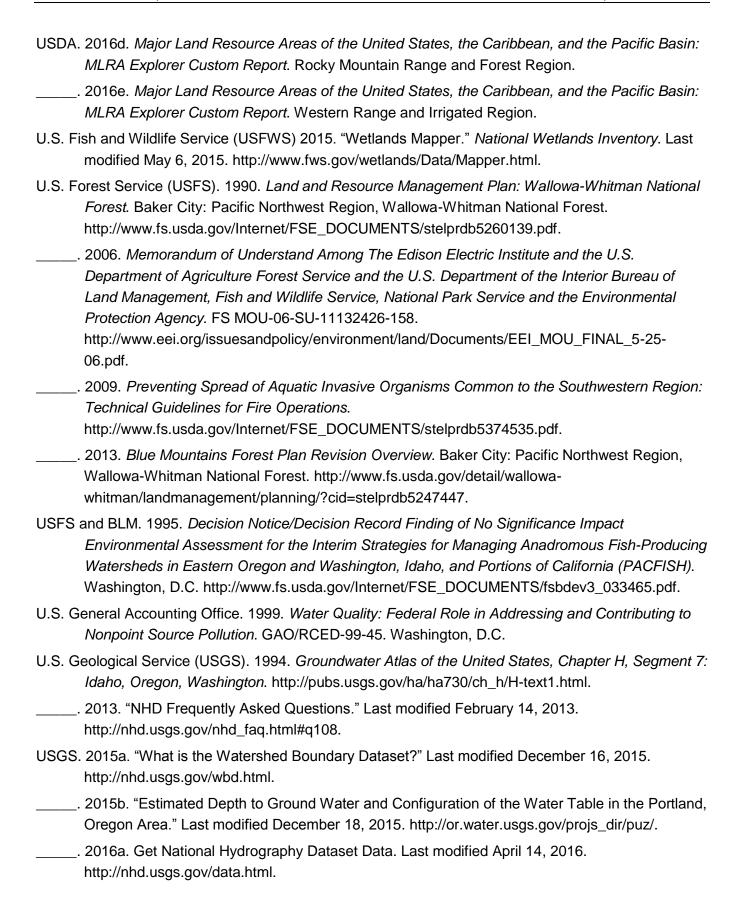
- Gergely, K. J., and A. McKerrow. 2013. *Land Cover—National Inventory of Vegetation and Land Use*. USGS Fact Sheet 2013–3085. USGS. http://pubs.usgs.gov/fs/2013/3085/.
- Grossmann, E. B., J. S. Kagan, J. A. Ohmann, H. May, M. J. Gregory, and C. Tobalske. 2008. *The Pacific Northwest Regional Gap Analysis Project Final Report on Land Cover Mapping Methods, MRCL Map Zones 2 and 7.* Corvallis: Institute for Natural Resources, Oregon State University.
 - http://lemma.forestry.oregonstate.edu/export/pubs/grossmann_etal_2008_gap27_report.pdf.

- Homer, C. H., J. A. Fry, and C. A. Barnes. 2012. *The National Land Cover Database*. USGS Fact Sheet 2012-3020. USGS.
- Idaho Department of Environmental Quality (IDEQ). 2014. *Idaho 2012 Integrated Report*. Boise: State of Idaho. http://www.deq.idaho.gov/media/1117323/integrated-report-2012-final-entire.pdf.
- Idaho Department of Water Resources (IDWR). 2012. "Geospatial Gateway: All Permitted Wells." Last modified 2012. http://idwr.idaho.gov/wells/.
- _____. 2015. "Geospatial Data Gateway." Last modified 2015. http://research.idwr.idaho.gov/index.html#GIS-Data.
- Idaho Power Company. 2011. Resource Report 7 Wetlands and Waters of the United States,
 Boardman to Hemingway Transmission Line Project. Prepared for Idaho Power Company.
 Boise: Tetra Tech.
- _____. 2012. Resource Report 6 Water and Fisheries, Boardman to Hemingway Transmission Line Project. Prepared for Idaho Power Company. Boise: Tetra Tech.
- Jones, K. L., G. C. Poole, E. J. Quaempts, S. O'Daniel, and T. Beechie. 2008. *Umatilla River Vision*. CTUIR DNR. www.ykfp.org/par10/html/CTUIR%20DNR%20Umatilla%20River%20Vision%20100108.pdf.
- Kentula, M. E. 2004. "A Step Toward a Landscape Approach in Riparian Restoration." *Restoration Ecology* 4, no. 4S: 2–3.
- Naiman, R. J., and R. E. Bilby, eds. 1998. *River Ecology and Management: Lessons from the Pacific Coastal Ecoregion*. New York: Springer-Verlag.
- Office of Pipeline Safety (OPS). 1996. *Natural Disaster Study: National Pipeline Risk Index Technical Report (Task 2)*. Prepared by FEMA Mitigation Directorate. Washington, D.C.: USDOT, Research and Special Programs Administration, Office of Pipeline Safety.
- Oregon Biodiversity Information Center (ORBIC) and The Wetlands Conservancy (TWC). 2009. "Oregon Wetlands Cover." *Oregon Spatial Data Library*. Corvallis. http://spatialdata.oregonexplorer.info/geoportal/catalog/main/home.page;jsessionid=43985768F 6231A9573AFF645B40FD932.liboeapp1.
- Oregon Department of Environmental Quality (ODEQ). 1996. *Oregon Drinking Water Protection Program*. Oregon Health Authority. http://public.health.oregon.gov/healthyenvironments/drinkingwater/sourcewater/pages/whppsum.aspx.
- ODEQ. 2012. Water Quality: Water Quality Assessment Database: Oregon's 2012 Integrated Report Assessment Database and 303(d) List. http://www.deq.state.or.us/wq/assessment/rpt2012/search.asp.
- _____. 2013. "Map Notes for Countywide Drinking Water Source Areas for Public Water Systems." Last modified April 24, 2013. http://www.deq.state.or.us/wg/dwp/docs/swcountymapnotes.pdf.

- ODEQ. 2014. "Water Quality: Oregon Drinking Water Protection Program: Oregon's Source Water Assessment Results and Maps." Last modified 2014. http://www.deq.state.or.us/wq/dwp/results.htm.
- ODEQ and Oregon Department of Human Services (ODHS). 2011. Groundwater Drinking Water Source Areas. Oregon Spatial Data Library. Portland. http://spatialdata.oregonexplorer.info/GPT9/catalog/search/resource/details.page?uuid=%7B35 221DD3-E941-439F-A58A-91357F4AA95D%7D.
- Oregon Water Resources Department (OWRD). 2013. "Map Library." Last modified March 2013. http://apps.wrd.state.or.us/apps/gis/gis_map_library/. . 2016. "Water Level Data and Hydrographs." Accessed May 6, 2016. https://www.oregon.gov/owrd/pages/gw/well_data.aspx.
- Ponce, V. M. 2006. Groundwater Utilization and Sustainability. San Diego: San Diego State University. http://groundwater.sdsu.edu/.
- Sheldon, D., T. Granger, T. Hruby, P. Johnson, K. Harper, A. McMillan, S. Stanley, et al. 2005. Wetlands in Washington State - Volume 1: A Synthesis of the Science. Lacey: Washington State Department of Ecology.
- State of Idaho. 2016. "State of Idaho, Division of Environmental Quality, Ground Water Program: Idaho Source Water Assessment Plan." Last modified 2016. http://www.deg.idaho.gov/waterquality/source-water/assessments/.
- State of Oregon. 2011. "Oregon Model Companion Flood Damage Prevention Ordinance: All Zones, Optional Provisions." Last modified September 29, 2011. https://www.oregon.gov/LCD/HAZ/docs/floods/final_ormod_9_29_2011.pdf.
- U.S. Army Corps of Engineers (USACE). 2008. "Compensatory Mitigation for Losses of Aquatic Resources: Final Rule." Federal Register 73, no. 70: 19594–19705.
- U.S. Department of Agriculture (USDA). 2013. "Web Soil Survey 2.0 General Soils Descriptions." Natural Resource Conservation Service. Last modified December 6, 2013. http://websoilsurvey.sc.egov.usda.gov/App/HomePage.htm. . 2015. "National Aerial Imagery Program." Farm Service Agency. Last modified 2015. https://gdg.sc.egov.usda.gov/. . 2016a. "Web Soil Survey 2.0 Description–Depth to Water Table." Natural Resource
- Conservation Service. Last modified 2016.

http://websoilsurvey.sc.egov.usda.gov/App/WebSoilSurvey.aspx.

- ____. 2016b. Major Land Resource Areas of the United States, the Caribbean, and the Pacific Basin: MLRA Explorer Custom Report. Northwestern Wheat and Range Region.
- . 2016c. Major Land Resource Areas of the United States, the Caribbean, and the Pacific Basin: MLRA Explorer Custom Report. Northwestern Forest, Forage and Specialty Crop Region.



USGS. 2016b. "National Water Information System, Well No. 72019." Last modified May 6, 2016. http://waterdata.usgs.gov/nwis/uv/?site_no=433705116110601&PARAmeter_cd=72019,72020, 62611.

3.2.3 **VEGETATION RESOURCES**

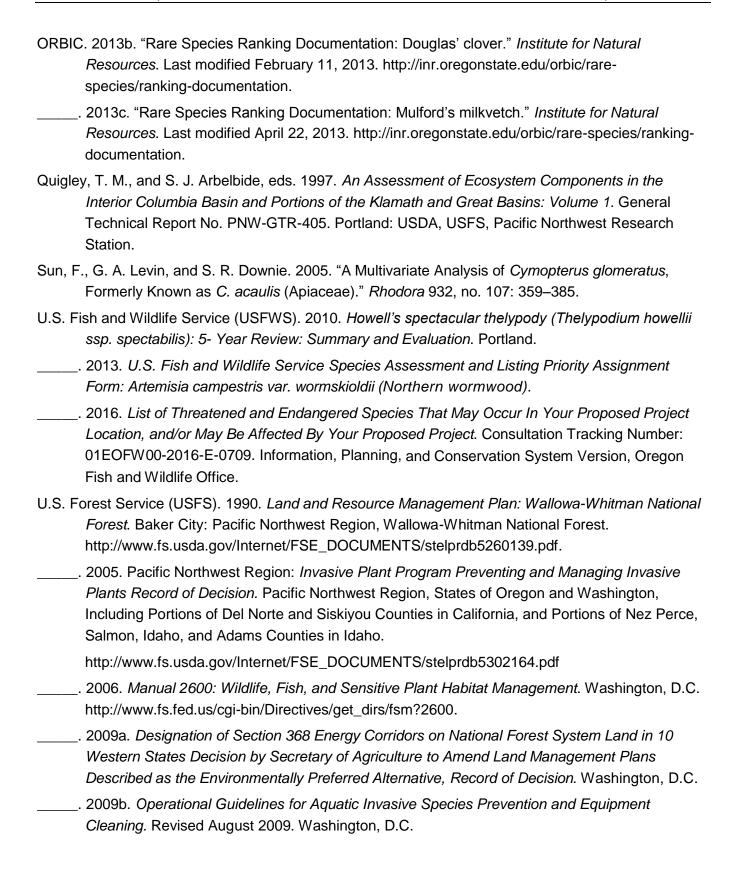
- Ahlenslager, K., and L. Potash. 2007. Conservation Assessment for 13 Species of Moonworts (Botrychium Swartz Subgenus Botrychium). Region 6, Conservation Assessment. USDA, USFS Region 6, and USDI BLM Oregon and Washington State Offices. http://www.blm.gov/or/plans/surveyandmanage/files/ca-va-botrychium-13-species-2007-04-18.pdf.
- Aubry, C., D. Goheen, R. Shoal, T. Ohlson, T. Lorenz, A. Bower, C. Mehmel, et al. 2008. *Whitebark Pine Restoration Strategy for the Pacific Northwest 2009–2013*. Region 6 Report. Portland: USDA, USFS, Pacific Northwest Region.
- Balch, J. K., B. A. Bradley, C. M. D'Antonio, and J. Gomez-Dans. 2012. "Introduced Annual Grass Increases Regional Fire Activity Across the Arid Western USA (1980–2009)." *Global Change Biology* 19: 173–183.

Bureau of Land Management (BLM). 1989. Baker Resource Management Plan: Record of Decision,

- Rehabilitation 2-15 Plan: J88B Soda. Vale/Boise: Vale/Boise District, Malheur/Owyhee Field Offices.
- ——.2016. "BLM Idaho Botany: Special Status Plant List." Last modified May 12, 2016. http://www.blm.gov/id/st/en/prog/botany0.html.
- California Public Utilities Commission (CPUC) and BLM. 2011. Final Environmental Impact
 Report/Environmental Impact Statement for East County Substation, Tule Wind, and Energia
 Sierra Juarez Gen-Tie Projects. Prepared for CPUC and BLM. Dudek.
- Carex Working Group. 2008. "Carex cordillerana ecology and range." Carex Working Group. Last modified October 29, 2008. http://www.carexworkinggroup.com/pages/october2008.html.

- Colorado Natural Heritage Program (CNHP). 2005. "Rocky Mountain Aspen Forest and Woodland." *Colorado Natural Heritage Program.* Last modified September 2005. http://www.cnhp.colostate.edu/download/projects/eco_systems/pdf/RM_Aspen_Forest_and_Woodland.pdf.
- Currin, R., M. Groberg, and R. Meinke. 2010. *Creating New Populations of Thelypodium howellii ssp. spectabilis (Howell's spectacular thelypody) at Baldock Slough 2009 Report*. Prepared for USFWS, Region 1. Salem: ODA.
- Environmental Protection Agency (EPA). 2013. "Level III Ecoregions of the Continental United States." National Health and Environmental Effects Research Laboratory. Last modified April 2013. ftp://newftp.epa.gov/EPADataCommons/ORD/Ecoregions/us/Eco_Level_III_US.pdf.
- Franklin, J. F., and C. T. Dyrness. 1988. *Natural Vegetation of Oregon and Washington*. Corvallis: Oregon State University Press.
- Gray, E., M. Petix, and M. Bahm. 2015. *Astragalus mulfordiae: Population Dynamics and the Effect of Cattle Grazing in the Vale District, BLM.* Progress Report to the BLM Vale District. Corvallis: Institute for Applied Ecology.
- Harrison, R. D., N. J. Chatterton, R. J. Page, M. Curto, K. H. Asay, K. B. Jensen, and W. H. Horton. 1996. Competition, Biodiversity, Invasion, and Wildlife Usage of Selected Introduced Grasses in the Columbia and Great Basins. Research Report No. 155. Logan: Utah Agricultural Experiment Station, Utah State University.
- Idaho Fish and Wildlife Information System (IFWIS). 2016. "Idaho Species Catalog: Species Conservation Status." *IDFG*. Accessed May 16, 2016. https://idfg.idaho.gov/species/taxa/list.
- Idaho State Department of Agriculture (ISDA). 2012. *The Idaho Invasive Species Strategic Plan (2012–2016)*. Boise.
- Interagency Special Status/Sensitive Species Program (ISSSSP) 2015a. *Final State Director's Special Status Species List. Instruction Memorandum No. OR-2015-028*. Portland: USDI, BLM, Oregon/Washington State Office. http://www.fs.fed.us/r6/sfpnw/issssp/documents3/im-or-2015-028.pdf.
- _____. 2015b. Region 6 Updated Regional Forester Special Status Species List. Portland: USFS, Pacific Northwest Region. http://www.fs.fed.us/r6/sfpnw/issssp/documents3/2670-1950-final-sss-list-20150721.pdf.
- Mancuso, M. 1999. A Review of Astragalus mulfordiae (Mulford's milkvetch) in Idaho, and Results of Field Investigations in the Owyhee Front and Boise Foothills. Boise: IDFG. https://fishandgame.idaho.gov/ifwis/idnhp/cdc_pdf/u99man03.pdf.
- Miller, R. F., J. C. Chambers, D. A. Pyke, F. B. Pierson, C. J. Williams. 2013. *A Review of Fire Effects on Vegetation and Soils in the Great Basin Region: Response and Ecological Site Characteristics*. General Technical Report No. RMRS-GTR-308. Fort Collins: USDA, USFS, Rocky Mountain Research Station. http://www.fs.fed.us/rm/pubs/rmrs_gtr308.pdf.

Mosely, R. 1994. The Status and Distribution of Cusick's False Yarrow (Cheaneactis cusickii) in Idaho. Boise: IDFG. https://fishandgame.idaho.gov/ifwis/idnhp/cdc_pdf/moser94e.pdf. NatureServe. 2006. International Ecological Classification Standard: Terrestrial Ecological Classifications. Arlington: NatureServe Central Databases. . 2012. "NatureServe Explorer: An Online Encyclopedia of Life. Version 7.1." Accessed 2012. http://www.natureserve.org/explorer. __. 2013. "NatureServe Explorer: An Online Encyclopedia of Life. Version 7.1." Accessed October 18, 2013. http://www.natureserve.org/explorer. Omernik, J. M. 1987. "Ecoregions of the Conterminous United States." Annals of the Association of American Geographers 77: 118-125. . 1995. "Ecoregions - A Framework for Environmental Management." In *Biological Assessment* and Criteria-Tools for Water Resource Planning and Decision Making, edited by W. S. Davis and T. P. Simon, 49-62. Boca Raton: Florida, Lewis Publishers. Oregon Department of Agriculture (ODA) 2014. "Oregon's Threatened, Endangered, and Candidate Plants." ODA. Last modified August 2014. http://www.oregon.gov/ODA/programs/PlantConservation/Pages/AboutPlants.aspx. . 2015. "Oregon Noxious Weed Profiles." Accessed August 2015. http://www.oregon.gov/ODA/programs/Weeds/OregonNoxiousWeeds/Pages/AboutOregonWee ds.aspx. Oregon Department of Fish and Wildlife (ODFW). 2006. The Oregon Conservation Strategy. Salem. Oregon Biodiversity Information Center (ORBIC). 2010a. "Rare Species Ranking Documentation: Snake River goldenweed." Institute for Natural Resources. Last modified July 26, 2010. http://inr.oregonstate.edu/orbic/rare-species/ranking-documentation. . 2010b. "Rare Species Ranking Documentation: Cronquist's stickseed." Institute for Natural Resources. Last modified July 12, 2010. http://inr.oregonstate.edu/orbic/rare-species/rankingdocumentation. . 2012a. "Rare Species Ranking Documentation: Oregon semaphore grass." Institute for Natural Resources. Last modified August 22, 2012. http://inr.oregonstate.edu/orbic/rarespecies/ranking-documentation. . 2012b. "Rare Species Ranking Documentation: Oregon princes plume." Institute for Natural Resources. Last modified October 3, 2012. http://inr.oregonstate.edu/orbic/rare-species/rankingdocumentation. ORBIC. 2012c. "Rare Species Ranking Documentation: Eriogonum calcareum." Institute for Natural Resources. Last modified October 4, 2012. http://inr.oregonstate.edu/orbic/rare-species/rankingdocumentation. . 2013a. Rare, Threatened, and Endangered Species of Oregon. Portland: Institute for Natural Resources, Portland State University. http://orbic.pdx.edu/documents/2013-rte-book.pdf.



- USFS and BLM. 1995. Decision Notice/Decision Record Finding of No Significance Impact
 Environmental Assessment for the Interim Strategies for Managing Anadromous Fish-Producing
 Watersheds in Eastern Oregon and Washington, Idaho, and Portions of California (PACFISH).
 Washington, D.C. http://www.fs.usda.gov/Internet/FSE_DOCUMENTS/fsbdev3_033465.pdf.
- U.S. Geological Survey (USGS). 2011. "Gap Analysis Program (GAP): National Land Cover, Version 2." Accessed May 2011. http://gapanalysis.usgs.gov/gaplandcover/viewer/.
- _____. 2015. "Geospatial Multi-Agency Coordination (GeoMAC): Wildland Fire Support." Geosciences and Environmental Change Science Center. Accessed May 17, 2016. http://rmgsc.cr.usgs.gov/outgoing/GeoMAC/.
- Whisenant, S. G. 1990. "Changing Fire Frequencies on Idaho's Snake River Plains: Ecological and Management Implications." In *Proceedings Symposium on Cheatgrass Invasion, Shrub Dieoff, and Other Aspects of Shrub Biology and Management: Las Vegas, NV, April 5–7, 1989*, compiled by E. D. McArthur, E. M. Romney, S. D. Smith, and P. T. Tueller, 4–10. Ogden.
- Wigglesworth, G. 2012. *Group 2 Special Status Plants Specialist Report*. Owyhee: BLM, Owyhee Field Office.
- Young, A. Mitchell, N. 1994. "Microclimate and vegetation edge effects in a fragmented podocarp-broadleaf forest in New Zealand." *Biological Conservation* (1)67: 63-72.

3.2.4 WILDLIFE RESOURCES

- Ager, A. A., B. K. Johnson, J. W. Kern, and J. G. Kie. 2003. "Daily and Seasonal Movements and Habitat Use by Female Rocky Mountain Elk and Mule Deer." *Journal of Mammalogy* 84: 1076–1088.
- Aldridge, C. L., and M. S. Boyce. 2007. "Linking Occurrence and Fitness to Persistence: Habitat-based Approach for Endangered Greater Sage-Grouse." *Ecological Applications* 117: 508–526.
- Aldridge, C. L., S. E. Nielsen, H. L. Boyce, J. W. Connelly, S. T. Knick, and M. A. Schroeder. 2008. "Range-wide Patterns of Greater Sage-Grouse Persistence." *Diversity and Distributions* 17: 983–994.
- Altman, B. 2000. Conservation Strategy for Landbirds in the Northern Rocky Mountains of Eastern Oregon and Washington, Version 1.0. Prepared for Oregon-Washington Partners in Flight. Corvallis: American Bird Conservancy.
- Arkle, R. S., and D. S. Pilliod. 2015. "Persistence at the Southern Edge of a 2,700 km Range: Columbia Spotted Frog Habitat in the Arid Great Basin, USA." *Ecology and Evolution* 5, no. 17: 3704–3724.
- Audubon Society. 2013. "Site Report: Boardman Grasslands." *Audubon Society*. Accessed May 23, 2013. http://netapp.audubon.org/IBA/Reports/2440.
- Avian Power Line Interaction Committee (APLIC). 2006. Suggested Practices for Avian Protection on Power Lines: State of the Art in 2006. Sacramento: Edison Electric Institute, APLIC, and the California Energy Commission.

- APLIC. 2012. Reducing Avian Collisions with Power Lines: The State of the Art in 2012. Washington, D.C.
- Baker, S. C., T. A. Spies, T. J. Wardlaw, J. Balmer, J. F. Franklin, and G. J. Jordan. 2013. "The Harvested Side of Edges: Effect of Retained Forests on the Re-establishment of Biodiversity in Adjacent Harvested Areas." Forest Ecology and Management 302: 107–121.
- Betts, B. J. 1990. "Geographic Distribution and Habitat Preferences of Washington Ground Squirrels (*Spermophilus washingtoni*)." *Northwestern Naturalist* 71: 27–37.
- Bissonette, J., and I. Storch. 2003. "Understanding Fragmentation: Getting Closer to 42." *Conservation Ecology* 7, no. 2: r5. http://www.consecol.org/vol7/iss2/resp5/.
- Blickley, J. L., D. Blackwood, and G. L. Patricelli. 2012. "Experimental Evidence for the Effects of Chronic Anthropogenic Noise on Abundance of Greater Sage-Grouse at Leks." *Conservation Biology* 26, no. 3: 461–471.
- Boyd, D. K., and D. H. Pletscher. 1999. "Characteristics of Dispersal in a Colonizing Wolf Population in the Central Rocky Mountains." *Journal of Wildlife Management* 63: 1094–1108.
- Braun, C. E. 1998. "Sage Grouse Declines in Western North America: What are the Problems?"

 Proceedings of Western Association of the Fish and Wildlife Agencies 78: 139–156.

 ______. 2006. "A Blueprint for Sage-grouse Conservation and Recovery." Unpublished report. Tucson:

 Grouse Inc.
- Braun, C. E., O. O. Oedekoven, and C. L. Aldridge, 2002. "Oil and Gas Development in Western North America: Effects on Sagebrush Steppe Avifauna with Particular Emphasis on Sage Grouse."

 Transactions of the North American Wildlife and Natural Resources Conference 67: 337–349.
- Bureau of Land Management (BLM). 2008. Manual 6840: Special Status Species Management.
 Washington, D.C.
 http://www.blm.gov/style/medialib/blm/wo/Information_Resources_Management/policy/blm_manual.Par.43545.File.dat/6840.pdf.
 ______. 2013. Final Environmental Impact Statement for the Gateway West Transmission Project.
 Cheyenne: Wyoming State Office.
 ______. 2015a. Oregon Greater Sage-Grouse Approved Resource Management Plan Amendment and Final Environmental Impact Statement. Portland: Oregon State Office.
 http://www.blm.gov/or/energy/opportunity/finaleis.php.
 _____. 2015b. Idaho and Southwestern Montana Greater Sage-Grouse Approved Resource Management Plan Amendment and Environmental Impact Statement. Boise: Idaho State Office.

_____. n.d. GIS shapefile depicting historical wildfire perimeters. GIS data received August 7, 2015.

office/eplanning/planAndProjectSite.do?methodName=dispatchToPatternPage¤tPageId=

https://eplanning.blm.gov/epl-front-

42003.

- BLM and U.S. Fish and Wildlife Service (USFWS). 2010. *Memorandum of Understanding between the U.S. Department of Interior Bureau of Land Management and the U.S. Fish and Wildlife Service to Promote the Conservation of Migratory Birds*. BLM MOU WO-230-2010-04. Washington, D.C.
- California Partners in Flight. 2005. The Sagebrush Bird Conservation Plan: A Resource for Protecting and Managing Sagebrush Habitats and Associated Birds in California. Version 1.0. Stinson Beach: California Partners in Flight and PRBO Conservation Science. http://www.sagegrouseinitiative.com/wp-content/uploads/2013/07/Calif-PartnersInFlight_SagebrushBirdPlan_Oct2005.pdf.
- Carpenter, J. C., M. S. Aldridge, and M.S. Boyce. 2010. "Sage-grouse Habitat Selection During Winter in Alberta." *Journal of Wildlife Management* 74: 1806–1814.
- Chambers, J. C., B. A. Roundy, R. R. Blank, S. E. Meyer, and A. Whittaker. 2007. "What Makes Great Basin Sagebrush Ecosystems Invisible by *Bromus Tectorum*?" *Ecological Society of America* 77, no. 1: 117–145.
- Coates, P. S., K. B. Howe, M. L. Csazza, and D. J. Delehanty. 2014a. "Common Raven Occurrence in Relation to Energy Transmission Line Corridors Transiting Human-Altered Sagebrush Steppe." *Journal of Arid Environments* 111: 68–78.
- _____. 2014b. "Landscape Alterations Influence Differential Habitat Use of Nesting Buteos and Ravens within Sagebrush Ecosystem: Implications for Transmission Line Development." Condor 116: 341–356.
- Connelly, J. W., and C. E. Braun. 1997. "Long-term Changes in Sage-Grouse (*Centrocercus urophasianus*) Populations in Western North America." *Wildlife Biology* 3: 229–234.
- Connelly, J. W., S. T. Knick, M. A. Schroeder, and S. J. Stiver. 2004. "Conservation Assessment of Greater Sage-Grouse and Sagebrush Habitats." Unpublished Report. Cheyenne: Western Association of Fish and Wildlife Agencies.
- Connelly, J. W., E. T. Rinkes, and C. E. Braun. 2011a. "Characteristics and Dynamics of Greater Sage-Grouse Populations." In *Greater Sage-Grouse: Ecology and Conservation of a Landscape Species and its Habitats*, edited by S. T. Knick and J. W. Connelly, 53–67. 38 vols. (Studies in Avian Biology). Berkeley: University of California Press.
- _____. 2011b. "Characteristics of Greater Sage-Grouse Habitats: A Landscape Species at Micro and Macro Scales." In *Greater Sage-Grouse: Ecology and Conservation of a Landscape Species and its Habitats*, edited by S. T. Knick and J. W. Connelly, 69–84. 38 vols. (Studies in Avian Biology). Berkley: University of California Press.
- Connelly, J. W., M. A. Schroeder, A. R. Sands, and C. E. Braun. 2000. "Guidelines to Manage Sage Grouse Populations and Their Habitats." *Wildlife Society Bulletin* 28: 967–985.
- Cresswell, W., J. Lind, and J.L. Quinn. 2010. "Predator-Hunting Success and Prey Vulnerability: Quantifying the Spatial Scale over which Lethal and Non-lethal Effects of Predation Occur." *Animal Ecology* 79, no. 3: 556–562.

- Darimont, C. T., and T. E. Reimchen. 2002. "Intra-hair Stable Isotope Analysis Implies Seasonal Shift to Salmon in Gray Wolf Diet." *Canadian Journal of Zoology* 80: 1–5.
- Delavan, J. L. 2008. "The Washington Ground Squirrel (*Spermophilus washingtoni*): Home Range and Movement by Habitat Type and Population Size in Morrow County, Oregon." Master's thesis, Portland State University.
- Dell'omo, G., D. Costantini, V. Lucini, G. Antonucci, R. Nonno, A. Polichetti. 2009. "Magnetic Fields Produced by Power Lines Do Not Affect Growth, Serum Melatonin, Leukocytes and Fledging Success in Wild Kestrels." *Cornparative Biochemistry and Physiology Part C: Toxicology and Pharmacology* 150: 372–376.
- D'Eon, R. 2007. "Harvest Block Spatial Configuration as a Function of Logging Road Density: Do Larger More Aggregated Blocks Create Less Road?" *BC Journal of Ecosystems and Management* 8, no. 1: 50–60.
- Dinkins, J. B., M. R. Conover, C. P. Kirol, and J. L. Beck. 2012. "Greater Sage-Grouse (*Centrocercus urophasianus*) Select Nest Sites and Brood Sites Away From Avian Predators." *The Auk* 128: 600–610.
- Dinkins, J. B., M. R. Conover, C. P. Kirol, J. L. Beck, and S. N. Frey. 2014. "Greater Sage-Grouse (*Centrocercus urophasianus*) Select Habitat Based on Avian Predators, Landscape Composition, and Anthropogenic Features." *The Condor* 116: 629–642.
- Doherty, K. E., D. E. Naugle, and B. L. Walker. 2010. "Greater Sage-Grouse Nesting Habitat: The Importance of Managing at Multiple Scales." *Journal of Wildlife Management* 74: 1544–1553.
- Doherty, K. E., D. E. Naugle, B. L. Walker, and J. M. Graham. 2008. "Greater Sage-Grouse Winter Habitat Selection and Energy Development." *Journal of Wildlife Management* 72: 178–195.
- Durtsche, B. M., C. J. Benson, and S. V. Stegman. 2010. "A GIS-based Habitat Model for the Greater Sage-Grouse in the Western United States." Unpublished Report. Denver: BLM, National Operations Center.
- Dzialak, M. R., C. V. Olson, S. M. Harju, S. L. Webb, and J. B. Winstead. 2012. "Temporal and Hierarchical Spatial Components of Animal Occurrence: Conserving Seasonal Habitat for Greater Sage-Grouse." *Ecosphere* 3, no. 4: 30.
- Ellis, K. L. 1984. Behavior of Lekking Sage-Grouse in Response to a Perched Golden Eagle. *Western Birds* 15: 37–38.
- _____. 1985. Effects of a New Transmission Line on Distribution and Aerial Predation of Breeding Male Sage-grouse. Sandy: Deseret Generation and Transmission Cooperative.
- Exponent. 2015. Research on Extremely Low Frequency Electric and Magnetic Fields. Menlo Park: Exponent.
- Faanes, C. A. 1987. *Bird Behavior and Mortality in Relation to Power Lines in Prairie Habitats*. General Technical Report No. 7. Washington, D.C.: USDI, USFWS.

- Fernie, K. J., D. M. Bird, R. D. Dawson, and P. C. Laguë. 2000. "Effects of Electromagnetic Fields on the Reproductive Success of American Kestrels." *Physiological and Biochemical Zoology* 73, no. 1: 60–65.
- Fernie, K. J., and S. J. Reynolds. 2005. "Effects of Electromagnetic Fields from Power Lines on Avian Reproductive Biology and Physiology: A Review." *Journal of Toxicology and Environmental Health* 8: 127–140.
- Forman, R. T. T., and L. E. Alexander. 1998. "Roads and Their Major Ecological Effects." *Annual Review of Ecology and Systematics* 29: 207–231.
- Gaines, L., M. Hemstrom, J. Kagan, and J. Salwasser. 2013. *Integrated Landscape Assessment Project Final Report*. Portland: The Institute for Natural Resources.
- Gaines, W. L., P. H. Singleton, and R. C. Ross. 2003. Assessing the Cumulative Effects of Linear Recreation Routes on Wildlife Habitats on the Okanogan and Wenatchee National Forests. Report No. PNW-GTR-586. Portland: USDA, USFS, Pacific Northwest Research Station.
- Garton, E. O., J. W. Connelly, J. S. Horne, C. A. Hagen, A. Moser, and M. A. Schroeder. 2011. "Greater Sage-Grouse Population Dynamics and Probability of Persistence." In *Greater Sage-Grouse: Ecology and Conservation of a Landscape Species and its Habitats*, edited by S. T. Knick and J. W. Connelly, 293–381. 38 vols. (Studies in Avian Biology). Berkeley: University of California Press.
- Gillian, J., E. Strand, J. W. Karl, K. Reese, T. Laninga, 2013. "Using Spatial Statistics and Point-Pattern Simulations to Assess the Spatial Dependency Between Greater Sage-Grouse and Anthropogenic Features." Wildlife Society Bulletin 37, no. 2: 301–310.
- Gilmer, D. S., and J. M. Wiehe. 1977. "Nesting by Ferruginous Hawks and Other Raptors in High Voltage Power Line Towers." *Prairie Naturalist* 9: 1–10.
- Green, D. M., H. Kaiser, T. F. Sharbel, J. Kearsley, and K. R. McAllister. 1997. "Cryptic Species of Spotted Frogs, *Rana pretiosa* Complex, in Western North America." *Copeia* 1997: 1–8.
- Green, D. M., T. F. Sharbel, J. Kearsley, and H. Kaiser. 1996. "Postglacial Range Fluctuation, Genetic Subdivision and Speciation in the Western North American Spotted Frog Complex, *Rana pretiosa*." *Evolution* 50: 374–390.
- _____. 2011. "Predation on Greater Sage-Grouse." In *Greater Sage-Grouse: Ecology and Conservation of a Landscape Species and its Habitats*, edited by S. T. Knick and J. W. Connelly, 95–100. 38 vols. (Studies in Avian Biology). Berkeley: University of California Press.
- Hanser, S. E., C. L. Aldridge, M. Leu, M. M. Rowland, S. E. Nielsen, and S. T. Knick. 2011b. "Greater Sage-Grouse: General Use and Roost Site Occurrence with Pellet Counts as a Measure of Relative Abundance." In Sagebrush Ecosystem Conservation and Management: Ecoregional Assessment Tools and Models for the Wyoming Basins, edited by S. E. Hanser, M. Leu, S. T. Knick, and C. L. Aldridge, 112–140. Lawrence: Allen Press.

- Hanser, S. E., M. Leu, C. L. Aldridge, S. E. Nielsen, and S. T. Knick. 2011a. "Occurrence of Small Mammals: Deer Mice and the Challenge of Trapping Across Large Spatial Extents." In Sagebrush Ecosystem Conservation and Management: Ecoregional Assessment Tools and Models for the Wyoming Basins, edited by S. E. Hanser, M. Leu, S. T. Knick, and C. L. Aldridge, 337–356. Lawrence: Allen Press.
- Holloran, M. J. 2005. "Greater Sage-grouse (*Centrocercus urophasianus*) Population Response to Natural Gas Field Development in Western Wyoming." Ph.D. dissertation, Department of Zoology and Physiology, University of Wyoming.
- Hossack, B. R., M. J. Adams, C. A. Pearl, K. W. Wilson, E. L. Bull, K. Lohr, D. Patla, et al. 2013. "Roles of Patch Characteristics, Drought Frequency, and Restoration in Long-Term Trends of a Widespread Amphibian." *Conservation Biology* 27, no. 6: 1410–1420.
- Howe, K. B., P. S. Coates, and D. J. Delehanty. 2014. "Selection of Anthropogenic Features and Vegetation Characteristics by Nesting Common Ravens in the Sagebrush Ecosystem." *Condor Ornithological Applications* 116: 35–49.
- Idaho Department of Fish and Game (IDFG). 2008. Mule Deer Management Plan 2008-2017. Boise.
- _____. 2010. Bighorn Sheep Management Plan 2010. Boise.
- _____. 2011. "Comprehensive Wildlife Conservation Strategy." *Idaho Conservation Data Center*. Last modified August 24, 2011. https://fishandgame.idaho.gov/public/wildlife/cwcs/.
- Idaho Power Company. 2015. Avian Protection Plan.
- Idaho Sage-Grouse Advisory Committee. 2006. *Conservation Plan for the Greater Sage-grouse in Idaho*. Boise. https://fishandgame.idaho.gov/public/wildlife/sageGrouse/conservPlan.pdf.
- Idaho Sage-Grouse Advisory Committee Technical Assistance Team. 2015. *Idaho Sage-grouse Local Working Groups Statewide Annual Report 2014*. https://fishandgame.idaho.gov/public/wildlife/sageGrouse/LWGannualReport14.pdf.
- Idaho Sage-Grouse Task Force. 2012. Federal Alternative of Governor C.L. "Butch" Otter for Greater Sage-grouse Management in Idaho. Boise. http://fishandgame.idaho.gov/public/wildlife/SGtaskForce/alternative.pdf.
- Janss, G. F. E. 2000. "Avian Mortality from Power Lines: A Morphologic Approach of a Species-Specific Mortality." *Biological Conservation* 95: 353–359.
- Johnson, B. K., J. W. Kern, M. J. Wisdom, S. L. Findholt, and J. G. Kie. 2000. "Resource Selection and Spatial Separation of Mule Deer and Elk During Spring." *Journal of Wildlife Management* 64: 685–697.
- Johnson, D. H., M. J. Holloran, J. W. Connelly, S. E. Hanser, C. L. Amundson, and S. T. Knick. 2011. "Influences of Environmental and Anthropogenic Features on Greater Sage-Grouse Populations, 1997–2007." In *Greater Sage-Grouse: Ecology and Conservation of a Landscape Species and its Habitats*, edited by S. T. Knick and J. W. Connelly, 407–450. 38 vols. (Studies in Avian Biology). Berkeley: University of California Press.

- Johnson, G. D., and M. S. Boyce. 1990. "Feeding Trials with Insects in the Diet of Sage-grouse Chicks." Journal of Wildlife Management 54: 8991.
- Kaartinen S., I. Kojola, and A. Colpaert. "Finnish Wolves Avoid Roads and Settlements." *Annales Zoologici Fennici* 42: 523–532.
- Kirby, J. S., A. J. Stattersfield, S. H. M. Butchart, M. I. Evans, R. F. A. Grimmett, V. R. Jones, J. O'Sullivan, et al. 2008. "Key Conservation Issues for Migratory Land-and Waterbird Species on the World's Major Flyways." *Bird Conservation International* 18, no. S1: S49–S73.
- Klein, K. J., R. G. Anthony, G. S. Olson, R. Morgan, and V. Marr. 2005. "Dispersal Patterns of Washington Ground Squirrels." *Northwestern Naturalist* 86: 102.
- Klemmedson, J. O., and J. G. Smith. 1964. "Cheatgrass (*Bromus tectorum L.*)." *The Botanical Review* 30, no. 2: 226–262.
- Knick, S. T. 1999. "Requiem for a Sagebrush Ecosystem?" Northwest Science 73: 53–57.
- Knick, S. T., and J. W. Connelly. 2011. "Greater Sage-Grouse and Sagebrush: An Introduction to the Landscape." In *Greater Sage-Grouse: Ecology and Conservation of a Landscape Species and its Habitats*, edited by S. T. Knick and J. W. Connelly, 1–9. 38 vols. (Studies in Avian Biology). Berkeley: University of California Press.
- Knick, S. T., D. S. Dobkin, J. T. Rotenberry, M. A. Schroeder, W. M. Vander Hagen, and C. Van Riper III. 2003. "Teetering on the Edge or Too Late? Conservation and Research Issues for the Avifauna of Sagebrush Habitats." Condor 105: 611–634.
- Knick, S. T., and S. E. Hanser. 2011. "Connecting Pattern and Process in Greater Sage-Grouse Populations and Sagebrush Landscapes." In *Greater Sage-grouse: Ecology and Conservation* of a Landscape Species and its Habitats, edited by S. T. Knick and J. W. Connelly, 383-405. Berkeley: University of California Press.
- Knick, S. T., S. E. Hanser, and K. L. Preston. 2013. "Modeling Ecological Minimum Requirements for Distribution of Greater Sage-Grouse Leks: Implications for Population Connectivity Across Their Western Range, U.S.A." *Ecology and Evolution* 3, no. 6: 1539–1551.
- Kremsater, L., and F. L. Bunnell. 1999. "Edge Effects: Theory, Evidence and Implications to Management of Western North American Forests." In *Forest Fragmentation: Wildlife and Management Implications*, edited by J. A. Rochelle, L. A. Lehmann, and J. Wisniewski, 117–153. Boston: Brill.
- Kuipers, J. L. 2004. "Grazing System and Linear Corridor Influences on Greater Sage-Grouse (Centrocercus urophasianus) Habitat Selection and Productivity." Master's thesis, University of Wyoming.
- LeBeau, C. W. 2012. Evaluation of Greater Sage-Grouse Reproductive Habitat and Response to Wind Energy Development in South-Central, Wyoming. Laramie: Department of Ecosystem Science and Management, University of Wyoming.

- Leonard, K. M., K. P. Reese, and J. W. Connelly. 2000. "Distribution, Movements and Habitat of 16 Sage-Grouse Centrocercus urophasianus on the Upper Snake River Plain of Idaho: 17 Changes from the 1950s to the 1990s." *Wildlife Biology* 6: 265–270.
- Lockyer, Z. B., P. S. Coates, M. L. Casazza, S. Espinosa, D. J. Delehanty. 2013. "Greater Sage-Grouse Nest Predators in the Virginia Mountains of Northwestern Nevada." *Journal of Fish and Wildlife Management* 4, no. 2: 242–254.
- Loss, S. R., T. Will, and P. P. Marra. 2015. "Direct Mortality of Birds from Anthropogenic Causes." Annual Review of Ecology, Evolution, and Systematics 46, no. 1: 99–120.
- Lyon, A. G., and S. H. Anderson. 2003. "Potential Gas Development Impacts on Sage Grouse Nest Initiation and Movement." *Wildlife Society Bulletin* 31, no. 2: 486–491.
- Makela, P., and D. Major. 2012. A Framework to Identify Greater Sage-Grouse Preliminary Priority Habitat and Preliminary General Habitat for Idaho. Boise: BLM, Idaho State Office. http://fishandgame.idaho.gov/public/wildlife/SGtaskForce/BLMpriorityAreasWhitePaper.pdf.
- Manier, D. J., Z. H. Bowen, M. L. Brooks, M. L. Casazza, P. S. Coates, P. A. Deibert, S. E. Hanser, et al. 2014. *Conservation Buffer Distance Estimates for Greater Sage-Grouse—A Review.* USGS Openfile Report No. 1239. Reston: USDI, USGS. http://pubs.usgs.gov/of/2014/1239/pdf/ofr2014-1239.pdf.
- Manier, D. J., D. J. A. Wood, Z. H. Bowen, R. M. Donovan, M. J. Holloran, L. M. Juliusson, K. S. Mayne, et al. 2013. *Summary of Science, Activities, Programs, and Policies that Influence the Rangewide Conservation of Greater Sage-Grouse (Centrocercus urophasianus)*. USGS Openfile Report No. 2013-1098. Reston: USDI, USGS.
- Manville, A. M., II. 2004. Prairie Grouse Leks and Wind Turbines: U.S. Fish and Wildlife Service Justification for a 5-Mile Buffer from Leks; Additional Grassland Songbird Recommendations. Arlington: Division of Migratory Bird Management, USFWS. http://www.fws.gov/southwest/es/oklahoma/documents/te_species/wind%20power/prairie%20grouse%20lek%205%20mile%20public.pdf.
- Mech, L. D. 1974. "Canis lupus." Mammalian Species 37: 1-6.
- Miller, R. F., R. J. Svejcar, and A. Rose. 2000. "Impacts of Western Juniper on Plant Community Composition and Structure." *Journal of Range Management* 53: 574–585.
- Miller, R. F., R. J. Taush, D. Macarthur, D. D. Johnson, and S. C. Sanderson. 2008. *Age Structure and Expansion of Pinon-Juniper Woodlands: A Regional Perspective in the Intermountain West.*USFS Research Paper Report No. RMRS-RP-69. USFS.
- Millspaugh, J. J. 1999. "Behavioral and Physiological Responses of Elk to Human Activities in the Southern Black Hills, South Dakota." Ph.D. dissertation, University of Washington.
- Morehouse, A. T., and M. S. Boyce. 2011. "From Venison to Beef: Seasonal Changes in Wolf Diet Composition in a Livestock Grazing Landscape." *Frontiers in Ecology and the Environment* 9: 440–445.

- Murcia, C. 1995. "Edge Effects in Fragmented Forests: Implications for Conservation." *Trends in Ecology and Evolution* 10, no. 2: 58–62.
- Natural Resources Conservation Service (NRCS). 2010. *Improving Sage-grouse Habitat through Revegetation and Rangeland Management*. USDA. http://www.plant-materials.nrcs.usda.gov/pubs/idpmsbr9326.pdf.
- NatureServe. 2010. "An Online Encyclopedia of Life." *NatureServe*. Accessed October 18, 2013. http://www.natureserve.org/explorer.
- Naugle, D. E., K. E. Doherty, B. L. Walker, H. E. Copeland, M. J. Holloran, and J. D. Tack. 2011.
 "Sage-grouse and Cumulative Impacts of Energy Development." In *Energy Development and Wildlife Conservation in Western North America*, edited by D. E. Naugle, 55–70. Washington, D.C.: Island Press.
- Nelle, P. J., K. P. Reese, and J. W. Connelly. 2000. "Long-term Effects of Fire on Sage-grouse Habitat." *Journal of Range Management* 53: 586–591.
- Noss, R., B. Csuti, and M. J. Groom. 2006. "Habitat Fragmentation." In *Principles of Conservation Biology*, 3rd ed., edited by M. J. Groom, G. K. Meffe, and R. C. Carroll, 213–251. Sunderland: Sinaur Associates, Inc.



- Oregon Biodiversity Information Center (ORBIC). 2010. *Rare, Threatened, and Endangered Species of Oregon.* Portland: Institute for Natural Resources, Portland State University. http://orbic.pdx.edu/documents/2010-rte-book.pdf.
- Oregon Public Health Division. 2014. "West Nile Virus." http://public.health.oregon.gov/DiseasesConditions/DiseasesAZ/WestNileVirus/Pages/survey. aspx.
- Owyhee County Sage-grouse Local Working Group. 2013. Sage-grouse Management Plan Owyhee County, Idaho. Marsing: Owyhee County Natural Resources Committee, Board of County Commissioners.
- Oyler-McCance, S. J., S. E. Taylor, and T. W. Quinn. 2005. "A Multilocus Population Genetic Survey of the Greater Sage-grouse Across Their Range." *Molecular Ecology* 14: 1293–1310.
- Paquet, P. C., and L. N. Carbyn. 2003. "Gray Wolf (*Canis lupus*) and Allies." In *Wild Mammals of North America: Biology, Management and Conservation*, 2nd ed., edited by G. A. Feldhamer, B. C. Thompson, and J. A. Chapman, 482–510. Baltimore: Johns Hopkins University Press.
- Parris, K. M., and A. Schneider. 2008. "Impacts of Traffic Noise and Traffic Volume on Birds of Roadside Habitats." *Ecology and Society* 14, no. 1: 29. http://www.ecologyandsociety.org/vol14/iss1/art29/.
- Patla, D. A., and D. Keinath. 2005. *Columbia Spotted Frog (Rana luteiventris formerly R. pretiosa): A Technical Conservation Assessment*. USFS, Rocky Mountain Region. http://www.fs.usda.gov/Internet/FSE_DOCUMENTS/stelprdb5182077.pdf.
- Pilliod, D. S., R. S. Arkle, J. M. Robertson, M. A. Murphy, and W. C. Funk. 2015. "Effects of Changing Climate on Aquatic Habitat and Connectivity for Remnant Populations of a Wide-Ranging Frog Species in an Arid Landscape." *Ecology and Evolution* 5, no. 18: 3979–3794.
- Pilliod, D. S., and R. D. Scherer. 2015. "Managing Habitat to Slow or Reverse Population Declines of the Columbia Spotted Frog in the Northern Great Basin." *Journal of Wildlife Management* 79, no. 4: 12.
- Pruett, C. L., M. A. Patten, and D. H. Wolfe. 2009. "Avoidance Behavior by Prairie Grouse: Implications for Development of Wind Energy." *Conservation Biology* 23, no. 5: 1253–1259.

- Pyke, D. A. 2011. "Restoring and Rehabilitating Sagebrush Habitats." In *Greater Sage-Grouse: Ecology* and Conservation of a Landscape Species and its Habitats, edited by S. T. Knick and J. W. Connelly, 531–548. 38 vols. (Studies in Avian Biology). Berkeley: University of California Press.
- Pyke, D. A., J. C. Chambers, M. Pellant, S. T. Knick, R. F. Miller, J. L. Beck, P. S. Doescher, et al. 2015. Restoration Handbook for Sagebrush Steppe Ecosystems with Emphasis on Greater Sage-Grouse Habitat—Part 1. Concepts for Understanding and Applying Restoration. USGS Numbered Series 1416. Reston: USGS.
- Remington, T. E., and C. E. Braun. 1991. "How Surface Coal Mining Affects Sage Grouse."

 Proceedings of the Issues and Technology in the Management of Impacted Western Wildlife 5: 128–132.
- Rickart, E. A., and Yensen, E. 1991. "Spermophilus washingtoni." *Mammalian Species* 371: 1–5.
- Rosenvald, R., and A. Lõhmus. 2008. "For What, When, and Where Is Green-Tree Retention Better than Clear-Cutting? A Review of the Biodiversity Aspects." *Forest Ecology and Management* 255, no. 1: 1–15.
- Sage-Grouse Conservation Partnership. 2015a. *The Oregon Sage-Grouse Action Plan.* Salem:
 Governor's Natural Resources Office.
 http://oe.oregonexplorer.info/ExternalContent/SageCon/SageCon_Action_Plan_Main_Body_FIN AL.pdf.
- ______. 2015b. "Appendix 6: State of Oregon Greater Sage-Grouse Habitat Mitigation Manual." In *The Oregon Sage-Grouse Action Plan*, edited by Sage-Grouse Conservation Partnership, Appendix 6-1. Salem: Governor's Natural Resources Office .

 http://oe.oregonexplorer.info/ExternalContent/SageCon/Appendix_06_Oregon_Sage-Grouse_Habitat_Mitigation_Manual.pdf.
- Saunders, D. A., R. J. Hobbs, and C. R. Margules. 1991. "Biological Consequences of Ecosystem Fragmentation: A Review." *Conservation Biology* 5: 18–32.
- Savereno, A. J., L. A. Savereno, R. Boettcher, and S. M. Haig. 1996. "Avian Behavior and Mortality at Power Lines in Coastal South Carolina." *Wildlife Society Bulletin* 24, no. 4: 636–648.
- Schroeder, M. A., C. L. Aldridge, A. D. Apa, J. R. Bohne, C. E. Braun, S. D. Bunnell, J. W. Connelly, et al. 2004. "Distribution of Sage-Grouse in North America." *Condor* 106: 363–376.
- Schroeder, M. A., J. R. Young, and C. E. Braun. 1999. "Greater Sage-Grouse (*Centrocercus urophasianus*)." In *The Birds of North America Online*, edited by A Poole. Ithaca: Cornell Lab of Ornithology. http://bna.birds.cornell.edu/bna/species/425/articles/introduction.
- Shepard, D. B., A. R. Kuhns, M. J. Dreslik, and C. A. Phillips. 2008. "Roads as Barriers to Animal Movement in Fragmented Landscapes." *Animal Conservation* 11: 288–296
- Shepard, J. F., III. 2006. "Landscape-scale Habitat Use by Greater Sage-Grouse (*Centrocerus urophasianus*) in Southern Idaho." Ph. D. dissertation. University of Idaho.

- Shirk, A. J., M. A. Schroeder, L. A. Robb, and S. A. Cushman. 2015. "Empirical Validation of Landscape Resistance Models: Insights from the Greater Sage-Grouse (*Centrocercus Urophasianus*)." *Landscape Ecology* 30, no. 10: 1837–1850.
- Sopuk, L. G., and D. J. Vernam. 1986. "Distribution and Movements of Moose (*Alces alces*) in Relation to the Trans-Alaska Oil Pipeline." *Arctic* 39: 138–144.
- Steenhof, K., M. N. Kochert, and J. A. Roppe. 1993. "Nesting by Raptors and Common Ravens on Electrical Transmission Line Towers." *Journal of Wildlife Management* 57: 271–281.
- Stiver, S. J., A. D. Apa, J. R. Bohne, S. D. Bunnell, P. A. Deibert, S. C. Gardner, M. A. Hilliard, et al. 2006. "Greater Sage-grouse Comprehensive Conservation Strategy." Unpublished report. Cheyenne: Western Association of Fish and Wildlife Agencies.
- Tait, C. 2007. Conservation Assessment of the Great Basin Population of the Columbia Spotted Frog. Ogden: USDA, USFS, Intermountain Region.
- Tigner, J. R., M. W. Call, and M. N. Kochert. 1996. "Effectiveness of Artificial Nesting Structures for Ferruginous Hawks in Wyoming." In *Raptors in Human Landscapes*, edited by D. W. Bird, D. E. Varland, and J. J. Negro, 137–146. New York: Academic Press.
- U.S. Department of the Navy (Navy). 2012. Naval Weapons Systems Training Facility Boardman Integrated Natural Resources Management Plan. Whidbey Island.
 _____. 2015. Military Readiness Activities at Naval Weapons Systems Training Facility Boardman Final Environmental Impact Statement. Silverdale.
 http://nwstfboardmaneis.com/DocumentsandReferences/EISDocuments/FinalEnvironmentalImp actStatement.aspx.
- U.S. Fish and Wildlife Service (USFWS). 2006. Transmittal of Guidance: Estimating the Effects of Auditory and Visual Disturbance to Northern Spotted Owls and Marbled Murrelets in Northwestern California. Arcata.
 2008a. U.S. Fish and Wildlife Service Species Assessment and Listing Priority Assignment.
- _____. 2008a. U.S. Fish and Wildlife Service Species Assessment and Listing Priority Assignment Form: Spermophilus washingtoni (Washington ground squirrel).

 http://www.fs.fed.us/r6/sfpnw/issssp/documents/planning-docs/cp-fws-candidate-ma-spermophilus-washingtoni-2008-03.pdf.
- USFWS. 2008b. *Birds of Conservation Concern 2008*. Arlington: Division of Migratory Bird Management.

http://www.fws.gov/migratorybirds/pdf/grants/BirdsofConservationConcern2008.pdf.

- _____. 2010a. "12-Month Findings for Petitions to List the Greater Sage-Grouse (*Centrocercus urophasianus*) as Threatened or Endangered: Notice of 12-month Petition Findings." *Federal Register* 75: 13910.
- _____. 2010b. U.S. Fish and Wildlife Service Species Assessment and Listing Priority Assignment Form: Urocitellus washingtoni (formerly Spermophilus washingtoni) (Washington ground squirrel). http://www.fs.fed.us/r6/sfpnw/issssp/documents/planning-docs/cp-fws-candidate-maspermophilus-washingtoni-2010-05.pdf.

USFWS. 2011. Multi-Species Candidate Conservation Agreement with Assurances (MSCCAA) with Threemile Canyon Farms, Portland General Electric, The Nature Conservancy, and the Oregon Department of Fish and Wildlife. ___. 2013. Greater Sage-grouse (Centrocercus urophasioanus) Conservation Objectives: Final Report. Denver. . 2015. "Laws/Legislation: A Guide to the Laws and Treaties of the United States for Protecting Migratory Birds." Last modified September 16, 2015. http://www.fws.gov/birds/policies-andregulations/laws-legislations.php. . 2016. List of Threatened and Endangered Species That May Occur In Your Proposed Project Location, and/or May Be Affected By Your Proposed Project. Consultation Tracking Number: 01EOFW00-2016-E-0709. Salem: Information, Planning, and Conservation System Version, Oregon Fish and Wildlife Office. USFWS and BLM. 2015. Assessing Indirect Effects of Transmission Lines on Greater Sage-Grouse for the Gateway West Interstate Transmission Line Project. Cheyenne. U.S. Forest Service (USFS). 1991. Manual Amendment 2600-91-5. __. 2013. B2H USFS PETS Wildlife- Utility Corridor and Timber Canyon Alternative. La Grande: Pacific Northwest Region, Wallowa-Whitman National Forest, La Grande District. USFS and USFWS. 2008. Memorandum of Understanding between the U.S. Department of Agriculture Forest Service and the U.S. Fish and Wildlife Service to Promote the Conservation of Migratory Birds. FS 08-MU-1113-2400-264. http://www.fs.fed.us/biology/resources/pubs/mou_moa/fs_mbta_mou_image_signed_2008.pdf. U.S. Geological Survey (USGS). 2016. "Geosciences and Environmental Change Science Center Outgoing Datasets." Last modified May 12, 2016. http://rmgsc.cr.usgs.gov/outgoing/GeoMAC/current_year_fire_data/. Walker, B. L., D. E. Naugle, and K. E. Doherty. 2007. "Greater Sage-grouse Population Response to Energy Development and Habitat Loss." Journal of Wildlife Management 71, no. 8: 2644–2654. Washington Wildlife Habitat Connectivity Working Group. 2010. Washington Connected Landscapes Project: Statewide Analysis. Olympia: Washington Department of Fish and Wildlife and Washington Department of Transportation. . 2012. Washington Connected Landscapes Project: Analysis of the Columbia Plateau Ecoregion. Appendix A.6 – Habitat Connectivity for Washington ground squirrel. Olympia: Washington Department of Fish and Wildlife and Washington Department of Transportation. Whittington, K. E. 2005. "Interpose Your Friendly Hand': Political Supports for the Exercise of Judicial Review by the United States Supreme Court." American Political Science Review 99, no. 4: 583-596.

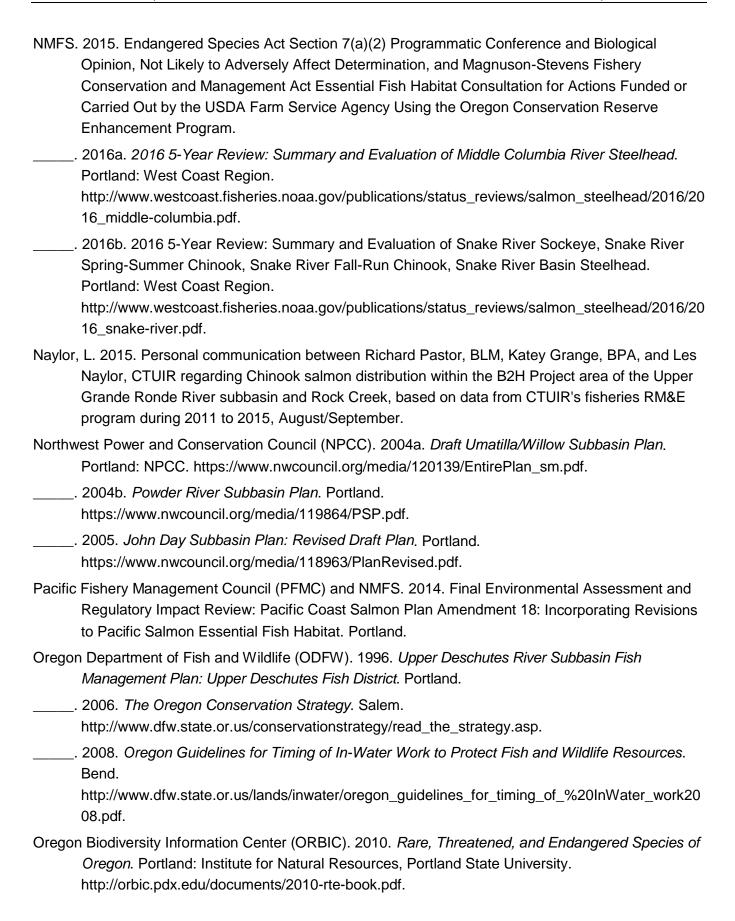
- Willyard, C. J., S. M. Tikalsky, and P. A. Mullins. 2004. *Ecological Effects of Fragmentation Related to Transmission Line Rights-of-Way: A Review of the State of the Science*. Prepared for Wisconsin Focus on Energy Development Research Program, ECW Project Code 4900-02-02. Madison: Resource Strategies, Inc.
- Wilson, D. E., and D. M. Reeder, eds. 2005. *Mammal Species of the World. A Taxonomic and Geographic Reference (*3rd edition). Baltimore: Johns Hopkins University Press.
- Wisdom, M. J. 1998. "Assessing Life-stage Importance and Resource Selection for Conservation of Selected Vertebrates." Ph.D. dissertation, University of Idaho.
- Wisdom, M. J., C. W. Meinke, S. T. Knick, and M. A. Schroeder. 2011. "Factors Associated with Extirpation of Sage-Grouse." In *Greater Sage-Grouse: Ecology and Conservation of a Landscape Species and its Habitats*, edited by S. T. Knick and J. W. Connelly, 451–472. 38 vols. (Studies in Avian Biology). Berkeley: University of California Press.
- Young, J. A., and F. L. Allen. 1997. "Cheatgrass and Range Science: 1930–1950." *Journal of Range Management* 50: 530–535.
- Young, J. R., C. E. Braun, S. J. Oyler-McCance, J. W. Hupp, and T. W. Quinn. 2000. "A New Species of Sage-grouse (*Phasianidae Centrocercus*) from Southwestern Colorado." *Wilson Bulletin* 112: 445–453.

3.2.5 FISH

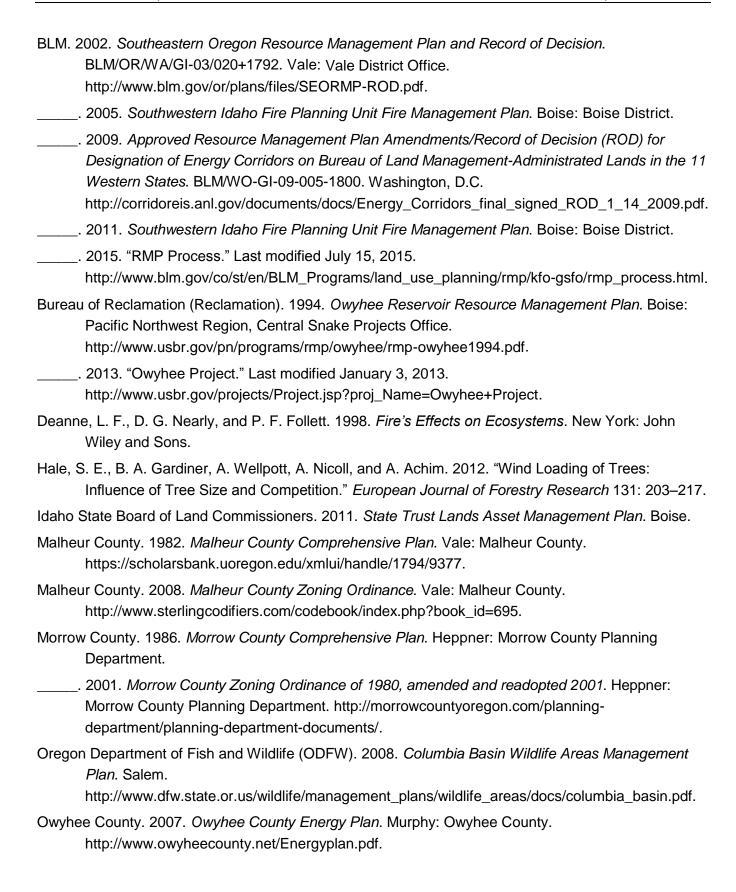
- Behnke, R. J. 1992. *Native Trout of Western North America*. American Fisheries Society Monographs 6. Bethesda: American Fisheries Society.
- Bjornn, T. C., and D. W. Reiser. 1991. "Habitat Requirements of Salmonids in Streams." *American Fisheries Society Special Publication* 19: 83–138.
- Buchanan, D. M., M. Hanson, and R. Hooton. 1997. Status of Oregon's Bull Trout. Portland: ODFW.
- Bureau of Land Management (BLM). 1995. *BLM Interim Bull Trout Habitat Conservation Strategy*. Washington, D.C.
- BLM and U.S. Forest Service (USFS). 2013. *Biological Assessment for Programmatic Actions by the Bureau of Land Management and the Forest Service within the Blue Mountains Region of Oregon and Washington*. Washington, D.C.
- Bureau of Reclamation (Reclamation). 2013. *Pacific Lamprey 2012 Annual Report and 2013 Plan.*Boise: Columbia/Snake River Salmon Recovery Office, Pacific Northwest Region.
- Contor, C. R., E. Hoverson, P. Kissner, and J. Volkman. 1997. *Umatilla Basin Natural Production Monitoring and Evaluation: Annual Progress Report 1995–1996*. Portland: BPA.
- Currens, K. P. 1987. "Genetic Differentiation of Resident and Anadromous Rainbow Trout (*Salmo gairdneri*) in the Deschutes River Basin, Oregon." M.S. thesis. Oregon State University.
- _____. 1997. "Evolution and Risk in Conservation of Pacific Salmon." Ph.D. dissertation. Oregon State University.

- Danehy, R. J., C. G. Colson, K. Parrett, and S. D. Duke. 2005. "Patterns and Sources of Thermal Heterogeneity in Small Mountain Streams within a Forested Setting." *Forest Ecology and Management* 208, no. 1–3: 287–302.
- Dauwalter, D. C., K. A. Fesenmyer, and R. Bjork. 2015. "Using Aerial Imagery to Characterize Redband Trout Habitat in a Remote Desert Landscape." *Transactions of the American Fisheries Society* 144, no. 6: 1322–1339.
- Idaho Department of Fish and Game (IDFG). 2005. *Idaho Comprehensive Wildlife Conservation Strategy*. Boise: Idaho Conservation Data Center. https://fishandgame.idaho.gov/public/wildlife/cwcs/.
- Kostow, K., ed. 1995. Biennial Report on the Status of Wild Fish in Oregon. Portland: ODFW.
- May, B. E., B. J. Writer, and S. Albeke. 2012. *Redband Trout Status Update Summary*. Bozeman: Wild Trout Enterprises.
- National Marine Fisheries Service (NMFS). 1996. Making Endangered Species Act Determinations of Effect for Individual or Grouped Actions at the Watershed Scale. Portland: Environmental and Technical Services Division, Habitat Conservation Branch. . 2011. Endangered Species Act Programmatic Biological Opinion and Magnuson-Stevens Fishery Conservation and Management Act Essential Fish Habitat Conservation Recommendations for the Programmatic Activities of USDA Forest Service, U.S. Department of the Interior Bureau of Land Management, and Coquille Indian Tribe in Western Oregon. . 2012. Endangered Species Act Biological Opinion and Magnuson-Stevens Fishery Conservation and Management Act Essential Fish Habitat Response for the Birch Creek RM 0.2 Fish Passage Project, Umatilla County, Oregon. 2013a. Endangered Species Act Section 7(a)(2) Formal Consultation for the Sawtooth National Forest's Programmatic Road Maintenance Activities: Upper Salmon River Subbasin HUC 17060201: Custer and Blaine Counties, Idaho. . 2013b. Reinitiation of the Endangered Species Act Section 7 Formal Programmatic Conference and Biological Opinion and Magnuson-Stevens Fishery Conservation and Management Act Essential Fish Habitat Consultation for Aquatic Restoration Activities in the States of Oregon and Washington (ARBO II). NMFS Consultation No. NWR-2013-9664. Seattle. 2014. Reinitiation of the Endangered Species Act Section 7 Formal Programmatic Conference and Biological Opinion and Magnuson-Stevens Fishery Conservation and Management Act Essential Fish Habitat Consultation for Revisions to Standard Local Operating Procedures for Endangered Species to Administer Maintenance or Improvement of Stormwater, Transportation

or Utility Actions Authorized or Carried Out by the U.S. Army Corps of Engineers in Oregon.



StreamNet. 2016. "StreamNet: Fish Data for the Northwest." Accessed March 2016. http://www.streamnet.org/. U.S. Forest Service (USFS). 1991. Manual Amendment 2600-91-5. -.. 1995. Decision Notice and Finding of No Significant Impact for the Inland Native Fish Strategy: Interim Strategies for Managing Fish-Producing Watersheds in Eastern Oregon and Washington, Idaho, Western Montana and Portions of Nevada. Coeur d'Alene: Inland Native Fish Strategy. http://www.fs.usda.gov/Internet/FSE_DOCUMENTS/fsbdev3_033158.pdf. 2009. Operational Guidelines for Aquatic Invasive Species Prevention and Equipment Cleaning USFS and BLM. 1995. Decision Notice/Decision Record Finding of No Significance Impact Environmental Assessment for the Interim Strategies for Managing Anadromous Fish-Producing Watersheds in Eastern Oregon and Washington, Idaho, and Portions of California (PACFISH). Washington, D.C. http://www.fs.usda.gov/Internet/FSE_DOCUMENTS/fsbdev3_033465.pdf. U.S. Fish and Wildlife Service (USFWS). 2010. Best Management Practices to Minimize Adverse Effects to Pacific Lamprey (Entosphenus tridentatus). http://www.fws.gov/pacific/Fisheries/sphabcon/Lamprey/index.html. ____. 2012. Conservation Agreement for Pacific Lamprey (Entosphenus Tridentatus) in the States of Alaska, Washington, Oregon, Idaho, and California. . 2015. Mid-Columbia Recovery Unit Implementation Plan for Bull Trout (Salvelinous confluentus). Portland: Oregon Fish and Wildlife Office. Western Native Fishes Committee (WNFC). 2011. "Pacific Lamprey (Lampetra tridentata) Distribution and Status by HUC8." https://databasin.org/datasets/6858961a72fa48959e8c769a7cfe1c9d. 3.2.6 LAND USE Baker County. 1984. Baker County Zoning and Subdivision Ordinance #83-3. Baker City: Baker County. http://www.bakercounty.org/planning/table_of_contents.html. . 2014. Exclusive Farm Use Zone (EFU), Chapter 410-2. http://www.bakercounty.org/planning/adoptedzoning/chapter_410_exclusive_farm_use_zone.pd f. Bureau of Land Management (BLM). 1988. Manual 1613: Areas of Critical Environmental Concern. http://www.blm.gov/style/medialib/blm/wo/Information Resources Management/policy/blm man ual.Par.2317.File.dat/1613.pdf. BLM. 1989. Baker Resource Management Plan: Record of Decision, Rangeland Program Summary. Baker City: Vale District Office, Baker Resource Area. http://www.blm.gov/or/plans/files/Baker RMP.pdf. __. 1999. Owyhee Resource Management Plan. Boise: Lower Snake River District, Boise Field Office. https://eplanning.blm.gov/epl-frontoffice/projects/lup/35607/41983/44484/Owyhee RMP ROD 1999.pdf.





3.2.7 AGRICULTURE

- Amusing Planet. 2013. "Boardman Tree Farm in Oregon, USA." Last modified September 10, 2013. http://www.amusingplanet.com/2013/09/boardman-tree-farm-of-greenwood.html.
- Bancroft, J. B, A. Morrison, and G. Lachapelle. 2012. "Validation of GNSS under 500,000 V Direct Current (DC) Transmission Lines." *Computers and Electronics in Agriculture* 83: 58–67.
- Bureau of Land Management (BLM). 2016. "Fact Sheet on the BLM's Management of Livestock Grazing." *BLM*. Last modified February 3, 2016. http://www.blm.gov/wo/st/en/prog/grazing.html.

- Buto, S. G, B. L Gold, and K. A Jones. 2014. *Development of a Regionally Consistent Geospatial Dataset of Agricultural Lands in th Upper Colorado River Basin, 2007–10.* Scientific Investigations Report No. 2014-5039. Reston: USDI, USGS.
- Department of Land Conservation and Development. 2008. *Oregon Administrative Rules Division 33:***Agricultural Land. Department of Land Conservation and Development.

 http://arcweb.sos.state.or.us/pages/rules/oars_600/oar_660/660_033.html.
- Economic Research Service. 2013. "Western Irrigated Agriculture." *USDA Economic Research Service*. Last modifieid June 7, 2013. http://www.ers.usda.gov/data-products/western-irrigated-agriculture/summary-of-results.aspx.
- Environmental Protection Agency (EPA). 2010. NPDES Permit Writer's Manual for Concentrated Animal Feeding Operations. Washington, D.C.: Water Permits Division.

 ______. 2015. "Summary of the Clean Water Act." Last modified October 8, 2015. https://www.epa.gov/laws-regulations/summary-clean-water-act.
- Farm Service Agency. 2014. "Conservation Reserve Program Statistics." Last modified December 2014.
 - http://www.fsa.usda.gov/programs-and-services/conservation-programs/reports-and-statistics/conservation-reserve-program-statistics/index.
- _____. 2015a. "USDA Announces Conservation Incentives for Working Grass, Range and Pasture Lands." Farm Service Agency new release July 15.
- _____. 2015b. FSA Handbook: Agricultural Resource Conservation Program. Washington, D.C.: Farm Service Agency.
- Food and Agricultural Organization of the United Nations. n.d. "Surface Irrigation Systems." Food and Agricultural Organization Document Repository. Accessed April 21, 2016. http://www.fao.org/docrep/t0231e/t0231e04.htm.
- Harbarger, M. 2016. "Scenic Boardman Tree Farm will be cut, replaced with cows and potatoes."

 Oregon Live, the Oregonian. Last modified January 25, 2016.

 http://www.oregonlive.com/business/index.ssf/2016/01/boardman_tree_farm_will_be_cut.html.
- Harrison, K., W. M. Porter, and C. Perry. 2015. "Factors to Consider in Selecting a Farm Irrigation System." *UGA Extension*. Last modified December 23, 2015. http://extension.uga.edu/publications/detail.cfm?number=B882.
- Hill, R. W. 2000. Wheelmove Sprinkler Irrigation Operation and Management. Logan: Utah State University Cooperative Extension.

 https://extension.usu.edu/files/publications/publication/engr_bie_wm_08.pdf.
- Idaho Power Company. 2011. Revised Plan of Development: Boardman to Hemingway Transmission Line Project (November). Boise.

- Idaho Power Company. 2015. Working with Landowners. Boise.
 http://www.boardmantohemingway.com/documents/handouts/2015_Jan_Landowners.pdf.
 n.d.a. Working With Your Agricultural Operation. Boise.
 https://www.idahopower.com/pdfs/AboutUs/PlanningForFuture/ProjectNews/AgriOps.pdf.
 n.d.b. "B2H Transmission Line Project Agricultural Operations Near Transmission Lines."
 Accessed April 16, 2016. http://www.boardmantohemingway.com/idaho_power_videos.aspx.
- Lake Company. 2016. "Wheel Moves." Last modified 2016. http://www.lakecompany.com/Info-and-Specs/Wheel-Moves/.
- Land Conservation and Development Department. 2015. "Oregon Administrative Rules Chapter 660, Division 033, Rule 0120, Uses Authorized on Agricultural Lands." Last modified March 15, 2015. http://arcweb.sos.state.or.us/pages/rules/oars_600/oar_660/_tables_660/660-033-0120_4-9-15.pdf.
- National Association of State Departments of Agriculture Research Foundation. 1999. *Environmental Laws Affecting Oregon Agriculture*. Project Report, Washington, D.C.: National Center for Agricultural Law Research and Information.
- National Resource Conservation Service (NRCS). 2012. "Farmland Protection Policy Act Manual, as amended." Accessed 2012. http://www.nrcs.usda.gov/wps/portal/nrcs/detail/?cid=nrcs143_008275.
- _____. 2013. "Farmland Protection Policy Act." Accessed September 2013. http://www.nrcs.usda.gov/wps/portal/nrcs/detail/?cid=nrcs143_008275.
- Oregon Secretary of State. 1991. *Division 507: Umatilla Basin Program.* Water Resources Department, State Archives. Salem. Accessed April 28, 2016. http://arcweb.sos.state.or.us/pages/rules/oars_600/oar_690/690_507.html.
- Oregon Water Resources Department. 2006. "Critical Groundwater Allocations." Accessed April 28, 2016. https://www.oregon.gov/owrd/pages/gw/gw_critical_allocations.aspx.
- _____. 2013. Water Rights in Oregon: An Introduction to Oregon's Water Laws. Salem. Accessed April 28, 2016. https://www.oregon.gov/owrd/PUBS/docs/aquabook2013.pdf.
- State of Idaho Legislature. 2003. *Title 67 State Government and State Affairs and Chapter 65 Local Land Use Planning.* Boise. Accessed April 28, 2016. https://www.legislature.idaho.gov/idstat/Title67/T67CH65SECT67-6529.htm.
- Stubbs, M. 2014. Conservation Reserve Program (CRP): Status and Issues. Congressional Research Service.
- Tam, S., and A. Petersen. 2014. *B.C. Sprinkler Irrigation Manual.* Duncan: British Columbia Ministry of Agriculture.
- U.S. Department of Agriculture (USDA). 1983. Departmental Regulation No. 9500- 003: Land Use Policy. Washington, D.C.: Soil Conservation Service. http://www.fsa.usda.gov/Internet/FSA_File/dr9500-003.pdf.

- USDA. 2014a. 2014 Farm Bill Highlights. Washington, D.C.
 ______. 2014b. "Conservation Reserve Program In the News." Accessed August 26, 2016. http://www.fsa.usda.gov/FSA/webapp?area=home&subject=lown&topic=crp.
- USDA and EPA. 1999. *Unified National Strategy for Animal Feeding Operations March 9, 1999.*Washington, D.C.
- U.S. Department of Engergy (DOE) and State of Montana Department of Environmental Quality (DEQ). 2008. Final Environmental Impact Statement for the Montana Alberta Tie Ltd. (MATL) 230-kV Transmission Line, Volume 1. DOE/EIS-0399. Washington, D.C. http://energy.gov/sites/prod/files/EIS-0399-FEIS-01a-2008.pdf.
- Ward, P. C. 2010. *Review of Conditions in Critical Groundwater Areas*. Salem: Water Resources Department.
- Witt, S., and C. Nemnich. 2011. *The Role of the State in Idaho Land Use Planning.* Boise: Public Policy Center, Boise State University. https://sps.boisestate.edu/pprc/files/2010/05/StatePlanningPaper.pdf.
- Zimmatic. 2011. *Irrigation Systems Product Guide*. Omaha: Zimmatic by Lindsay. http://www.pivotgearboxes.com/Zimmatic-Product-Guide.pdf.

3.2.8 RECREATION

- BLM. n.d. *Oregon Trail Interpretive Center*. Baker City: Baker Field Office. http://www.blm.gov/or/oregontrail/index.php.
- Bureau of Reclamation (Reclamation). 1994. Owyhee Reservoir Resource Management Plan. Boise: Pacific Northwest Region, Central Snake Projects Office. http://www.usbr.gov/pn/programs/rmp/owyhee/rmp-owyhee1994.pdf.

- City of LaGrande. 2016. "Morgan Lake." *LaGrande, Oregon*. Accessed August 26, 2016. http://www.cityoflagrande.org/muraProjects/muraLAG/lagcity/index.cfm/city-facilities/morgan-lake/.
- Clark, R. N., and G. H. Stankey. 1979. *The Recreation Opportunity Spectrum: A Framework for Planning, Management, and Research*. General Technical Report No. PNW-98. Seattle: USFS, Pacific Northwest Forest and Range Experiment Station. http://www.fs.fed.us/cdt/carrying_capacity/gtr098.pdf.
- National Park Service (NPS). 2013. Effective Wayshowing for Enhanced Visitor Experience, Lewis and Clark National Historic Trail and Auto Tour Route. Des Moines: David L. Dahlquist Associates, LLC. https://www.nps.gov/lecl/learn/management/upload/LCNHT_Wayshowing_Report_V01_2013-
- U.S. Forest Service (USFS). 1990. Land and Resource Management Plan: Wallowa-Whitman National Forest. Baker City: Pacific Northwest Region, Wallowa-Whitman National Forest. Accessed August 26, 2016

http://www.fs.usda.gov/Internet/FSE_DOCUMENTS/stelprdb5260139.pdf.

3.2.9 TRANSPORTATION

05-06-2.pdf.

- Bureau of Land Management (BLM). 2011. *Manual 9113: Roads Manual*. Washington, D.C. http://www.blm.gov/style/medialib/blm/wo/Information_Resources_Management/policy/blm_manual.Par.52428.File.dat/9113.pdf.
- Federal Highway Administration (FHWA). 2009. Manual on Uniform Traffic Control Devices.

U.S. Forest Service (USFS). 1994. Handbook 7709.57: Road Construction Handbook.

- FHWA. 2016. Division 55: Pole Lines, Buried Cables, Pipe Lines, Signs, Miscellaneous Facilities and Miscellaneous Operation. Oregon Department of Transportation, Highway Division. http://arcweb.sos.state.or.us/pages/rules/oars_700/oar_734/734_055.html.
- http://www.fs.fed.us/cgi-bin/Directives/get_dirs/fsh?7709.57.

 ______. 2009. Handbook 7709.59: Road System Operations and Maintenance Handbook, Chapter 60. http://www.fs.usda.gov/Internet/FSE_DOCUMENTS/stelprdb5435026.pdf.

 . 2011. Handbook 7709.56: Road Preconstruction Handbook.
- http://www.fs.fed.us/im/directives/dughtml/fieldfsh7000.html.
- _____. 2014. Handbook 7709.56b: Transportation Structures Handbook.
- USFS. 2015. Travel Analysis Report: Wallowa-Whitman National Forest, Baker City. http://www.fs.usda.gov/Internet/FSE_DOCUMENTS/fseprd486098.pdf.

3.2.10 LANDS WITH WILDERNESS CHARACTERISTICS

Bureau of Land Management (BLM). 1980a. Wilderness Review Intensive Inventory: Final Decisions on 30 Selected Units in Southeast Oregon and Proposed Decisions on Other Intensively Inventoried Units in Oregon and Washington. Portland.



Oregon Natural Desert Association (ONDA). 2004a. "Cover letter to BLM Vale District, re: ONDA's Wilderness Inventory Recommendations." USDI, BLM, Vale District. February 6, 2004.
2004b. "Letter to Vale District, re: ONDA's Wilderness Inventory Recommendations." USDI, BLM, Vale District. February 6, 2004.
2004c. "Letter to Vale District, re: ONDA's Wilderness Inventory Recommendations." USDI, BLM, Vale District. February 6, 2004.
2007a. "Cover letter to Burns District, Three Rivers Resource Area, re: ONDA's Wilderness Inventory Recommendations." USDI, BLM, Three Rivers Resource Area. September 19, 2007.
2007b. "Letter to Burns District, Three Rivers Resource Area, re: ONDA's Wilderness Inventory Recommendations." USDI, BLM, Three Rivers Resource Area. September 19, 2007.
2007c. "Letter to Burns District, Three Rivers Resource Area, re: ONDA's Wilderness Inventory Recommendations." USDI, BLM, Three Rivers Resource Area. September 19, 2007.
ONDA v. BLM. 2010. 9th Circuit. Docket No. 05-35931. Filed August 31, 2010.
Secretary of the Interior. 2013. Secretarial Order Number 3330: Improving Mitigation Policies and Practices of the Department of Interior. Washington, D.C.
3.2.11 POTENTIAL CONGRESSIONAL DESIGNATIONS Bureau of Land Management (BLM). 1998. Eligibility Assessment for River Segments Identified for Possible Inclusion as Components of the National Wild and Scenic Rivers System: Owyhee River. Malheur Resource Area.
2002. Southeastern Oregon Resource Management Plan and Record of Decision. BLM/OR/WA/GI-03/020+1792. Vale: Vale District Office. http://www.blm.gov/or/plans/files/SEORMP-ROD.pdf.
2012a Manual 6400: Wild and Scenic Rivers – Policy and Program Direction for Identification, Evaluation, Planning, and Management. Washington, D.C. http://www.blm.gov/style/medialib/blm/wo/Information_Resources_Management/policy/blm_maual.Par.76771.File.dat/6400.pdf.
2012b Manual 6100: National Landscape Conservation System Management Manual. Washington, D.C.
http://www.blm.gov/style/medialib/blm/wo/Information_Resources_Management/policy/blm_maual.Par.64370.File.dat/6100.pdf.
BLM. 2014. <i>Draft Manual 1794: Regional Mitigation Manual Section</i> . Washington, D.C. http://www.blm.gov/style/medialib/blm/wo/Information_Resources_Management/policy/im_attachments/2013.Par.57631.File.dat/IM2013-142_att1.pdf.

3.2.12 VISUAL RESOURCES



- Bureau of Reclamation (Reclamation). 1994. *Owyhee Reservoir Resource Management Plan.* Boise: Pacific Northwest Region, Central Snake Projects Office. http://www.usbr.gov/pn/programs/rmp/owyhee/rmp-owyhee1994.pdf.
- Environmental Protection Agency (EPA). 2013. "Level III Ecoregions of the Continental United States." National Health and Environmental Effects Research Laboratory. Last modified April 2013. ftp://newftp.epa.gov/EPADataCommons/ORD/Ecoregions/us/Eco_Level_III_US.pdf.
- Federal Highway Administration (FHWA). 1995. "Notice of FHWA Interim Policy." *Federal Register* 60, no. 96: 26759–26762. http://www.fhwa.dot.gov/hep/scenic_byways/fedreg.pdf.
- Logan Simpson Design. 2013a. *Malheur Field Office Visual Resource Inventory*. Prepared for USDI, BLM, Vale District Office, Malheur Field Office. Vale.
- _____. 2013b. Owyhee Field Office Visual Resource Inventory. Prepared for USDI, BLM, Boise District, Owyhee Field Office. Marsing.
- Oregon Department of Fish and Wildlife (ODFW). 2006. *Elkhorn Wildlife Area Management Plan*. Salem. http://www.dfw.state.or.us/wildlife/management_plans/wildlife_areas/docs/elkhorn.pdf.
- ODFW. 2008a. Columbia Basin Wildlife Areas Management Plan. Salem. http://www.dfw.state.or.us/wildlife/management_plans/wildlife_areas/docs/columbia_basin.pdf. _____. 2008b. Final Draft: Ladd Marsh Wildlife Area Management Plan. Salem. http://www.dfw.state.or.us/agency/commission/minutes/08/04_april/Exhibit%20G_5_%20Ladd%20Marsh%20Wildlife%20Area%20Management%20Paln.pdf.
- Oregon Parks and Recreation Department (OPRD). 2014. State Scenic Waterway Report: Grande Ronde River. Salem.

 https://www.oregon.gov/oprd/Trail_Programs_Services/Documents/GrandeRonde.pdf.

 ______. n.d. "Mission Statement and Organization." Accessed March 15, 2012.

 http://www.oregon.gov/OPRD/about_us.aspx.
- Oregon Scenic Byways Program 1995. *Oregon Scenic Byways Users Guide*. Oregon Department of Transportation. Salem.
- Tetra Tech. 2012. Resources Report 1 Visual Resources, Boardman to Hemingway Transmission Line Project. Prepared for Idaho Power Company. Boise.
- U.S. Department of the Navy (Navy). 2012. Environmental Assessment, Integrated Natural Resources
 Management Plan for Naval Weapons Systems Training Facility Boardman, Boardman, Oregon.
 Whidbey Island: Navy, Naval Facilities Engineering Command Northwest and Naval Air Station
 Whidbey Island.
- Navy. 2015. Military Readiness Activities at Naval Weapons Systems Training Facility Boardman: Final Environmental Impact Statement. Silverdale.

 http://nwstfboardmaneis.com/DocumentsandReferences/EISDocuments/FinalEnvironmentalImpactStatement.aspx.

U.S. F	forest Service (USFS). 1974. <i>National Forest Landscape Management, Volume 2: Chapter 1, The Visual Management System</i> . Agriculture Handbook Number 462. Washington, D.C.
	. 1990a. Land and Resource Management Plan: Wallowa-Whitman National Forest. Baker City: Pacific Northwest Region, Wallowa-Whitman National Forest. http://www.fs.usda.gov/Internet/FSE_DOCUMENTS/stelprdb5260139.pdf.
	. 1990b. Land and Resource Management Plan: Umatilla National Forest. Pendleton: Pacific Northwest Region, Umatilla National Forest. http://www.fs.usda.gov/main/umatilla/landmanagement/planning#forest plan.
	. 1995. Landscape Aesthetics: A Handbook for Scenery Management. Agriculture Handbook Number 701. Washington, D.C. http://www.fs.fed.us/cdt/carrying_capacity/landscape_aesthetics_handbook_701_no_append.pdf.

3.2.13 CULTURAL RESOURCES

- Adovasio, J. M., and J. Page. 2003. *The First Americans: In Pursuit of Archaeology's Greatest Mystery*. New York: Modern Library.
- Advisory Council on Historic Preservation (ACHP). 2012. Consultation with Indian Tribes in the Section 106 Review Process: A Handbook, Washington, D.C.
- Aikens, C. M. 1993. Archaeology of Oregon. Portland: USDI.
- Aikens, C. M., D. L. Cole, and R. Stuckenrath. 1977. "Excavations at Dirty Shame Rockshelter, Southeastern Oregon." *Tebiwa* 4: 1–29.
- Aikens, C. M., T. J. Connolly, and D. L. Jenkins. 2011. *Oregon Archaeology*. Corvallis: Oregon State University Press.
- Aikens, C. M., and D. L. Jenkins, eds. 1994. *Archaeological Researches in the Northern Great Basin:*Fort Rock Archaeology since Cressman. University of Oregon Anthropological Papers No. 50.

 Eugene: Department of Anthropology and State Museum of Anthropology.
- Aikens, M. C., and Y. T. Witherspoon. 1986. Great Basin Numic Prehistory: Linguistics, Archaeology, and Environment. In *Anthropology of the Desert West: Essays in Honor of Jesse D. Jennings*, edited by C. J. Condie and D. D. Fowler, 9–26. University of Utah Anthropological Papers Number 110. Salt Lake City: University of Utah Press.
- Allen, C. 2005. "Snake River Massacre Account by One of the Survivors." *Oregon History Project*. Last modified 2005. http://oregonhistoryproject.org/articles/historical-records/snake-river-massacre-account-by-one-of-the-survivors/#.VseC-7IrKUk.
- Ames, K. M., D. E. Dumond, J. R. Galm, and R. Minor. 1998. "Prehistory of the Southern Plateau." In *Plateau*, edited by D. E. Walker, Jr., 103–119. Handbook of North American Indians, Vol. 12, W. C. Sturtevant, general editor. Washington, D.C.: Smithsonian Institution.
- Anderson, S. R., and A. Herron. 2015. Boardman to Hemingway Transmission Line Project: Literature Review and Inventory Report of a 15 Percent Random Sample Survey: Owyhee County, Idaho. Golden: Tetra Tech, Inc.

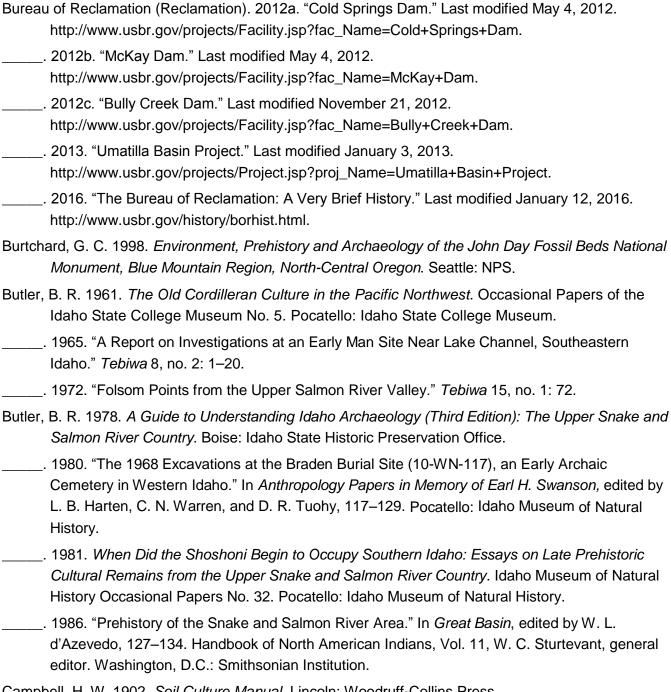
- Anderson, S. R., E. King, T. Cody, and N. Coppola. 2015. Boardman to Hemingway Transmission Line Project: Literature Review and Inventory Report of a 15 Percent Random Sample Survey:

 Morrow, Umatilla, Union, Baker, and Malheur Counties, Oregon. Revised Final. Golden: Tetra Tech, Inc.
- Andrefsky, W. 2004. "Materials and Contexts for a Culture History of the Columbia Plateau." In *Complex Hunter-Gatherers: Evolution and Organization of Prehistoric Communities on the Plateau of Northwestern North America*, edited by W. C. Prentiss and I. Kuijt, 23–35. Salt Lake City: University of Utah Press.
- Andrews, A., and K. Kutara. 2005. *Oregon's Timber Harvests: 1849–2004*. Salem: Oregon Department of Forestry.
- Asher, R. R. 1968. *Geology and Mineral Resources of a Portion of the Silver City Region, Owyhee County, Idaho*. Idaho Bureau of Mines and Geology Pamphlet No. 138. Moscow: Idaho Bureau of Mines and Geology.
- Baker County Chamber of Commerce. n.d. "History of Baker City, OR." *Baker County Chamber of Commerce*. Accessed April 8, 2016. http://www.visitbaker.com/live_and_work/history.aspx.
- Beck, C., and G. T. Jones. 1997. "The Terminal Pleistocene/Early Holocene Archaeology of the Great Basin." *Journal of World Prehistory* 11, no. 2: 161–236.
- _____. 2010. "Clovis and Western Stemmed: Population Migration and the Meeting of Two Technologies in the Intermountain West." *American Antiquity* 75, no. 1: 83–116.
- Beckham, S. D. 1991. *In Their Own Words: Diaries and Reminiscences of the Oregon Trail in Oregon, Vol. 1.* Oregon Trail Coordinating Council.
- Bedwell, S. F. 1970. "Prehistory and Environment of the Pluvial Fort Rock Lake Area of Southcentral Oregon." Ph.D. dissertation, Department of Anthropology, University of Oregon.
- _____. 1973. Fort Rock Basin: Prehistory and Environment. Eugene: University of Oregon Books.
- Bedwell, S. F., and L. S. Cressman. 1971. "Fort Rock Report: Prehistory and Environment of the Pluvial Fort Rock Lake Area of South-Central Oregon." In *Great Basin Anthropological Conference* 1970: Selected Papers, edited by C. M. Aikens, 1–25. University of Oregon Anthropological Papers No. 1. Eugene: University of Oregon Press.
- Bettinger, R. L., and M. A. Baumhoff. 1982. "The Numic Spread: Great Basin Culture in Competition." American Antiquity 47: 485–503.
- Blakeslee, D. J. 1988. "Indian Trails in the Central Plains." *Plains Anthropologist* 33, no. 119: 17–26.
- Braswell, K. 1986. "History of Eagle Valley, Baker County, Oregon." *Oregon Genealogy*. Last modified 1986. http://www.oregongenealogy.com/baker/historybc/eaglevalley.htm.
- Brauner, D. R. 1985. "Early Human Occupation in the Uplands of the Southern Plateau: Archaeological Evidence at the Pilcher Creek Site, Union County, Oregon." Unpublished report. Corvallis: Department of Anthropology, Oregon State University.

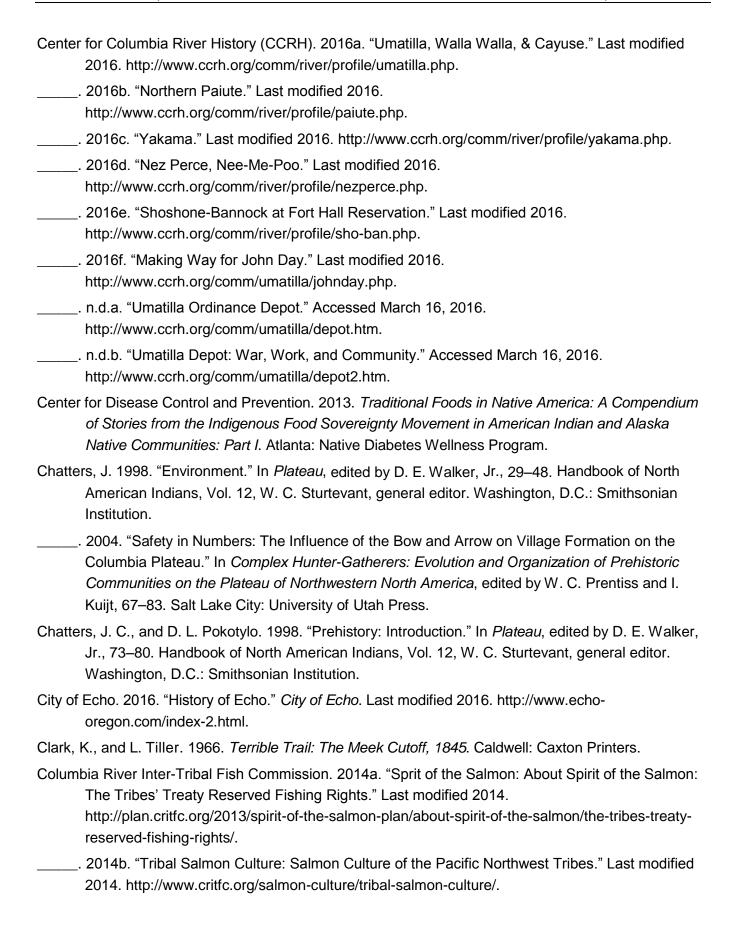
- Brooks, H. C., and L. Ramp. 1968. Gold and Silver in Oregon. Department of Geology and Mineral Industries Bulletin, Vol. 61. Portland: State of Oregon. Bryan, A. L. 1980. "The Stemmed Point Tradition: An Early Technological Tradition in Western North America." In Anthropological Papers in Memory of Earl H. Swanson, Jr., edited by L. Harten, C. Warren, and D. Tuohy, 77–107. Pocatello: Idaho State University Museum of Natural History. . 1988. "The Relationship of the Stemmed Point and Fluted Point Traditions in the Great Basin." In Early Human Occupation in Far Western North America: The Clovis-Archaic Interface, edited by J. A. Willig, C. M. Aikens, and J. L. Fagan, 53-74. Nevada State Museum Anthropological Papers No. 21. Carson City: Nevada State Museum. Buckles, W. G. 1988. Discussion. In Archaeology of the Eastern Ute: A Symposium, edited by P. R. Nickens, 218–232. CCPA Occasional Papers No. 1. Denver: Colorado Council of Professional Archaeologists. Bureau of Land Management (BLM). 1986. Oregon/Mormon Pioneer Historic Trails Management Plan. BLM. 2004a. BLM Manual 8100: The Foundations for Managing Cultural Resources. Washington, D.C. http://www.blm.gov/style/medialib/blm/wo/Planning_and_Renewable_Resources/coop_agencies /cr_publications.Par.44865.File.dat/Binder2-2.pdf. . 2004b. BLM Manual 8110: Identifying and Evaluating Cultural Resources. Washington, D.C. http://www.blm.gov/style/medialib/blm/wo/Information Resources Management/policy/blm man ual.Par.23101.File.dat/8110.pdf. BLM. 2006. "Split Estate: Private Surface / Public Minerals, What Does it Mean to You?" Last modified 2006. http://www.blm.gov/style/medialib/blm/wo/MINERALS__REALTY__AND_RESOURCE_PROTE CTION_/bmps.Par.41235.File.dat/Split%20Estate%20Presentation%202006.pdf. . 2009. "Desert Land Entries." Last modified October 20, 2006. http://www.blm.gov/wo/st/en/prog/more/lands/desert_land_entries.html. . 2012a. BLM Manual 6280: Management of National Scenic and Historic Trails and Trails Under Study or Recommended as Suitable for Congressional Designation. Washington, D.C. http://www.blm.gov/style/medialib/blm/wo/Information Resources Management/policy/blm man ual.Par.1039.File.dat/M6280%20NSHT%20Management Final 091212%20(2).pdf. . 2012b. "Legacy of the Homestead Act and Homesteading. Last modified 2012. http://www.blm.gov/wo/st/en/res/Education_in_BLM/homestead_act/legacy.print.html. BLM. 2013. "200 Years of a Land Office Business: A GLO Timeline." Last modified March 12, 2013. http://www.blm.gov/es/st/en/prog/glo/glo_timeline.html.
- Bureau of Reclamation (Reclamation). 2009. "Three Mile Falls Diversion Dam." Last modified January 2009. http://www.usbr.gov/projects/Facility.jsp?fac_Name=Three+Mile+Falls+Diversion+Dam.

. 2014. Draft Environmental Impact Statement and Land Use Plan Amendments for the

Boardman to Hemingway Transmission Line Project. Vale.



- Campbell, H. W. 1902. Soil Culture Manual. Lincoln: Woodruff-Collins Press.
- Carlyle, S. W., R. L. Parr, M. G. Hayes, and D. H. O'Rourke. 2000. "Context of Maternal Lineages in the Greater Southwest." American Journal of Physical Anthropology 113: 85–101.
- Casad, E. H., and T. L. Willett. 2000. *Uto-Aztecan: Structural, Temporal, and Geographic Perspectives*. Sonora: División de Humanidades y Bellas Artes, Universidad de Sonora.
- Cassells, E. S. 1997. The Archaeology of Colorado. Boulder: Johnson Printing.



- Columbia River Inter-Tribal Fish Commission. 2014c. "Sprit of the Salmon: Community Development Recommendations." Last modified 2014. http://plan.critfc.org/2013/spirit-of-the-salmon-plan/community-development-recommendations/.
- Commissioner of the U.S. GLO. 1917. Report of the Commissioner of the U.S. General Land Office to the Secretary of the Interior, for the Fiscal Year Ended June 30, 1917. Washington, D.C:.USDI.
- Compean, M. n.d. "Basque Americans in the Columbia River Basin." *Basque Americans in the Columbia River Basin*. Accessed February 19, 2016. http://archive.vancouver.wsu.edu/crbeha/ba/ba.htm.
- Confederated Tribes of the Umatilla Indian Reservation (CTUIR). n.d.a. "History of CTUIR." Accessed February 18, 2016. http://ctuir.org/history-culture/history-ctuir.
- _____. n.d.b. "About Us." Accessed February 18, 2016. http://ctuir.org/about-us.
- _____. n.d.c. "First Foods." Accessed January 26, 2016. http://ctuir.org/history-culture/first-foods.
- Confederated Umatilla Journal. 2008. "Putting First Foods First." *Confederated Umatilla Journal* (Pendleton), March 1.
- Cowles, J. 1960. "Cougar Mountain Cave in South Central Oregon." Daily News Press (Rainier, WA).
- Cressman, L. S. 1942. *Archaeological Researches in the Northern Great Basin*. Carnegie Institution of Washington Publication 538. Washington, D.C.: Carnegie Institution.
- Cressman, L. S. 1986. "Prehistory of the Northern Area." In *Great Basin*, edited by W. L. d'Azevedo, 120–126. Handbook of North American Indians, Vol. 11, W. C. Sturtevant, general editor. Washington, D.C.: Smithsonian Institution.
- Cressman, L. S. D. L. Dole, W. A. Davis, T. M. Newman, and D. J. Sheans. 1960. *Cultural Sequences at The Dalles, Oregon: A Contribution to Pacific Northwest Prehistory*. Transactions of the American Philosophical Society 50, no. 10. Philadelphia: American Philosophical Society.
- Cressman, L. S., and H. Williams. 1940. "Early Man in Southcentral Oregon: Evidence from Stratified Sites." In *Early Man in Oregon: Archaeological Studies in the Northern Great Basin*, edited by L. S. Cressman, H. Williams, and A. D. Krieger, 53–78. University of Oregon Monographs, Studies in Anthropology No. 3. Eugene: University of Oregon.
- Cressman, L. S., H. Williams, and A. D. Krieger. 1940. *Early Man in Oregon: Archaeological Studies in the Northern Great Basin*. University of Oregon Monographs, Studies in Anthropology No. 3. Eugene: University of Oregon.
- Danver, S. L., ed. 2013. *Encyclopedia of Politics of the American West, Vol. 1.* Los Angeles: Sage Reference.
- Dary, D. 2004. The Oregon Trail: An American Saga. New York: Oxford.
- Daugherty, R. D. 1956. *Early Man in the Columbia Intermontane Province*. University of Utah Anthropological Papers 24. Salt Lake City: University of Utah Press.
- Davis, B., and A. Swanson. n.d. The National Register of Historic Places in Idaho. Boise: ISHS.

- Davis, J. C., P. R. Fenske, and H. T. Ore. 1965. "Appendix B: Geological Evaluation of the Haskett Site." *Tebiwa* 8, no. 2: 29–32.
- Davis, L. G. 2001. "The Coevolution of Early Hunter-Gatherer Culture and Riparian Ecosystems in the Southern Columbia River Plateau." Ph.D. dissertation, Department of Anthropology, University of Alberta.
- Davis, L. G., and C. E. Schweger. 2004. "Geoarchaeological Context of Late Pleistocene and Early Holocene Occupation at the Copper's Ferry Site, Western Idaho, USA." *Geoarchaeology* 19, no. 17: 685–704.
- Davis, L. G., S. C. Willis, and S. J. Macfarlan. 2012. "Lithic Technology, Cultural Transmission, and the Nature of the Far Western Paleoarchaic/Paleoindian Co-Tradition." In *Meeting at the Margins: Prehistoric Cultural Interaction in the Intermountain West*, edited by D. Rhode, 47–64. Salt Lake City: University of Utah Press.
- d'Azevedo, W. L., ed. 1986. *Great Basin*. Handbook of North American Indians, Vol. 11, W. C. Sturtevant, general editor. Washington, D.C.: Smithsonian Institution.
- Deumling, D. 1972. "The Roles of the Railroad in the Development of the Grande Ronde Valley." Master's thesis, Department of Anthropology, Northern Arizona University
- Dielman, G. 1999. "Slough House Stage Stop." *Baker County Library District*. Last modified November 1999. http://www.bakerlib.org/files/archive/dielman-essays/Slough%20House%20Stage%20Stop.pdf.
- Dielman, G. 2013. "The Lone Pine of the Oregon Trail: Where Was It?" *Baker County Library District*. Last modified March 2013. http://www.bakerlib.org/files/archive/dielmanessays/Lonepine%20Oregon%20Trail.pdf.
- Dillehay, T. D. 2000. The Settlement of the Americas: A New Prehistory. New York: Basic Books.
- Dixon, E. J. 1999. Bones, Boats, and Bison: Archaeology and the First Colonization of Western North America. Albuquerque: University of New Mexico Press.
- Dort, W., Jr., and S. J. Miller. 1977. *Archaeological Geology of Birch Creek Valley and the Eastern Snake River Plain, Idaho*. Field Guide for the 1st Annual Field Trip, Division of Archaeological Geology. Idaho Falls: Geological Society for America.
- Douglass, W. A. 1979. "Basque Immigrants: Contrasting Patterns of Adaption in Argentina and the American West." In *Currents in Anthropology: Essays in Honor of Sol Tax*, edited by R. Hinshaw, 287–304. Mouton: The Hague.
- _____. 1985. Basque Sheepherders of the American West: A Photographic Documentary. Reno: University of Nevada Press.
- Douglass, W. A., and J. Bilbao.2005. *Amerikanuak: Basques in the New World*. Reno: University of Nevada Press.
- Doyle, S. B. 2016. "Echo." *The Oregon Encyclopedia*. Last modified 2016. http://www.oregonencyclopedia.org/articles/echo/#.Vuwp4OIrKUk.

- Drummond, B., and S. J. Steele. 2013. "Facing Climate Change: Plateau Tribes." *B. Drummond and S. J. Steele*. Last modified 2013. http://bdsjs.com/facing-climate-change/stories/plateau-tribes/.
- Dumond, D. E., and R. Minor. 1983. *Archaeology in the John Day Reservoir: The Wildcat Canyon Site* 35-GM-9. University of Oregon Anthropological Papers No. 30. Eugene: University of Oregon.
- Eastern Oregon Mining Association. 1999. "Oregon Gold Mining: Baker County Gold." Last modified December 1999. http://www.h2oaccess.com/articles.php/19991201.
- Edwards, R. 2009. "Changing Perceptions of Homesteading as a Policy of Public Domain Disposal." *Great Plains Quarterly* 29, no. 3: 179–202.
- Endacott, N. 1992. "The Archaeology of Squirt Cave: Seasonality, Storage, and Semi-Sedentism." Master's thesis, Department of Anthropology, Washington State University.
- Engeman, R. H. 2005. "Crowds Line Downtown LaGrande Street, 1908." *Oregon History Project*. Last modified 2005. http://oregonhistoryproject.org/articles/historical-records/crowds-line-downtown-lagrande-streets-1908/#.VubSN_krKUk.
- _____. 2009. The Oregon Companion. Portland: Timber Press.
- Etulain, R. W. 1991. Basques of the Pacific Northwest. Boise: University of Idaho Press.
- Fagan, J. L. 1983. "The Dietz Clovis Site: A Status Report." *Current Archaeological Happenings in Oregon* 8, no. 2: 3–4.
- Fagan, J. L. 1984. "Archaeological Investigations at the Dietz Clovis Site, 1984." Current Archaeological Happenings in Oregon 10, no. 1: 3–6.
- Federal Highway Administration (FHWA). 2015a. "Highway History: U.S. 95 and Idaho's North and South Highway." Last modified November 18, 2015. http://www.fhwa.dot.gov/highwayhistory/us95.cfm.
- _____. 2015b. "Highway History: What is the Longest Road in the United States?" Last modified November 18. https://www.fhwa.dot.gov/infrastructure/longest.cfm.
- Fiedel, S. J. 2014. "Did Pre-Clovis People Inhabit the Paisley Caves (And Why Does It Matter)?" Human Biology Open Access Pre-Prints 47. Detroit: Wayne State University.
- Fowler, C. 1986. "Subsistence." In *Great Basin*, edited by W. L. d'Azevedo, 64–97. Handbook of North American Indians, Vol. 11, W. C. Sturtevant, general editor. Washington, D.C.: Smithsonian Institution.
- Franzen, J. G. 1981. Southeastern Idaho Cultural Resources Overview, Burley and Idaho Falls

 Districts: Final Report R-2196. Submitted to the BLM. Jackson: Commonwealth Associates.
- Freidel, D. E. 2001. "Pleistocene Lake Chewaucan: Two Short Pieces on Hydrological Connections and Lake-level Oscillations." In *Quaternary Studies near Summer Lake, Oregon: Friends of the Pleistocene Ninth Annual Pacific Northwest Cell Field Trip September 28–30, 2001*, edited by R. Negrini, S. Pezzopane, and T. Badger, DF.1–DF.3.

- French, D. H. 1965. "Ethnobotany of the Pacific Northwest Indians." *Economic Botany* 19, no. 4: 378–382.
- French, D. H., and K. S. French. 1998. "Wasco, Wishram, and Cascades." In *Plateau*, edited by D. E. Walker, Jr., 360–377. Handbook of North American Indians Vol. 12, W. C. Sturtevant, general editor. Washington, D.C.: Smithsonian Institution.
- French, H. T. 1914. *History of Idaho: A Narrative Account of Its Historical Progress, Its People and Its Principal Interests, Vol. 1.* Chicago: Lewis Publishing Company.
- Galbraith, W. A., and E. W. Anderson. 1971. "Grazing History of the Northwest." *Journal of Range Management* 24, no. 1: 6–12.
- Galm, J. R., G. D. Hartmann, R. A. Matsen, and G. O. Stephenson. 1981. A Cultural Resource Overview of Bonneville Power Administration's Mid-Columbia Project, Central Washington. Reports in Archaeology and History 100-116. Cheney: Eastern Washington University, Archaeological and Historical Services.
- Gates, P. W. 1968. *History of Public Land Law Development*. Washington, D.C.: Zenger Publishing Co. . 1978. *Land Policies in Kern County*. Bakersfield: Kern County Historical Society.
- Gilluly, J., J. C. Reed, and C. F. Park, Jr. 1933. "Some Mining Districts of Eastern Oregon." In *Continuations to Economic Geology: Short Papers and Preliminary Reports*, edited by G. F. Loughlin, 1–140. USGS Bulletin No. 846. Washington, D.C.: U.S. Government Printing Office.
- Goldberg, P., F. Berna, and R. I. Macqhail. 2009. "Comment on 'DNA from Pre-Clovis Human Coprolites in Oregon, North America." *Science* 325: 148.
- Gould, R. T., and M. G. Plew. 2001. *Archaeological Excavations at Three Island Crossing*. Boise: Boise State University.
- Grayson, D. K. 2011. *The Great Basin: A Natural Prehistory, Revised and Expanded.* Berkley: University of California Press.
- Green, J. P. 1972. "Archaeology of the Rock Creek Site 10-CA-33, Sawtooth National Forest, Cassia County, Idaho." Master's thesis, Department of Anthropology, Idaho State University.
- Green, T. J. 1982. "House Form and Variability at Givens Hot Springs, Southwest, Idaho." *Idaho Archaeologist* 6(1–2):33–44.
- _____. 1993. Aboriginal Residential Structures in Southern Idaho. *Journal of California and Great Basin Anthropology* 15, no. 1: 58–72.
- Green, T. J., B. Cochran, T. W. Fenton, J. C. Woods, G. Titmus, L. Tieszen, M. A. Davis, et al. 1998. "The Buhl Burial: A Paleoindian Woman from Southern Idaho." *American Antiquity* 83, no. 3: 437–456.
- Gruhn, R. 1961a. *The Archaeology of Wilson Butte Cave, South-Central Idaho*. Occasional Papers of the Idaho State College Museum No. 6. Pocatello: Idaho State College.

- Gruhn, R.1961b. "A Collection of Artifacts from Pence-Duerig Cave in South-Central, Idaho." *Tebiwa* 4, no. 1: 1–24.
- Guilday, J. E. 1967. "Small Mammal Remains from the Wasden Site (Owl Cave), Bonneville County, Idaho." *Tebiwa* 12, no. 1: 47–57.
- Hambleton, J. H., and T. J. Hambleton. 2014. *Wood, Water & Grass: Meek Cutoff of 1845*. Caldwell: Caxton Press.
- Hanes, R. C. 1995. *Treaties, Spirituality, and Ecosystems: American Indian Interests in the Northern Intermontane Region of Western North America*. U.S. Government Documents, Utah Regional Depository Paper No. 234. Eugene: BLM.
- Hanley, M., and E. Lucia. 1973. *Owyhee Trails: The West's Forgotten Corner*. Caldwell: Caxton Printers.
- Harper, B. L., and D. E. Walker, Jr. 2015. "Comparison of Contemporary and Heritage Fish Consumption Rates in the Columbia River Basin." *Human Ecology* 43, no. 2: 225–236.
- Harten, L. 1980. "The Osteology of Human Skeletal Materials from the Braden Site, 10-WN-117, in Western Idaho." In *Anthropology Papers in Memory of Earl H. Swanson*, edited by L. B. Harten, C. N. Warren, and D. R. Tuohy, 130–148. Pocatello: Idaho Museum of Natural History.
- Hartmans, D, S. Donovan, and J. Patterson. 2001. *National Register of Historic Places Nomination Inventory Form for the La Grande Commercial Historic District*. USDI, NPS.
- Hauser, S. 2015. Letter RE: Docket No. 58-0102-1201 Upper Snake River Tribes Foundation Comments Regarding the Idaho Department of Environmental Quality Recommendations on Criteria Calculation. Upper Snake River Tribes Foundation, Inc. https://www.deq.idaho.gov/media/60177518/58-0102-1201-usrt-comment-1115.pdf.
- Hedin, D. A. n.d. "The Timber Culture Acts." *The Minnesota Legal History Project*. Accessed March 11, 2016. http://www.minnesotalegalhistoryproject.org/assets/Timber%20Culture%20Acts.pdf.
- Henrikson, L. S. 1996. *Prehistoric Cold Storage on the Snake River Plain: Archaeological Investigations at Bobcat Cave*. Monographs in Idaho Archaeology and Ethnology No. 1. Archaeological Survey of Idaho. Boise: ISHS.
- Henrikson. 2003. "Bison Freezers and Hunter-Gatherer Mobility: Archaeological Analysis of Cold Lava Tube Caves on Idaho's Snake River Plain." *Plains Anthropologist* 48: 263–285.
- _____. 2005. "Bison Heights: A Late Holocene Bison Kill Site on Idaho's Snake River Plain." *North American Archaeologist* 26, no. 4: 333–355.
- Hibbard, D. 1977a. *National Register of Historic Places Inventory Nomination Inventory Form for Poison Creek Stage Station*. USDI, NPS.
- ____. 1977b. National Register of Historic Places Inventory Nomination Inventory Form for Bernard's Ferry. USDI, NPS.

- Hicks, B. 1995. Archaeological and Historical Research at the Well Spring Oregon Trail Site, Naval Weapons System Testing Facility, Boardman, Oregon. Prepared for the NPS, Pacific Northwest Region. Seattle: BOAS, Inc.
- High Desert Rails. n.d. "Mount Emily Lumber Company." High Desert Rails. Accessed March 16, 2016. http://www.trainweb.org/highdesertrails/mel.html.
- Holmer, R. H. 1990. Prehistory of the Northern Shoshone. Rendezvous 26: 41-60.
- Holmer, R. N., and B. L. Ringe. 1986. Excavations at Wahmuza. In *Shoshone-Bannock Culture History*, edited by R. N. Holmer, 69–203. Swanson-Crabtree Anthropological Research Laboratory Reports of Investigations 85-16. Pocatello: Idaho State University.
- Hug, B. D. 1961. *History of Union County*. La Grande: Eastern Oregon Review.
- Hunn, E. S. 1990a. "Nch'i-Wána, 'The Big River': Mid-Columbia Indians and Their Land." Seattle: University of Washington Press.
- _____. 1990b. "The Plateau Culture Area." In *Native North Americans: An Ethnohistorical Approach*, edited by D. L. Boxberger, 361–385. Dubuque: Kendall/Hunt Publishing Company.
- Hunn, E. S., and D. H. French. 1998. "Western Columbia River Sahaptins." In *Plateau*, edited by D. E. Walker, Jr., 378–394. Handbook of North American Indians, Vol. 12, W. C. Sturtevant, general editor. Washington, D.C.: Smithsonian Institution.
- Hunn, E. S., N. J. Turner, and D. H. French. 1998. "Ethnobotany and Subsistence." In *Plateau*, edited by D. E. Walker, Jr., 525–545. Handbook of North American Indians, Vol. 12, W. C. Sturtevant, general editor. Washington, D.C.: Smithsonian Institution.
- Hutchinson, D. J., and L. R. Jones, eds. 1993. *Emigrant Trails of Southern Idaho: Adventures in the Past.* Idaho Cultural Resources Series, Number 1. Boise: USDI, BLM, and ISHS.
- Idaho Chapter Oregon-California Trails Association (Idaho Chapter OCTA). 2016. "Utter Disaster." *Idaho Chapter Oregon-California Trails Association*. Last modified 2016. http://www.idahoocta.org/Utter_Summary.html.
- Idaho Museum of Natural History. n.d. "Digital Atlas of Idaho: 19th Century Forts & Military Installations: For Boise." *Idaho Museum of Natural History, Idaho State University*. Accessed September 2016. http://imnh.isu.edu/digitalatlas/geog/forts/text/boise.htm.
- Idaho State Historical Society (ISHS). 1964. *Owyhee County*. Idaho State Historical Society Reference Series No. 200. Boise. http://www.history.idaho.gov/sites/default/files/uploads/reference-series/0336.pdf.

series/0336.pdf.
 1965. Fort Boise (United States Army). Idaho State Historical Society Reference Series, No. 356. Boise. http://history.idaho.gov/sites/default/files/uploads/reference-series/0356.pdf.
 1966. <i>The Snake War, 1864–1868.</i> Idaho State Historical Society Reference Series No. 236. Boise. http://history.idaho.gov/sites/default/files/uploads/reference-series/0236.pdf.
 1969. Bannock War at Camas Prairie. Idaho State Historical Society Reference Series No. 474. Boise. http://history.idaho.gov/sites/default/files/uploads/reference-series/0474.pdf.

- ISHS. 1972. Goodale's Cutoff. Idaho State Historical Society Reference Series No. 51. Boise. http://history.idaho.gov/sites/default/files/uploads/reference-series/0051.pdf. . 1982a. Olds Ferry. Idaho State Historical Society Reference Series No. 758. Boise. http://www.history.idaho.gov/sites/default/files/uploads/reference-series/0758.pdf. . 1982b. Snake River Ferries. Idaho State Historical Society Reference Series No. 54. Boise. http://www.history.idaho.gov/sites/default/files/uploads/reference-series/0054.pdf. ___. 1993. Site of Utter Party Massacre. Idaho State Historical Society Reference Series No. 233. Boise. http://www.history.idaho.gov/sites/default/files/uploads/reference-series/0233.pdf. . 1994. Goodale's Cutoff from Boise Valley to Powder River. Idaho State Historical Society Reference Series No. 1048. Boise. http://www.history.idaho.gov/sites/default/files/uploads/reference-series/1048.pdf. . 1995. Goodale's Cutoff North of Timmerman's Hill. Idaho State Historical Society Reference Series No. 1071. Boise. http://www.history.idaho.gov/sites/default/files/uploads/referenceseries/1071.pdf. _. n.d. Idaho's Indian Wars. Idaho State Historical Society Research Series No. 23. Boise. http://www.history.idaho.gov/sites/default/files/uploads/reference-series/0023.pdf. Institute for Tribal Environmental Professionals. 2007. "Traditional Knowledge: First Foods & Climate Change." Northern Arizona University. Last modified 2007.
- Jackman, E. R., and J. Scharff. 1996. *Steens Mountains in Oregon's High Desert Country*. Caldwell: Caxton Printers.

http://www.nau.edu/itep/main/tcc/Tribes/tdk_ffoods.

- Jenkins, D. L., T. J. Connolly, and C. M. Aikens. 2004. "Early and Middle Holocene Archaeology in the Northern Great Basin: Dynamic Natural and Cultural Ecologies." In *Early and Middle Holocene Archaeology of the Northern Great Basin*, edited by D. L. Jenkins, T. J. Connolly, and C. M. Aikens, 1–20. University of Oregon Anthropological Papers No. 62. Eugene: University of Oregon.
- Jenkins, D. L., T. J. Connolly, and P. Baxter. 2010. Riverine Resource Use on the Oregon-Idaho Border: Archaeological Investigations at 35ML1328 and 35ML1379, North Ontario, Malheur County. University of Oregon Anthropology Papers No. 69. Eugene: Museum of Natural and Cultural History and State Museum of Anthropology.
- Jenkins, D. L., L. Davis, T. W. Stafford, Jr., P. F. Campos, B. Hockett, G. T. Jones, L. S. Cummings, et al. 2012. "Clovis Age Western Stemmed Projectile Points and Human Coprolites at the Paisley Caves." *Science* 337: 223–228.
- Justice, N. D. 2002. *Stone Age Spear and Arrow Points of California and the Great Basin*. Bloomington: Indiana University Press.
- Kaestle, F. A., and D. G. Smith. 2001. "Ancient Mitochondrial DNA Evidence for Prehistoric Population Movement: the Numic Expansion." *American Journal of Physical Anthropology* 115: 1–12.

- Kinkade, M. D., W. W. Elmendorf, B. Rigsby, and H. Aoki. 1998. "Languages." In *Plateau*, edited by D. E. Walker, Jr., 49–72. Handbook of North American Indians, Vol. 12, W. C. Sturtevant, general editor. Washington, D.C.: Smithsonian Institution.
- Kirby, V. S. 1989. *True Buckaroo Tales From the Vanishing West*. Baker City: Record Courier Printers.
- Koschman, A. H., and M. H. Bergendahl. 1968. *Principal Gold-Producing Districts of the United States*. Washington, D.C.: USDI.
- Lamb, S. 1958. "Linguistic Prehistory in the Great Basin." *International Journal of American Linguistics* 29: 95–100.
- Lang, W. L. 2016. "Oregon Trail." *The Oregon Encyclopedia*. Last modified 2016. http://www.oregonencyclopedia.org/articles/oregon_trail/#.VwKkLvkrKUI.
- Laubaugh, G. 2012. "The Oregon-Washington Railroad and Navigation Company." *The Pacific Northwest Chapter, National Railroad Historical Society*. Last modified 2012. https://www.pnwc-nrhs.org/hs_or_n.html.
- Layton, S. J. 1988. To No Privileged Class: The Rationalization of Homesteading and Rural Life in the Early Twentieth-Century American West. Salt Lake City: Signature Books.
- Layton, T. N. 1972a. "Lithic Chronology in the Fort Rock Valley, Oregon." *Tebiwa* 15, no. 2: 1–21.
- _____. 1972b. "A 12,000 Year Obsidian Hydration Record of Occupation, Abandonment and Lithic Change from the Northwestern Great Basin." *Tebiwa* 15, no. 2: 22–28.
- Legislature of the State of Idaho. 2014. "Senate Bill 1227." *State of Idaho Transportation Committee*. Effective August 1, 2014. https://legislature.idaho.gov/legislation/2014/S1227.pdf.
- Leonhardy, F. C., and D. G. Rice. 1970. "Proposed Culture Typology for the Lower Snake River Region, Southeastern Washington." *Northwest Anthropological Research Notes* 4, no. 1: 1–29.
- Lissandrello, S. 1976. *National Register of Historic Places Nomination Inventory Form for the Oregon Trail Ruts*. USDI, NPS.
- Lohse, E. S. 1995. "Northern Intermountain West Projectile Point Chronology." *Tebiwa* 25, no. 1: 3–51.
- Lohse, E. S., and D. Sammons-Lohse. 1986. "Sedentism on the Columbia Plateau: A Matter of Degree Related to the Easy and Efficient Procurement of Resources." *Northwest Anthropological Research Notes* 20, no. 2: 115–136.
- Lohse, E. S., and R. Sprague. 1998. "History of Research." In *Plateau*, edited by D. E. Walker, Jr., 8–28. Handbook of North American Indians, Vol. 12, W. C. Sturtevant, general editor. Washington, D.C.: Smithsonian Institution.
- Lovell, N. C., B. C. Chisholm, D. E. Nelson, and H. P. Scharcz. 1986. "Prehistoric Salmon Consumption in Interior British Columbia." *Canadian Journal of Archaeology* 10: 99–106.
- Madsen, B. D. 1985. *The Shoshoni Frontier and the Bear River Massacre*. Salt Lake City: University of Utah Press.

- Madsen, B. D. 2007. "The Paleoarchaic to Archaic Transition in the Great Basin." In *Paleoindian or Paleoarchaic? Great Basin Human Ecology at the Pleistocene-Holocene Transition*, edited by K. E. Graf and D. N. Schmitt, 3–22. Salt Lake City: University of Utah Press.
- Madsen, D. B., and D. E. Rhode, eds. 1994. *Across the West: Human Population Movement and the Expansion of the Numa*. Salt Lake City: University of Utah Press.
- Marshall, A. G. 1977. "Nez Perce Social Groups: An Ecological Interpretation." Ph.D. dissertation, Department of Anthropology, Washington State University.
- McArthur, L. A., and L. L. McArthur. 2003. *Oregon Geographic Names*. Portland: Oregon Historical Society Press.
- McCaslin, F. E. 1965. "A Brief History of the Oregon Portland Cement Co." The Ore Bin 27, no. 2.
- McGill, J. 2006a. "Jeffrey-Goodale Cutoff & McTucker Road Distinctions." Trail Dust 19, no. 8.
- _____. 2006b. "Goodale's Cutoff Remnants Stretch Across Oregon!" Trail Dust 19, no. 6.
- _____. 2006c. "1st Zigzag Road Trip Rewarding!" Trail Dust 19, no. 4.
- McKinley, C. 2012. West Extension Irrigation District Boundary Adjustment Final Environmental Assessment. Yakima: Reclamation, Columbia-Cascades Area Office, Umatilla Basin Project.
- Meatte, D. S., G. Titmus, and J. C. Wood. 1988. "Initial Investigations at Kelvin's Cave (10-LN-93), Lincoln County, South-Central Idaho." Unpublished report. Boise: Boise State University.
- Mehringer, P. J., Jr. 1985. "Late-Quaternary Pollen Records from the Interior Pacific Northwest and Northern Great Basin of the United States." In *Pollen Records of Late-Quaternary North American Sediments*, edited by Vaughn M. Bryant and Richard G. Holloway, 167–189. AASP Foundation.
- Mehringer, P. J., Jr. 1986. "Prehistoric Environments." In *Great Basin*, edited by W. L. d'Azevedo, 31–50. Handbook of North American Indians, Vol. 11, W. C. Sturtevant, general editor. Washington, D.C.: Smithsonian Institution.
- Meinig, D. W. 1955. "The Growth of Agricultural Regions in the Far West, 1859–1910." *Journal of Geography* 54: 221–232.
- Meltzer, D. J. 2006. Folsom: New Archaeological Investigations of a Classic Paleoindian Bison Kill. Berkley: University of California Press.
- _____. 2009. First Peoples in a New World: Colonizing Ice Age America. Berkley: University of California Press.
- Metzler, S. 1978. "Current Status of Excavations at Bachman Cave." *Idaho Archaeologist* 2, no. 1: 2–4.
- Michno, G. F. 2003. *Encyclopedia of Indian Wars: Western Battles and Skirmishes, 1850–1890.*Missoula: Mountain Press Publishing Company.
- _____. 2007. Deadliest Indian War in the West. Caldwell: Caxton Press.
- Miller, S. J. 1972. "Weston Canyon Rockshelter: Big-game Hunting in Southeastern Idaho." Master's thesis, Department of Anthropology, Idaho State University.

- Miller, S. J. 1982. "The Archaeology and Geology of an Extinct Megafauna/Fluted Point Association at Owl Cave, the Wasden Site, Idaho: A Preliminary Report." In *Peopling of the New World*, edited by J. E. Ericson, R. E. Taylor and R. Berger, 81–95. Anthropological Papers No. 23. Los Altos: Ballena Press.
- Mitchell, V. E. 2010. *History of the Florida Mountain Mines, Owyhee County, Idaho*. Idaho Geological Survey Staff Report No. 10-7. Moscow: Idaho Geological Survey, University of Idaho.
- Moerman, D. E. 1998. Native American Ethnobotany. Portland: Timber Press.
- Montgomery, D. W. 1992. *The Brazen Overlanders of 1845*. Berwyn Heights: Heritage Books.
- Moulton, G. E., compiler. 2002. *The Journals of the Lewis and Clark Expedition*. 13 vols. Lincoln: University of Nebraska Press.
- Murphy, R. F., and Y. Murphy. 1986. "Northern Shoshone and Bannock." In *Great Basin*, edited by W. L. d'Azevedo, 284–307. Handbook of North American Indians, Vol. 11, W. C. Sturtevant, general editor. Washington, D.C.: Smithsonian Institution.
- Musil, R. R. 2004. "If It Ain't Fluted, Don't Fix It: Form and Context in the Classification of Early Projectile Points in the Far West." In *Early and Middle Holocene Archaeology of the Northern Great Basin*, edited by D. L. Jenkins, T. J. Connolly, and C. M. Aikens, 272–280. University of Oregon Anthropology Papers No. 62. Eugene: University of Oregon.
- National Archives. n.d. "Teaching with Documents: The Homestead Act of 1862." Accessed March 11, 2016. https://www.archives.gov/education/lessons/homestead-act/.
- National Oceanic and Atmospheric Administration (NOAA) Fisheries. n.d. "West Coast Region: Salmon & Steelhead: United States v. Oregon." *Fisheries*. Accessed January 28, 2016. http://www.westcoast.fisheries.noaa.gov/fisheries/salmon_steelhead/united_states_v_oregon.ht ml.

National Park Service (NPS). 1995. How to Apply the National Register Criteria for Evaluation. National

Register Bulletin No. 15. Washington, D.C.
 . 1998. Oregon/Mormon Pioneer National Historic Trails: Management and Use Plan Update. Washington, D.C.
. 2002. "John Day Fossil Beds: Chapter Five: Transportation (continued): The Dalles-Boise Military Road." Last modified April 25. https://www.nps.gov/parkhistory/online_books/joda/hrs/hrs5b.htm.
 . 2015. "Additional Routes of the Oregon, Mormon Pioneer, California, and Pony Express NHTs." Last modified 2015. http://parkplanning.nps.gov/projectHome.cfm?projectID=31277.
 . n.d.a. "Goodales Cutoff." Accessed February 18, 2016. http://www.nps.gov/crmo/historyculture/goodales-cutoff.htm.
. n.d.b. "Lewis & Clark: From the Plains to the Pacific." Accessed April 18, 2016.

https://www.nps.gov/lecl/index.htm.

- NPS. n.d.c. "Water in the West." Accessed March 11, 2016.

 http://www.nps.gov/nr/travel/ReclamationDamsIrrigationProjectsAndPowerplants/Water_In_The
 _West.html.
- Oman, M. 1999. Lookout Mountain Site Reports: BK-320-324, BK-326-330, BK-332, BK-336-339, BK-385. Vale: Baker Resource Area, Vale District.
- Ore, H. T. 1968. "Preliminary Petrographic Analysis of the Sediments at the Wasden Site (Owl Cave)." *Tebiwa* 11, no. 1: 37–47.
- Oregon Blue Book. 2016. "Oregon History: Cayuse Indian War." Last modified 2016. http://bluebook.state.or.us/cultural/history/history11.htm.
- Oregon Encyclopedia. 2016. "Umatilla Army Depot." Last modified 2016. http://www.oregonencyclopedia.org/articles/umatilla_army_depot/#.Vumn1eIrKUk.
- Oregon Legislative Assembly. 2013. "Senate Bill 461." *Oregon Legislative Assembly Regular Session*. Effective January 1, 2014. https://olis.leg.state.or.us/liz/2013R1/Downloads/MeasureDocument/SB461.
- Oregon Trails Coordinating Council. 1998. Oregon Historic Trails Report.
- Owyhee Cattlemen's Association. n.d. "History." Accessed March 9, 2016. http://www.owyheecattlemen.com/history/.
- Parker, N. B. 1923. "Blazing the Oregon Trail." *The Highway Magazine* 14, no. 9: 3–5.
- Parker, P. L., and T. F. King. 1998. *Guidelines for Evaluating and Documenting Traditional Cultural Properties*. National Register Bulletin No. 38. Washington, D.C.: USDI, NPS.
- Pavesic, M. G. 1985. "Cache Blades and Turkey Tails: Piecing Together the Western Idaho Archaic Burial Complex." In *Stone Tool Analysis: Essays in Honor of Don E. Crabtree*, edited by M. G. Plew, J. C. Woods, and M. G. Pavesic, 55–89. Albuquerque: University of New Mexico Press.
- _____. 2000. "Prehistoric Pipes from the Olds Ferry Dunes Site (10-WN-557), Western Idaho." *Journal of California and Great Basin Anthropology* 22, no. 2: 321–331.
- Phinney, W., and J. Karson. 2007. "Confederated Tribes of the Umatilla Indian Reservation: Modern Indian Peoples Sustained by the Land and Rivers of their Ancestors." In *The First Oregonians*, edited by L. Berg. Portland. Oregon Council for the Humanities.
- Pinson, A. O. 2004. "Of Lakeshores and Dry Basin Floors: A Regional Perspective on the Early Holocene Record of Environmental Change and Human Adaptation at the Tucker Site." In *Early and Middle Holocene Archaeology of the Northern Great Basin*, edited by D. L. Jenkins, T. J. Connolly, and C. M. Aikens, 53–76. University of Oregon Anthropological Papers No. 62. Eugene: University of Oregon.
- _____. 2011. "The Clovis Occupation of the Dietz Site (35LK1529), Lake County, Oregon, and its Bearing on the Adaptive Diversity of Clovis Foragers." *American Antiquity* 76, no. 2: 285–313.
- Piper, A. M., and F. B. Lacey. 1926. *Geology and Metalliferous Resources of the Region about Silver City, Idaho*. Idaho Bureau of Mines and Geology Bulletin No. 11. Idaho Bureau of Mines.

- Pisani, D. 2002. Water and American Government: The Reclamation Bureau, National Water Policy, and the West, 1902–1935. Oakland: University of California Press.
- Plew, M.G. 2008. The Archaeology of the Snake River Plain. 2nd ed. Boise: Boise State University.
- Poinar, H., S. Fiedel, C. E. King, A. M. Devault, K. Bos, M. Kuch, and R. Debruyne. 2009. "Comment on 'DNA from Pre-Clovis Human Coprolites in Oregon, North America." *Science* 325: 148.
- Popoff, C.C. 1952. *Birmingham Group of Claims, Flint Mining District, Owyhee County, Idaho*. Boise: U.S. Government Office Memorandum.
- Porterfield, J. 2005. The Homestead Act of 1862: A Preliminary Source History of the Settlement of the American Heartland in the Late 19th Century. New York: The Rosen Publishing Group, Inc.
- Potter, M. F. 1995. Oregon's Golden Years. Lincoln: University of Nebraska Press.
- Powell, D. C. 2008. *Early Timber Harvesting in the Blue Mountains*. USFS. http://www.fs.usda.gov/Internet/FSE_DOCUMENTS/fsbdev7_015647.pdf.
- Prentiss, W. C., J. C. Chatters, M. Linert, D. S. Clarke, and R. C. O'Boyle. 2006. "The Archaeology of the Plateau of Northwestern North America During the Late Prehistoric Period (3500–200 B.P.): Evolution of Hunting and Gathering Societies." *Journal of World Prehistory* 19, no. 1: 47–118.
- Prescott, J. H. n.d. Western Lime Letter Report. J. D. Prescott.

 http://www.oregongeology.org/sub/milo/archive/MiningDistricts/BakerCounty/LowerBurntCreekDistrict/WesternLime/WesternLimeReport.pdf.
- Preston, R. N. 1972. Historical Maps of Oregon. Corvallis: Western Guide Publishers.
- Quaempts, E., S. Schumacher, and C. Shippentower. 2007. "Using First Foods to Direct Natural Resources Restoration and Monitoring." Poster presented at the 1st Annual Meeting of the Huckleberry Summit, Eatonville, WA.
- Query, C. F. 2008. A History of Oregon Ferries Since 1826. Bend: Maverick Books.
- Ragen, B. G. 2013. *The Meek Cutoff: Tracing the Oregon Trail's Lost Wagon Trail of 1845*. Seattle: University of Washington Press.
- Rajtar, S. 1999. *Indian War Sites: A Guidebook to Battlefields, Monuments, and Memorials, State by State with Canada and Mexico*. Jefferson: McFarland & Company, Inc.
- Ray, V. F. 1942. *Culture Element Distributions: XVII, Plateau*. University of California Anthropological Records 8, no. 2. Berkeley: University of California Press.
- Reed, W. G., J. W. Ross, B. L. Ringe, and R. N. Holmer. 1986. *Archaeological Investigation on the Idaho National Engineering Laboratory 1984–1985: A Cultural Resource Inventory Project, Revised Edition*. Swanson/Crabtree Anthropological Research Laboratory Reports of Investigations 87-1. Pocatello: Swanson/Crabtree Anthropological Research.

- Reid, K. C. 1988. Downey Gulch Archaeology: Excavations at Two Seasonal Camps on the Joseph Upland, Wallowa-Whitman National Forest, Unity District, Oregon, 1984. Contributions in Cultural Resource Management No. 22. Center for Northwest Anthropology. Pullman: Washington State University.
- Ringe, B. L. 1995. "Locational Analysis and Preliminary Predictive Model for Prehistoric Cultural Resources on the Idaho National Engineering Laboratory." Master's thesis, Department of Anthropology, Idaho State University.
- Robbins, W. G. 1997. *Landscapes of Promise: The Oregon Story 1800–1940.* Seattle: University of Washington Press.
- Robertson, D. B. 1995. *Encyclopedia of Western Railroad History, Vol. 3: Oregon, Washington.*Caldwell: Caxton Printers.
- Rodgers, A. K., and R. M. Yohe. 2006. "Diversion Dam Cave (10-AA-99): A Paleoindian Site near Boise, Idaho." *North American Archaeologist* 27, no. 1: 41–67.
- Rogers, J. S., and C. Pfaff. 2010. *National Register of Historic Places Nomination Inventory Form for the Owyhee Dam Historic District*. USDI, NPS.
- Ruby, R. H., and J. A. Brown. 1972. *The Cayuse Indians, Imperial Tribesmen of Old Oregon*. Norman: University of Oklahoma Press.
- _____. 1981. Indians of the Pacific Northwest. Norman: University of Oklahoma Press.
- Rudolph, T., ed. 1995. "The Hetrick Site: 11,000 Years of Prehistory in Weiser Valley." Unpublished report. Boise: Idaho Transportation Department.
- Salo, L. W. 1985. "Large Scale Analytic Units: Chronological Periods and Types." In Summary of Results, Chief Joseph Dam Cultural Resources Project, Washington, edited by S. K. Campbell, 183–222. Seattle: Office of Public Archaeology, Institute for Environmental Studies, University of Washington.
- Sanford, S., and R. W. Stone. 1914. *Useful Minerals of the United States*. USGS Bulletin No. 585. Washington, D.C.: USGS, USDI, Government Printing Office.
- Sanger, G. P. 1869. Statutes at Large, Treaties, and Proclamations, of the United States of America from December 1867 to March 1869, Vol. XV. Boston: Little, Brown, and Company.
- Sargeant, K. E. 1973. "The Haskett Tradition: A View from Redfish Overhang." Master's thesis, Department of Anthropology, Idaho State University.
- Scholz, A., K. O'Laughlin, D. Geist, J. Uehara, D. Peone, L. Fields, T. Kleist, et al. 1985. *Compilation of Information on Salmon and Steelhead Total Run Size, Catch and Hydropower Related Losses in the Upper Columbia River Basin, Above Grand Coulee Dam.* Fisheries Technical Report No. 2. Cheney: Upper Columbia United Tribes Fisheries Center, Eastern Washington University.
- Schuster, H. H. 1998. "Yakima and Neighboring Groups." In *Plateau*, edited by D. E. Walker, Jr., 327–351. Handbook of North American Indians Vol. 12, W. C. Sturtevant, general editor. Washington, D.C.: Smithsonian Institution.

- Schwantes, C. A. 1991. *In Mountain Shadows: A History of Idaho*. Lincoln: University of Nebraska Press.
- Schwartz, E. A. 1997. *The Rouge River Indian War and Its Aftermath, 1850–1980.* Norman: University of Oklahoma Press.
- Shelley, C. W. 1999. "The Resurrection of a River: Re-watering the Umatilla Basin." *Center for Columbia River History*. Last modified 1999. http://www.ccrh.org/comm/river/docs/ubasin.htm.
- Shimkin, D. B. 1986. "Eastern Shoshone." In *Great Basin*, edited by W. L. d'Azevedo, 308–335.

 Handbook of North American Indians, Vol. 11, W. C. Sturtevant, general editor. Washington, D.C.: Smithsonian Institution.
- Shoshone-Bannock Tribes. 2015. "Home." *Shoshone-Bannock Tribes*. Last modified 2015. http://www.shoshonebannocktribes.com/.
- Shoshone Paiute Tribes of the Duck Valley Indian Reservation. 2016. "History." Shoshone Paiute Tribes of the Duck Valley Indian Reservation. Last modified 2016. http://www.shopaitribes.org/culture/.
- Simms, S. R. 2008. *Ancient Peoples of the Great Basin and Colorado Plateau*. Walnut Creek: Left Coast Press.
- Sistiaga, A., F. Berna, R. Laursen, and P. Goldberg. 2014. "Steroidal Biomarker Analysis of a 14,000 Years Old Putative Human Coprolite from Paisley Cave, Oregon." *Journal of Archaeological Science* 41: 813–817.
- Stene, E. A. 1996. *Owyhee Project*. Reclamation. http://www.usbr.gov/projects//ImageServer?imgName=Doc_1305125632747.pdf.
- Stern, T. 1998. "Cayuse, Umatilla, and Walla Walla." In *Plateau*, edited by D.E. Walker, Jr., 395–419. Handbook of North American Indians, Vol. 12, W. C. Sturtevant, general editor. Washington, D.C.: Smithsonian Institution.
- Steward, J. H. 1938. *Basin-Plateau Aboriginal Sociopolitical Groups*. Bureau of American Ethnology Bulletin No. 120. Salt Lake City: University of Utah Press.
- _____. 1943. Culture Element Distributions: XXIII, Northern and Gosiute Shoshoni. University of California Anthropological Records 8, no. 3. Berkeley: University of California Press.
- Stewart, O. C. 1941. *Culture Element Distributions: XIV, Northern Paiute*. University of California Anthropological Records 4, no. 3. Berkeley: University of California Press.
- _____. 1978. "The Western Shoshone of Nevada and the U.S. Government, 1863–1900." In Selected Papers from the 14th Great Basin Anthropology Conference, edited by D. R. Tuohy, 77–114. Ballena Press Publications in Archaeology, Ethnology and History No. 4. Ramona: Ballena Press Publications.
- Strack, D. 2014. "Oregon Railway & Navigation Co. (ORy&N), Oregon Railroad & Navigation Co. (ORR&N), Oregon-Washington Railroad & Navigation Co. (O-WRR&N)." *Utah Rails*. Last modified August 25, 2014. http://utahrails.net/up/orn-owrn-timeline.php.

- Strawn, M. 1965. "Appendix A: Notes on the Geology and Late Quaternary Geology of the Lake Channel Region." *Tebiwa* 8, no. 2: 21–28.
- Sudweeks, L. L. 1941. "The Raft River in Idaho History." *Pacific Northwest Quarterly* 32, no. 1: 289–305.
- Suphan, R. J. 1974. "Ethnological Report on the Umatilla, Walla Walla and Cayuse Indians Relative to Sociopolitical Organization and Land Use." In *Oregon Indians II*, edited by D. A. Horr, 58–180. Garland Series in American Indian Ethnohistory. New York: Garland Publishing.
- Swanson, E. H., Jr. 1972. *Birch Creek: Human Ecology in the Cool Desert of the Northern Rocky Mountains 9000 BC–AD 1850.* Pocatello: Idaho State University Press.
- Swanson, E. H., Jr., B. R. Butler, and R. Bonnichsen. 1964. *Birch Creek Papers No. 2. Natural and Cultural Stratigraphy in the Birch Creek Valley of Eastern Idaho*. Occasional Papers of the Idaho State University Museum No. 14. Pocatello: Idaho State University.
- Tetra Tech. 2014. Boardman to Hemingway Transmission Line Project: Reconnaissance Level Survey
 Visual Assessment of Historic Properties. Boise.
- The Oregon History Project. 2014. "Last Land Rush and Later Boom-Bust Times: Dry-Farm Homesteading." Last modified 2014. http://www.oregonhistoryproject.org/narratives/high-desert-history-southeastern-oregon/a-new-century-last-land-rush-and-later-boom-bust-times/dry-farm-homesteading/#.VuCXVvkrKUk.
- The Owyhee Avalanche. 1898. A Historical, Descriptive and Commercial Directory of Owyhee County, Idaho. Silver City: Press of the Owyhee Avalanche.
- The Public Lands Foundation. 2012. Historical Record of the Offices, Managers and Organizations of the U.S. Bureau of Land Management, Grazing Service, General Land Office and O&C Revested Lands Administration, 1934–2012. Phoenix.
- The Record-Courier. 1995. "Forest, Private Partnerships to Work at Old Lime Quarry; Sumpter Side of Elkhorns." *The Record-Courier* (Baker City), October 19.
- Thomas, D. H., L. S. A. Pendleton, and S. C. Cappannari. 1986. "Western Shoshone." In *Great Basin*, edited by W. L. d'Azevedo, 262–283. Handbook of North American Indians, Vol. 11, W. C. Sturtevant, general editor. Washington, D.C.: Smithsonian Institution.
- Treaty between the Cayuse, Umatilla, and Walla Walla Tribes, in Confederation, and the United States. 1855. Statutes of the Confederated Tribes of the Umatilla Indian Reservation. Signed: June 9, 1855. Ratified March 8, 1859. Proclaimed: April 11, 1859.
- Treaty between the United States of America and the Eastern Bands of Shoshone Indians. 1863. *Fort Bridger Treaty of 1863*. Signed: July 2, 1863. Ratified: March 7, 1864. Amendment assented: August 31, 1865. Proclaimed: June 7, 1869.
- Treaty between the United States of America and the Western Bands of Shoshone Indians. 1863.

 Treaty of Ruby Valley. Signed: October 1, 1863. Ratified: June 26, 1866. Amendment assented: June 17, 1869. Proclaimed: October 21, 1869.

- Treaty with the Eastern Band Shoshoni and Bannock. 1868. Fort Bridger Treaty of 1868. Signed: July 3, 1868. Ratified: February 26, 1869. Proclaimed: February 24, 1869.
- Treaty with the Nez Perce. 1855. Nez Perce Treaty of 1855. Signed: June 11, 1855. Ratified: March 8, 1859. Proclaimed: April 29, 1859.
- Treaty with the Nez Perce. 1863. 1863 Nez Perce Treaty. Signed: June 9, 1863. Ratified: April 17, 1867. Proclaimed: April 20, 1867.
- Treaty with the Tribes of Middle Oregon. 1855. *Treaty with the Tribes of Middle Oregon*. Signed: June 25, 1855. Ratified: April 18, 1859. Proclaimed: April 18, 1859.
- Treaty with the Yakima. 1855. *Yakima Treaty*. Signed: June 9, 1855. Ratified: March 8, 1859. Proclaimed: April 18, 1859.
- Tucker, G. J. 1940. *History of the Northern Blue Mountains*. Pendleton: USDA, USFS, Pacific Northwest Region, Umatilla National Forest.
- Unruh, J. D., Jr. 1979. *The Plains Across: The Overland Emigrants and the Trans-Mississippi West,* 1840–60. Urbana: University of Illinois Press.
- U.S. Army Chemical Materials Activity. 2012. "Umatilla, OR." Last modified September 6, 2012. http://www.cma.army.mil/umatilla.aspx.
- U.S. Congress. 1916. "The Stock-Raising Homestead Act." Chapter 9. HB 407. Approved December 29, 1916.
- _____. 1934. "The Taylor Act." Chapter 865. HB 6462. Approved June 28, 1934.
- U.S. Department of the Navy (Navy). 2015. *Military Readiness Activities at Naval Weapons Systems Training Facility Boardman: Final Environmental Impact Statement*. Silverdale. http://nwstfboardmaneis.com/DocumentsandReferences/EISDocuments/FinalEnvironmentalImpactStatement.aspx.
- U.S. Fish and Wildlife Service (USFWS). 2013. "History of McKay Creek Refuge & Dam." Last modified March 8, 2013. http://www.fws.gov/refuge/McKay_Creek/what_we_do/history.html.
- U.S. Forest Service (USFS). n.d. "Our History." Accessed March 9, 2016. http://www.fs.fed.us/learn/our-history.
- Utah Department of Transportation (UDOT). 2008. *Highway Resolutions: Route 84*. Salt Lake City. http://www.udot.utah.gov/main/uconowner.gf?n=200609181109591.
- Vale Oregon Irrigation District. 2007. "Our History." Last modified 2007. http://www.valeid.com/History.html.
- Wagner, N. S. 1949. *Marble Creek Limestone Letter Reports, Baker Area, Baker County*. Portland: State Department of Geology and Mineral Industries.
- Walker, D. E., Jr. 1967. Mutual Cross-Utilization of Economic Resources in the Plateau: An Example from Aboriginal Nez Perce Fishing Practices. Laboratory of Anthropology Report of Investigations No. 41. Pullman: Washington State University.

- Walker, D. E., Jr. 1998. "Nez Perce." In *Plateau*, edited by D. E. Walker, Jr., 420–438. Handbook of North American Indians, Vol. 12, W. C. Sturtevant, general editor. Washington, D.C.: Smithsonian Institution.
- Walker, D. E., Jr., and R. Sprague. 1998. "History Until 1846." In *Plateau*, edited by D. E. Walker, Jr., 138–148. Handbook of North American Indians, Vol. 12, W. C. Sturtevant, general editor. Washington, D.C.: Smithsonian Institution.
- Webster, G. S. 1978. "Dry Creek Rock Shelter: Cultural Chronology in the Western Snake River Plain Region of Idaho, ca. 4,150 B.P." *Tebiwa* 15.
- Wells, M. 1971. National Register of Historic Places Nomination Inventory Form for the Silver City Historic District. USDI, NPS.
- ——.1972. National Register of Historic Places Nomination Inventory Form for Goodale's Cutoff. USDI, NPS.
- Western Mining History. n.d. "Baker City Description." Accessed April 8, 2016. http://www.westernmininghistory.com/towns/oregon/baker-city.
- Wigand, P. E. 1987. "Diamond Pond, Harney County, Oregon: Vegetation History and Watertable in the Eastern Oregon Desert." *Great Basin Naturalist* 47, no. 3: 427–458.
- Wilkerson, L. R. 2013. *American Trails Revisited: Following the Footsteps of the Western Pioneers*. New York: iUniverse, Inc.
- Willig, J. A. 1988. "Early Human Occupation and Lakeside Settlement Pattern in the Dietz Sub-basin of Alkali Lake, Oregon." In Early Human Occupation in Far Western North America: The Clovis-Archaic Interface, edited by J. A. Willig, C. M. Aikens, and J. L Fagan, 417–482. Nevada State Museum Anthropological Papers No. 21. Pocatello: Idaho State University Museum of Natural History, Idaho State University.
- Winnemucca, S. 1883. *Life Among the Piutes: Their Wrongs and Claims*, edited by H. Mann. New York: G. P. Putnam's Sons.
- Workers of the Writers' Program of the Work Projects Administration in the State of Oregon. 1940. *Oregon: End of the Trail.* Portland: Binfords & Mort.
- Yohe, R. M., II, and J. C. Woods. 2002. *The First Idahoans: A Paleoindian Context for Idaho*. Boise: ISHS.

3.2.14 NATIVE AMERICAN CONCERNS

- Advisory Council on Historic Preservation (ACHP). 2008. Consultation with Indian Tribes in the Section 106 Review Process: A Handbook, Washington, D.C.
- Confederated Tribes of the Umatilla Indian Reservation (CTUIR). 2016. Statutes of the Confederated Tribes of the Umatilla Indian Reservation as amended through Resolution 16-003. Historic Preservation Code.
- Parker, P. L., and T. F. King. 1998. *Guidelines for Evaluating and Documenting Traditional Cultural Properties*. National Register Bulletin No. 38. Washington, D.C.: USDI, NPS.

U.S. Department of the Navy (Navy). 2015. *Military Readiness Activities at Naval Weapons Systems Training Facility Boardman: Final Environmental Impact Statement*. Silverdale. http://nwstfboardmaneis.com/DocumentsandReferences/EISDocuments/FinalEnvironmentalImpactStatement.aspx.

3.2.15 NATIONAL HISTORIC TRAILS

- Beckham, S. D. 1991. *In Their Own Words: Diaries and Reminiscences of the Oregon Trail in Oregon, Vol. 1.* Oregon Trail Coordinating Council.
- Bureau of Land Management (BLM). 1984. BLM Handbook 8400: Visual Resource Management.

 Washington, D.C.

 http://www.blm.gov/style/medialib/blm/wo/Information_Resources_Management/policy/blm_man
 ual.Par.34032.File.dat/8400.pdf.

 ______. 1986a. Oregon/Mormon Pioneer National Historic Trails: Management and Use Plan Update.

 Washington, D.C.

 _____. 1989. Baker Resource Management Plan: Record of Decision, Rangeland Program Summary.

 Baker City: Vale District Office, Baker Resource Area.

 http://www.blm.gov/or/plans/files/Baker_RMP.pdf.
- _____. 1999. Owyhee Resource Management Plan. Boise: Lower Snake River District, Boise Field Office. https://eplanning.blm.gov/epl-front
 - office/projects/lup/35607/41983/44484/Owyhee RMP ROD 1999.pdf.
- _____. 2002. Southeastern Oregon Resource Management Plan and Record of Decision.

BLM/OR/WA/GI-03/020+1792. Vale: Vale District Office.

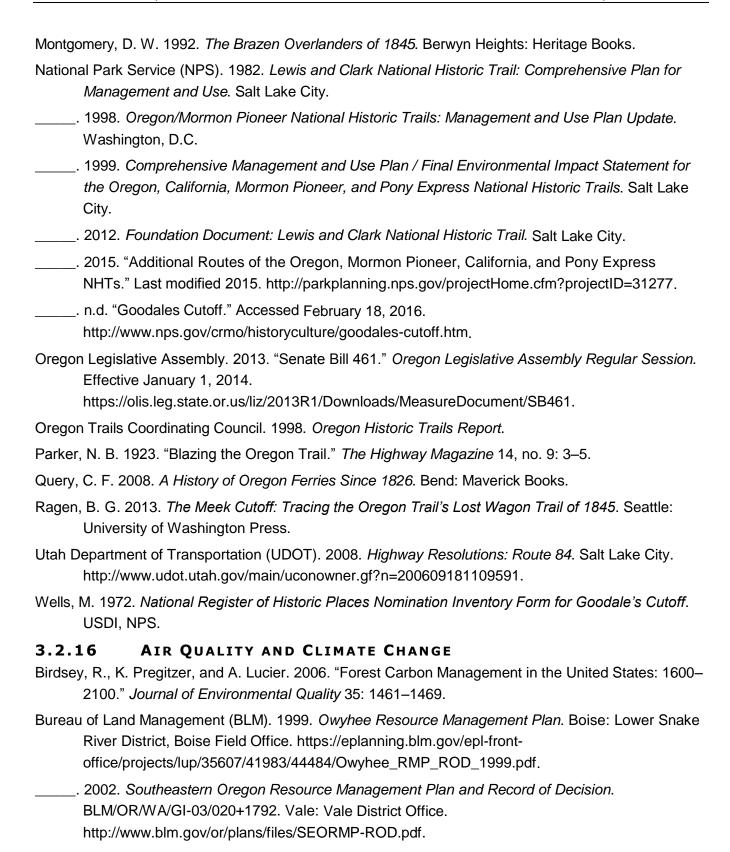
http://www.blm.gov/or/plans/files/SEORMP-ROD.pdf.

- _____. 2004. "Preserve America" Report: Executive Order No. 13287. Cultural Resources Management Program.
 - http://www.blm.gov/style/medialib/blm/wo/Planning_and_Renewable_Resources/coop_agencies /cr_publications.Par.2060.File.dat/EO13287_LO_res.pdf.
- _____. 2012. Manual 6280: Management of National Scenic and Historic Trails and Trails under Study or Recommended as Suitable for Congressional Designation. Washington, D.C.
 - http://www.blm.gov/style/medialib/blm/wo/Information_Resources_Management/policy/blm_manual.Par.1039.File.dat/M6280%20NSHT%20Management_Final_091212%20(2).pdf.
- BLM and Office of the Solicitor. 2001. *The Federal Land Policy and Management Act of 1976, as amended.* Washington, D.C. http://www.blm.gov/flpma/FLPMA.pdf.
- Clark, K., and L. Tiller. 1966. Terrible Trail: The Meek Cutoff, 1845. Caldwell: Caxton Printers.
- Dary, D. 2004. The Oregon Trail: An American Saga. New York: Oxford.
- Dielman, G. 1999. "Slough House Stage Stop." *Baker County Library District*. Last modified November. 1999. http://www.bakerlib.org/files/archive/dielman-essays/Slough%20House%20Stage%20Stop.pdf.

- Dielman, G. 2013. "The Lone Pine of the Oregon Trail: Where Was It?" *Baker County Library District*. Last modified March 2013. http://www.bakerlib.org/files/archive/dielmanessays/Lonepine%20Oregon%20Trail.pdf.
- Federal Highway Administration (FHWA). 2015. "Highway History: What is the Longest Road in the United States?" *FHWA*. Last modified November 18, 2015. https://www.fhwa.dot.gov/infrastructure/longest.cfm.
- Hambleton, J. H., and T. J. Hambleton. 2014. *Wood, Water & Grass: Meek Cutoff of 1845*. Caldwell: Caxton Press.
- Hartmans, D, S. Donovan, and J. Patterson. 2001. *National Register of Historic Places Nomination Inventory Form for the La Grande Commercial Historic District*. USDI, NPS.
- Hutchinson, D. J., and L. R. Jones, eds. 1993. *Emigrant Trails of Southern Idaho: Adventures in the Past Idaho Cultural Resources Series, Number 1.* USDI, BLM, and ISHS.
- Idaho State Historical Society (ISHS). 1972. *Goodale's Cutoff*. Idaho State Historical Society Reference Series No. 51. Boise. http://history.idaho.gov/sites/default/files/uploads/reference-series/0051.pdf.
- 1982a. Olds Ferry. Idaho State Historical Society Reference Series No. 758. Boise. http://www.history.idaho.gov/sites/default/files/uploads/reference-series/0758.pdf.
 1982b. Snake River Ferries. Idaho State Historical Society Reference Series No. 54. Boise. http://www.history.idaho.gov/sites/default/files/uploads/reference-series/0054.pdf.
- ISHS. 1994. Goodale's Cutoff from Boise Valley to Powder River. Idaho State Historical Society Reference Series No. 1048. Boise.
 - http://www.history.idaho.gov/sites/default/files/uploads/reference-series/1048.pdf.
- _____. 1995. Goodale's Cutoff North of Timmerman's Hill. Idaho State Historical Society Reference Series No. 1071. Boise. http://www.history.idaho.gov/sites/default/files/uploads/reference-series/1071.pdf.
- Jackman, E. R., and J. Scharff. 1996. *Steens Mountains in Oregon's High Desert Country*. Caldwell: Caxton Printers.
- Lang, W. L. 2016. "Oregon Trail." *The Oregon Encyclopedia*. Last modified 2016. http://www.oregonencyclopedia.org/articles/oregon_trail/#.VwKkLvkrKUI.
- Legislature of the State of Idaho. 2014. "Senate Bill 1227." *State of Idaho Transportation Committee*. Effective August 1, 2014. https://legislature.idaho.gov/legislation/2014/S1227.pdf.
- Lissandrello, S. 1976. *National Register of Historic Places Nomination Inventory Form for the Oregon Trail Ruts*. USDI, NPS.
- McGill, J. 2006a. "Jeffrey-Goodale Cutoff & McTucker Road Distinctions." *Trail Dust* 19, no. 8.

 ______. 2006b. "Goodale's Cutoff Remnants Stretch Across Oregon!" *Trail Dust* 19, no. 6.

 ______. 2006c. "1st Zigzag Road Trip Rewarding!" *Trail Dust* 19, no. 4.



- BLM. 2011a. Revised Scoping Report: Boardman to Hemingway 500kV Transmission Line Project
 Environmental Impact Statement. Salt Lake City: Logan Simpson Design.
 http://www.boardmantohemingway.com/documents/b2hrevscopingreport.pdf.

 2011b. Baker Field Office: Draft Resource Management Plan and Environmental Impact
 Statement. 3 vols. Baker City: Vale District Office, Baker Resource Area.
 http://www.blm.gov/or/districts/vale/plans/bakerrmp/draftrmp.php.

 California Air Resources Board. 2006. "EMFAC2007. Version 2.30." California Air Resources Board,
- California Air Resources Board. 2006. "EMFAC2007. Version 2.30." California Air Resources Board, California Environmental Protection Agency. http://www.arb.ca.gov/emfac/.
- California Climate Action Registry. 2009a. California Climate Action Registry: General Reporting

 Protocol. Reporting Entity-Wide Greenhouse Gas Emissions, Version 3.1. Los Angeles.

 http://sfenvironment.org/sites/default/files/fliers/files/ccar_grp_3-1_january2009_sfe-web.pdf.

 _____. 2009b. Power Generation/Electric Utility Reporting Protocol, Version 1.1. Los Angeles.

http://www.climateregistry.org/tools/protocols/industry-specific-protocols/power-utility.html.

- Climate Impacts Group. 2010. *About Pacific Northwest Climate: Climate Change*. University of Washington.
- Council on Environmental Quality (CEQ). 2010. *Draft NEPA Guidance on Consideration of the Effects of Climate Change and Greenhouse Gas Emissions*. Washington, D.C.
- Dello, K. D., and P. W. Mote, eds. 2010. *Oregon Climate Assessment Report*. Corvallis: Oregon Climate Change Research Institute, College of Oceanic and Atmospheric Sciences, Oregon State University. http://occri.net/wp-content/uploads/2011/03/exec_summaryOCAR.pdf.
- Denman, K. L., G. Brasseur, A. Chidthaisong, P. Ciais, P. M. Cox, R. E. Dickinson, D. Hauglustaine, et al. 2007. "Couplings between Changes in the Climate System and Biogeochemistry." In Climate Change 2007: The Physical Science Basis. Contribution of Working Group I to the Fourth Assessment Report of the Intergovernmental Panel on Climate Change, edited by S. Solomon, D. Qin, M. Manning, Z. Chen, M. Marquis, K. B. Averyt, M.Tignor, et al., 500–587. Cambridge: Cambridge University Press.
- Environmental Protection Agency (EPA). 1992. Compilation of Air Pollution Emissions Factors.
 Publication AP-42. Washington, D.C.
 ______. 2007. Inventory of U.S. Greenhouse Gas Emissions and Sinks: 1990–2005. Washington, D.C.
 ______. 2015. "Overview of the Clean Air Act and Air Pollution." Last modified November 17, 2015. https://www.epa.gov/clean-air-act-overview.
- Hegerl, G., F. Zwiers, P. Braconnot, N. Gillet, Y. Luo, J. Marengo, N. Nicholls, et al. 2007.
 "Understanding and Attributing Climate Change." In *Climate Change 2007: The Physical Science Basis. Contribution of Working Group I to the Fourth Assessment Report of the Intergovernmental Panel on Climate Change*, edited by S. Solomon, S. Qin, M. Manning, Z. Chen, M. Marquis, K. B. Averyt, M. Tignor, et al., 663–745. Cambridge: Cambridge University Press.

- Idaho Power Company. 2011. Revised Plan of Development: Boardman to Hemingway Transmission Line Project (November). Boise.
- Intergovernmental Panel on Climate Change. 2001. *Climate Change 2001: Synthesis Report. Summary for Policy Makers.*
- National Academy of Sciences. 2001. *Climate Change Science: An Analysis of Some Key Questions*. Washington, D.C.: Committee on the Science of Climate Change, Division on Earth and Life Sciences.
- Ryan, M. G., and S. R. Archer. 2008. "Land Resources: Forests and Arid Lands." In *The Effects of Climate Change on Agriculture, Land Resources, Water Resources, and Biodiversity in the United States*, edited by U.S. Climate Change Science Program, 75–120. Washington, D.C.: U.S. Climate Change Science Program. http://www.usda.gov/oce/climate_change/SAP4_3/CCSPFinalReport.pdf.
- U.S. Forest Service (USFS). 1990. Land and Resource Management Plan: Wallowa-Whitman National Forest. Baker City: Pacific Northwest Region, Wallowa-Whitman National Forest. http://www.fs.usda.gov/Internet/FSE_DOCUMENTS/stelprdb5260139.pdf.
- U.S. Global Change Research Program. 2009. *Global Climate Change Impacts in the United States*. Cambridge: Cambridge University Press.
- Western Regional Climate Center. n.d.a. "Climate of Oregon." Western Regional Climate Center. Accessed April 2011. http://www.wrcc.dri.edu/narratives/OREGON.htm.
- . n.d.b. "Climate of Idaho" Western Regional Climate Center. Accessed April 2011. http://www.wrcc.dri.edu/narratives/IDAHO.htm.
- World Resources Institute. 2014. "Climate Analysis Indicators Tool (CAIT) 2.0." World Resources Institute. http://cait2.wri.org.

3.2.17 SOCIOECONOMIC AND ENVIRONMENTAL JUSTICE

- Allison, S. 2011. Administrative assistant Adrian School District, personal communication with Tetra Tech, April 26, 2011.
- American Sociological Association (ASA). 2005. *Race, Ethnicity, and the American Labor Market:*What's at Work? Washington, D.C.

 http://www.asanet.org/images/research/docs/pdf/RaceEthnicity_LaborMarket.pdf.
- Battistich V., D. Solomon, D. Kim, M. Watson, and E. Schaps. 1995. "Schools as Communities, Poverty Levels of Student Populations, and Students' Attitudes, Motives, and Performance: A Multilevel Analysis." *American Educational Research Journal* 32, no. 3: 627–658.
- Bentz, A. 2011. Malheur County sheriff, personal communication with Tetra Tech, April 26, 2011.
- Blanc, L. 2011. Director of communication Saint Anthony Hospital, personal communication with Tetra Tech, April 25, 2011.
- Booth, K. J., and W. Caan. 2005. "Poverty and Mental Health." BMJ 330: 307.

- Bureau of Land Management (BLM). 2005. *H-1601-1, Land Use Planning Handbook*. Washington, D.C. http://www.blm.gov/wo/st/en/info/regulations/Instruction_Memos_and_Bulletins/blm_handbooks. html.
- _____. 2014. Draft Environmental Impact Statement and Land Use Plan Amendments for the Boardman to Hemingway Transmission Line Project. Vale.
- Burrows, M. 2011. Morrow School District superintendent, personal communication with Tetra Tech, April 26, 2011.
- Carter, B. 2011. Secretary of treasury Marsing Rural Fire Protection District, personal communication with Tetra Tech, April 26, 2011.
- Chalmers, J. A. 2012a. *High Voltage Transmission Lines and Montana Real Estate Values, Final Report.*Billings: Chalmers & Associates, LLC. http://blog.northernpass.us/wp-content/uploads/2012/05/ChalmersAssoc_HVTL-REL-FinalRpt-web-version.pdf.
- _____. 2012b. "High-Voltage Transmission Lines and Rural, Western Real Estate Values." *The Appraisal Journal* Winter 2012: 1–16. http://www.northwesternenergy.com/docs/default-source/documents/electrictransmission/highvoltagevalues.pdf.
- _____. 2012c. "Transmission Line Impacts on Rural Property Values." *Right of Way* May/June 2012: 32–36. https://www.irwaonline.org/eweb/upload/web_mayjune12_Transmission.pdf.
- Chung, I. J. 2004. "A Conceptual Framework for Understanding the Relationship Between Poverty and Antisocial Behavior: Focusing on Psychosocial Mediating Mechanisms." *The Journal of Primary Prevention* 24, no. 3: 375–400.
- Clark, D., and W. Hunter. 1992. "The Impact of Economic Opportunity, Amenities and Fiscal Factors on Age-Specific Migration Rates." *Journal of Regional Science* 32, no. 3: 349–365.
- Clark, W. A., and S. Davies. 1990. "Elderly Mobility and Mobility Outcomes: Households in Later Stages of the Life Course." *Research on Aging* 12: 430–462.
- Confederated Tribes of the Umatilla Indian Reservation (CTUIR). n.d. "About Us." Accessed February 18, 2016. http://ctuir.org/about-us.
- Conway, K. S., and A. J. Houtenville. 1998. "Do the Elderly 'Vote with their Feet?" *Public Choice* 97, no. 4: 663–685.
- Dean Runyan Associates. 2015. *Oregon Travel Impacts 1992–2015p.* Prepared for the Oregon Tourism Commission. Portland. http://www.deanrunyan.com/doc_library/ORImp.pdf.
- Diehl, G. 2011. Criminal Division commander Umatilla County Sheriff's Department, personal communication with Tetra Tech, May 5, 2011.
- Enright, J. 2011. Assistant fire chief Echo Rural Fire Department, personal communication with Tetra Tech, April 26, 2011.

- Environmental Protection Agency (EPA). 1998. Final Guidance for Incorporating Environmental Justice Concerns in EPA's NEPA Compliance Analyses. Washington, D.C. https://www.epa.gov/sites/production/files/2015-04/documents/ej-guidance-nepa-compliance-analyses.pdf.
- _____. 2016. "Environmental Justice." https://www.epa.gov/environmentaljustice.
- Farrington, D. P. 1995. "The Twelfth Jack Tizard Memorial Lecture. The Development of Offending and Antisocial Behaviour from Childhood: Key Findings from the Cambridge Study in Delinquent Development." *Journal of Child Psychology and Psychiatry* 36, no. 6: 929–964.
- Freese, B. 2011. General manager Baker Sanitary Landfill, personal communication with Tetra Tech, May 3, 2011.
- Geedes, C. 2011. Environmental health director Lytle Boulevard Landfill, personal communication with Tetra Tech, April 26, 2011.
- Global Insight and D. K. Shifflet & Associates (Global Insight). 2005. *The Economic Impact of Travel and Tourism in Idaho: A Comprehensive Analysis*. Prepared for the State of Idaho, Division of Tourism Development. Boise: Global Insight.

 https://labor.idaho.gov/publications/tourism_economic_impact_2005.pdf.
- Grande Ronde Hospital and Clinics. 2011. "Life Flight Network Partners with Grande Ronde Hospital; Works with AirLink for Seamless Transition of Transport Services for Northeast Oregon (press release)." *Grande Ronde Hospital and Clinics*. Accessed October 5, 2016. https://granderonde.netreturns.biz/newsreleases/Article_Detail.aspx?id=cbee1600-38b7-497f-99da-12d3c426eeff#.V UxTPArKM8.
- Haan, M., G. A. Kaplan, and T. Camacho. 1987. "Poverty and Health: Prospective Evidence from the Alameda County Study." *American Journal of Epidemiology* 125, no. 6: 989–998.
- Harper, B. 2011. Fire chief Keating Rural Fire District, personal communication with Tetra Tech, April 19, 2011.
- Hoagland, K. 2011. Chief deputy Owyhee County Sheriff's Department, personal communication with Tetra Tech, April 18, 2011.
- Hogg, N. 2011. Business director Melba Joint School District, personal communication with Tetra Tech, May 5, 2011.
- Hopson, L. M., and E. Lee. 2011. "Mitigating the Effect of Family Poverty on Academic and Behavioral Outcomes: The Role of School Climate in Middle and High School." *Children and Youth Services Review* 33, no. 11: 2221–2229.
- Houde, G. 2012. Senior research analyst Idaho Tax Commission, personal communication with Tetra Tech, August 1, 2012.
- Inuit Circumpolar Conference. 1992. *Principles and Elements for a Comprehensive Arctic Policy*. Montreal: Centre for Northern Studies and Research, McGill University.

- Idaho Power Company. 2011. Revised Plan of Development: Boardman to Hemingway Transmission Line Project (November). Boise.
- Idaho State Tax Commission. 2003. *An Educational Guide to Operating Property in the State of Idaho*. Boise.
- _____. 2010. 2010 Annual Report. Boise. http://tax.idaho.gov/reports/EPB00033_11-19-2010.pdf.
- _____. 2012a. County Value and Property Tax Data for 2011. Unpublished data provided by G. Houde Senior Research Analyst.
- _____. 2012b. Sales, Use, and Travel and Convention Tax Revenues for Fiscal Year Ending June 2011. Unpublished data provided by S. Cohen Tax Policy Specialist.
- _____. 2012c. 2011 Annual Report. Boise. http://tax.idaho.gov/reports/EPB00033_11-30-2011.pdf.
- _____. 2013. 2012 Property Tax Summary Report by County. Boise.
- Jackson, T. O., and J. Pitts. 2010. "The Effects of Electric Transmission Lines on Property Values: A Literature Review." *Journal of Real Estate Literature* 18, no. 2: 239–259.
- Johnson, D. 2011. Firefighter-EMT Union Emergency Services-Fire Department, personal communication with Tetra Tech, April 26, 2011.
- Kandel, W. 2008. Profile of Hired Farmworkers: A 2008 Update. Economic Research Report No. 60. Washington, D.C.: Economic Research Service, USDA. http://www.ers.usda.gov/media/205619/err60_1_.pdf.
- Kline, J. D. 2006. Defining an Economics Research Program to Describe and Evaluate Ecosystem Services. General Technical Report. General Technical Report No. PNW-GTR-700. Portland: USDA, USFS. http://www.arlis.org/docs/vol1/82144288.pdf.
- Knapp, T. A., and P. E. Graves. 1989. "On the Role of Amenities in Models of Migration and Regional Development." *Journal of Regional Science* 29, no. 1: 71–87.
- Kuokkanen, R. 2011. "Indigenous Economies, Theories of Subsistence, and Women: Exploring the Social Economy Model for Indigenous Governance." *American Indian Quarterly* 35, no. 2: 215–240.
- Large, D. 2011. Finley Buttes Landfill representative, personal communication with Tetra Tech, April 26, 2011.
- Lewis, D., G. L. Hunt, and A. J. Plantinga. 2002. "Public Conservation Land and Employment Growth in the Northern Forest Region." *Land Economics* 78, no. 2: 245–259.
- Lowry, M. 2011. Marsing Joint School District secretary, personal communication with Tetra Tech, April 14, 2011.
- Martin, S. 2011. Fire chief North Powder Rural Fire Department, personal communication with Tetra Tech, May 25, 2011.
- McCowan, K. 2011. Medical staff coordinator Grande Ronde Hospital, personal communication with Tetra Tech, April 21, 2011.

- McGranahan, D. A. 1999. *Natural Amenities Drive Rural Population Change*. Agricultural Economic Report No. 781. Washington, D.C.: Food and Rural Economics Division, Economic Research Service, USDA.
- Milburn, E. 2011. Huntington School District superintendent, personal communication with Tetra Tech, April 14, 2011.
- Minnesota IMPLAN Group. 2014. "IMPLAN 3.0." *IMPAN Group, LLC*. Last modified 2014. www.implan.com.
- Morgan, V. 2011. Fire chief Rural Fire Protection District, personal communication with Tetra Tech, April 26, 2011.
- Mueser, P. R., and P. E. Graves. 1995. "Examining the Role of Economic Opportunity and Amenities in Explaining Population Redistribution." *Journal of Urban Economics* 37, no. 2: 176–200.
- Nunn, K. 2011. Business director Vale School District, personal communication with Tetra Tech, April 14, 2011.
- Oregon Department of Forestry. 2015. Timber Harvest by Ownership and County. Salem.
- Oregon Department of Revenue. 2015. Oregon's State Lodging Tax: Program Description, Revenue, and Characteristics of Taxpayers, Calendar Years 2005–2015. Salem.
- _____. 2016. Oregon Property Tax Statistics: Fiscal Year 2014–15. Salem.
- Oregon Secretary of State. n.d.a. "Oregon Historical County Records Guide: Baker County History." Accessed May 23, 2016.
 - http://arcweb.sos.state.or.us/pages/records/local/county/baker/hist.html.
- _____. n.d.b. "Oregon Historical County Records Guide: Malheur County History." Accessed May 23, 2016. http://arcweb.sos.state.or.us/pages/records/local/county/malheur/hist.html.
- Oregon Secretary of State. n.d.c. "Oregon Historical County Records Guide: Morrow County History." Accessed May 23, 2016.
 - http://arcweb.sos.state.or.us/pages/records/local/county/morrow/hist.html.
- _____. n.d.d. "Oregon Historical County Records Guide: Umatilla County History." Accessed May 23, 2016. http://arcweb.sos.state.or.us/pages/records/local/county/umatilla/hist.html.
- Owyhee County. n.d. "Owyhee County, A Bit of History." Accessed May 23, 2016.
- http://owyheecounty.net/community/.
- Pack, A. 2012. Tax policy specialist Idaho State Tax Commission, personal communication with Tetra Tech, October 19, 2012.
- Panike, C. 2011. Business director La Grande School District, personal communication with Tetra Tech, April 14, 2011.
- Patterson, E. B. 1991. "Poverty, Income Inequality, and Community Crime Rates." *Criminology* 29, no. 4: 755–776.

- Payton, V. 2011. Fire captain Baker Rural Fire Protection District, personal communication with Tetra Tech, April 19, 2011.
- Pendleton Round Up. n.d. "History." *Pendleton Round Up.* Accessed May 23, 2016. http://www.pendletonroundup.com/p/about/147.
- Pitts, J., and T. O. Jackson. 2007. "Power Lines and Property Values Revisited." *The Appraisal Journal*, Fall. http://www.real-analytics.com/TAJFall07p.323-325.pdf.
- Rogelstad, M. 2011. Fire chief Boardman Rural Fire Protection District, personal communication with Tetra Tech, April 26, 2011.
- Rvparking.com. n.d. "Find an RV Park that's Right for You." *Rvparking.com*. Accessed May 23, 2016. http://www.rvparking.com.
- Ryan, T. 2012. Director of emergency services and transportation Saint Alphonsus Regional Medical Center, personal communication with Tetra Tech, January 30, 2012.
- Schmidt, T. 2011. Office manager Clay Peak Landfill, personal communication with Tetra Tech, April 26, 2011.
- Seesholtz, D., Wickwar, D., and Russell, J. 2004. *Social Economic Profile: Technical Guide*. Washington, D.C.: USDA, USFS. http://www.fs.fed.us/research/publications/gtr/gtr_wo74.pdf.
- Serow, W. J., III, and W. J. Haas. 2002. "The Baby Boom, Amenity Retirement Migration, and Retirement Communities: Will the Golden Age of Retirement Continue?" *Research on Aging* 24, no. 1: 150–164.
- Skerjanec, T. 2011. Deputy fire management officer BLM Fire Management Office, personal communication with Tetra Tech, April 27, 2011.
- Smith Travel Research. 2009. Hotel and Motel Data for Idaho and Oregon. Hendersonville.
- _____. 2011. Hotel and Motel Data for Oregon. Hendersonville: Smith Travel Research.
- Southwick, M. 2011. Baker County Sheriff, personal communication with Tetra Tech, May 5, 2011.
- Stalk, C. 2011. Pilot Rock School District secretary, personal communication with Tetra Tech, April 18, 2011.
- TravelOregon.com. 2009a. Oregon Tourism and Hospitality Indicators Report: Issue 5. http://industry.traveloregon.com/.______. 2009b. Oregon Travel and Hospitality Indicators Report: Issue 7.
- _____. n.d. "Places to Stay." Accessed May 23, 2016. http://traveloregon.com/places-to-stay/.
- Treyz, G. I., D. S. Rickman, G. L. Hunt, and M. J. Greenwood. 1993. "The Dynamics of U.S. Internal Migration." The Review of Economics and Statistics 75, no. 2: 209–214.
- U.S. Bureau of Economic Analysis (BEA). 2014. Tables CA05N and CA35. Washington, D.C.: Regional Economic Information System.
- ____. 2015. Table CA25N. Washington, D.C.: Regional Economic Accounts.

http://industry.traveloregon.com/.

- U.S. Bureau of Labor Statistics (BLS). 2015. Local Area Unemployment 1994–2014. Washington, D.C. http://www.bls.gov/lau.
- U.S. Census Bureau. 2009. B09005 Household Type for Children under 18 Years in Households and B11011 Household Type. 2008 American Community Survey 1-Year Estimates. Washington, D.C.
- _____. 2010. P001 Population. Census 1990 Summary Tape File 1 (STF 1) 100-Percent Data. Washington, D.C.
- _____. 2012a. QT-H1 General Housing Characteristics: 2010. Census Summary File 1: Tables H3, H4, H5, and HCT1. Washington, D.C.
- _____. 2012b. Table 1: 2010 Poverty and Median Income Estimates Counties. Small Area Estimates Branch. Washington, D.C.
- _____. 2013. American Community Survey 5-Year Data (2009-2013). Washington, D.C.
- _____. 2014. American Community Survey Data. Washington, D.C.
- _____. 2015. American Community Survey Data, Washington, D.C.
- U.S. Department of Agriculture (USDA). 2004. *Timber Resource Statistics for Oregon*. Resource Bulletin No. PNW-RB-242. Portland: Pacific Northwest Research Station.
- _____. 2012. 2012 Census of Agriculture. Washington, D.C.: National Agricultural Statistics Service. http://www.agcensus.usda.gov/index.asp.
- U.S. Forest Service (USFS). 1998. Economic and Social Conditions of Communities: Economic and Social Characteristics of Interior Columbia Basin Communities and an Estimation of Effects on Communities from the Alternatives of the Eastside and Upper Columbia River Basin Draft Environmental Impact Statement. Portland: Pacific Northwest Research Station.
- U.S. Geological Survey (USGS). 2012. "Gap Analysis Program. Protected Areas Database of the United States (PAD-US) version 1.3." Last modified 2012. http://gapanalysis.usgs.gov/padus/data/metadata/.
- U.S. Travel Association. 2009. *The Impact of Travel on State Economies: 2009 Research Report.*Washington, D.C.
- Vachek, P. 2011. Chief financial officer Saint Alphonsus Medical Center, personal communication with Tetra Tech, April 20, 2011.
- VisitIdaho.org. n.d. "Places to Stay." Accessed May 23, 2016. http://www.visitidaho.org/places-to-stay/.
- Warner, S. 2011. Oregon Fire Marshal., personal Communication between John Crookston (Tetra Tech) and Stacy Warner (Assistant Chief Deputy), May 3, 2011.
- Webb, R. 2011. Fire chief Adrian Rural Fire Protection District, personal communication with Tetra Tech, April 20, 2011.
- Wegener, W. 2011. Baker School District superintendent, personal communication with Tetra Tech, April 14, 2011.

- Williams, K. R. 1984. "Economic Sources of Homicide: Reestimating the Effects of Poverty and Inequality." *American Sociological Review* 49, no. 2: 283–289.
- Wood, M. 2011. Union School District superintendent, personal communication with Tetra Tech, April 18, 2011.
- Wooldridge, L. 2011. Fire chief La Grande Rural Fire Protection District, personal communication with Tetra Tech, April 27, 2011.

3.2.18 PUBLIC HEALTH AND SAFETY

- Algers, B., and K. Hennichs. 1985. "The Effect of Exposure to 400-kV Transmission Lines on the Fertility of Cows: A Retrospective Cohort Study." *Preventive Veterinary Medicine* 3: 351–361.
- Algers, B., and J. Hultgren. 1987. "Effects of Long-Term Exposure to a 400-kV, 50-Hz Transmission Line on Estrous and Fertility in Cows." *Preventive Veterinary Medicine* 5: 21–36.
- American Conference of Governmental Industrial Hygienists (ACGIH). 2001. *Documentation of the Threshold Limit Values and Biological Exposure Indices*. 7th ed. Publication No. 0100. Cincinnati: ACGIH.
- Angell, R. F., M. R. Schott, R. J. Raleigh, T. D. Bracken, S. S. Sussman, G. B. Rauch, and J. M. Silva. 1990. "Effects of a High-Voltage Direct Current Transmission Line on Beef Cattle Production." *Bioelectromagnetics* 11, no. 4: 273–282.
- Bindokas, V. P., J. R. Gauger, and B. Greenberg. 1988a. "Exposure Scheme Separates Effects of Electric Shock and Electric Field for Honey Bees, *Apis mellifera*, L." *Bio-electromagnetics* 9: 275–284.
- ______. 1988b. "Mechanism of Biological Effects Observed in Honey Bees (*Apis mellifera*, L.) Hived Under Extra-High-Voltage Transmission Lines: Implications Derived from Bee Exposure to Simulated Intense Electric Fields and Shocks." *Bioelectromagnetics* 9: 285–301.
- Bindokas, V. P., J. R. Gauger, and B. Greenberg. 1989. "Laboratory Investigations of the Electrical Characteristics of Honey Bees and Their Exposure to Intense Electric Fields." *Bioelectromagnetics* 10:1–12.
- Bolt, Beranek, and Newman, Inc. 1977. *Power Plant Construction Noise Guide*. Report No. 3321. Prepared for the Empire State Electric Energy Research Corporation. Cambridge: Bolt, Beranek, and Newman, Inc.
- Bonneville Power Administration (BPA). 2016. "Appendix G: Research on Extremely Low Frequency Electric and Magnetic Fields and Health." In *I-5 Corridor Reinforcement Project Final Environmental Impact Statement*. Portland: https://www.bpa.gov/Projects/Projects/I-5/eis/Appendix%20G%20Research%20on%20Extremely%20Low%20Frequency%20Electric%2 0and%20Magnetic%20Fields%20and%20Health_FEIS.pdf.
- Burchard, J. F., D. H. Nguyen, and E. Block. 1998. "Effects of Electric and Magnetic Fields on Nocturnal Melatonin Concentrations in Dairy Cows." *Journal of Dairy Science* 81, no. 3: 722–727.

- Burchard, J. F., D. H. Nguyen, H. G. Monardes, and D. Petitclerc. 2004. "Lack of Effect of 10 kV/m 60 Hz Electric Field Exposure on Pregnant Dairy Heifer Hormones." *Bioelectromagnetics* 25: 308–312.
- Chalmers, J. A. 1967. Atmospheric Electricity. 2nd ed. New York: Pergamon Press.
- Dalziel, C. F., and T. H. Mansfield. 1950. "Effect of Frequency on Perception Currents." *Transactions of the American Institute of Electrical Engineers* 69, no. 2: 1162–1168. http://ieeexplore.ieee.org/xpl/articleDetails.jsp?reload=true&arnumber=5060274.
- Electric Power Research Institute (EPRI). 1982. *Transmission Line Reference Book: 345 kV and Above*. 2nd ed. Palo Alto.
- Environmental Protection Agency (EPA). 1974. Information on Levels of Environmental Noise Requisite to Protect Public Health and Welfare with an Adequate Margin of Safety. Office of Noise Abatement and Control.
- European Health Risk Assessment Network on Electromagnetic Fields Exposure (EFHRAN). 2010.

 Risk Analysis of Human Exposure to Electromagnetic Fields. Milan.

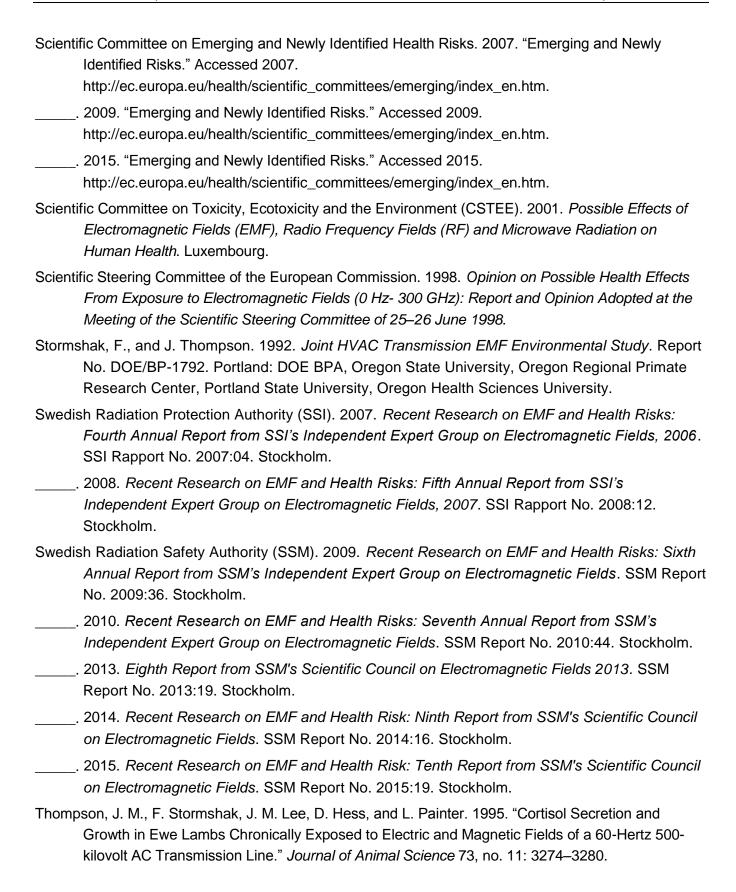
 http://efhran.polimi.it/docs/EFHRAN_D2_final.pdf.
- _____. 2012. Risk Analysis of Human Exposure to Electromagnetic Fields (revised). Milan. http://efhran.polimi.it/docs/D2_Finalversion_oct2012.pdf.
- Federal Communications Commission (FCC). 2016. "Electronic Code of Federal Regulations." Last modified May 25, 2016. http://www.ecfr.gov/cgi-bin/text-idx?tpl=/ecfrbrowse/Title47/47tab_02.tpl.
- Federal Highway Administration (FHWA). 2006. *Construction Noise Handbook*. FHWA-HEP-06-015. Washington, D.C. http://www.fhwa.dot.gov/environment/noise/construction_noise/handbook/index.cfm.
- Gilmore, J. S., D. Hammond, K. D. Moore, J. Johnson, and D. C. Coddington.1982. *Socioeconomic Impacts of Power Plants*. Prepared for the Electric Power Research Institute. Denver: Denver Research Institute.
- Goodwin, J. G. 1975. *Big Game Movement Near a 500-kV Transmission Line in Northern Idaho*. Portland: Western Interstate Commission for Higher Education and BPA.
- Greenberg, B., V. P. Bindokas, and J. R. Gauger. 1981. "Biological Effects of a 765-kV Transmission Line: Exposures and Thresholds in Honeybee Colonies." *Bioelectromagnetics* 2: 315–328.
- Health Council of the Netherlands. 2001. *ELF Electromagnetic Fields Committee. Electromagnetic Fields: Annual Update 2001*. Publication No. 2001/14. The Hague.
- _____. 2004. ELF Electromagnetic Fields Committee. Electromagnetic Fields: Annual Update 2003. Publication No. 2004/1. The Hague.
- _____. 2005. ELF Electromagnetic Fields Committee. Electromagnetic Fields: Annual Update 2005. Publication No. 2005/14. The Hague.
- _____. 2007. ELF Electromagnetic Fields Committee. Electromagnetic Fields: Annual Update 2006. Publication No. 2007/06. The Hague.

- Health Council of the Netherlands. 2009. *ELF Electromagnetic Fields Committee. Electromagnetic Fields: Annual Update 2008*. Publication No. 2009/02. The Hague.
- Health Protection Agency. 2006. Power Frequency Electromagnetic Fields, Melatonin and the Risk of Breast Cancer: Report of an Independent Advisory Group on Non-Ionizing Radiation. Doc HPA. Series B: Radiation, Chemical and Environmental Hazards. RCE-1.
- Hodges, T. K., C. A. Mitchell, and G. Heydt. 1975. *Effect of Electric Fields from 765-kV Transmission on Plant Growth*. New York: Purdue University for Indiana and Michigan Electric Company.
- Idaho Power Company. 2011. Revised Plan of Development: Boardman to Hemingway Transmission Line Project. Boise.
- Institute of Electrical and Electronics Engineers (IEEE). 1971. "Radio Noise Design Guide for High-Voltage Transmission Lines." *Transmission Power Application System* 90: 833–842.
- _____. 2002. IEEE Standard for Safety Levels with Respect to Human Exposure to Electromagnetic Fields, 0 to 3 kHz. IEEE Standard C95.6-2002. New York.
- International Commission on Non-Ionizing Radiation Protection (ICNIRP). 1998. "Guidelines for Limiting Exposure to Time-Varying Electric, Magnetic, and Electromagnetic Fields (up to 300 GHz)." Health Physics 74, no. 4: 494–522.
 - http://www.icnirp.org/cms/upload/publications/ICNIRPemfgdl.pdf.
- _____. 2010. "Guidelines for Limiting Exposure to Time-Varying Electric and Magnetic Fields (1 Hz to 100 kHz)." *Health Physics* 99, no. 6: 818–836. http://www.icnirp.org/cms/upload/publications/ICNIRPLFgdl.pdf.
- International Committee on Electromagnetic Safety (ICES). 2002. C95.6-2002-IEEE Standard for Safety Levels with Respect to Human Exposure to Electromagnetic Fields 0 to 3 kHz. Piscataway.
- Jackson, J., E. Pentecost, and J. Muzzarelli. 1994. *Transmission Line Environmental Assessment Guidance Document*. ANL/EAD-TM-3. Argonne: Argonne National Library.
- Kirschvink J. L., S. Padmanabha, K. C. Boyce, and J. Ogelsby.1997. "Measurement of the Threshold Sensitivity of Honeybees to Weak, Extremely Low-Frequency Magnetic Fields." *Journal of Experimental Biology* 200: 1363–1368.
- Lee, J. M., K. S. Pierce, C. A. Spiering, R. D. Stearns, and G. Van Ginhoven. 1996. *Electrical and Biological Effects of Transmission Lines: A Review*. Portland: BPA.
- Lee, J. M., F. Stormshak, J. Thompson, P. Thinesen, L. Painter, B. Olenchek, D. Hess, et al. 1993. "Melatonin Secretion and Puberty in Female Lambs Exposed to Environmental Electric and Magnetic Fields." *Biology of Reproduction* 49, no. 4: 857–864.
- Loftness, M. O. 1980. A Practical Handbook for the Location, Prevention, and Correction of Television Interference from Overhead Power Lines. Portland: BPA.
- McKee, B. W. 1985. *Effects of 60 Hz Electric Fields on Living Plants Exposed for Extended Periods*. Report No. EA-4159. Palo Alto: Electric Power Research Institute.

- National Electric Safety Code. 2012. "National Electric Safety Code." *IEEE Standards Association*. Accessed November 12, 2013. http://standards.ieee.org/about/nesc/.
- National Oceanic and Atmospheric Administration (NOAA). 2011. "National Centers for Environmental Information. National Environmental Satellite, Data, and Information Service." Accessed 2011. http://www.ngdc.noaa.gov/.
- National Radiological Protection Board. 1992. "Electromagnetic Fields and the Risk of Cancer. Report of an Advisory Group on Non-Ionising Radiation." *National Radiological Protection Board* 3, no. 1: 1–138.
- ____. 1994a. "Electromagnetic Fields and the Risk of Cancer. Supplementary Report by the Advisory Group on Non-Ionising Radiation." *National Radiological Protection Board* 5, no. 2: 77–81.
- _____. 1994b. "Health Effects Related to the Use of Visual Display Units. Report of an Advisory Group on Non-Ionising Radiation." *National Radiological Protection Board* 5, no. 2: 1–75.
- _____. 2001a. "ELF Electromagnetic Fields and the Risk of Cancer: Report of an Advisory Group on Non-Ionising Radiation." *National Radiological Protection Board* 12, no. 1.
- _____. 2001b. "ELF Electromagnetic Fields and Neurodegenerative Disease." *National Radiological Protection Board* 12, no. 4.
- _____. 2004. "Review of the Scientific Evidence for Limiting Exposure to Electromagnetic Fields (0-300 GHz)." *National Radiological Protection Board* 15, no. 3.
- New England Hydro-Transmission Corporation. 1985. *Electrical Effects of Alternating Current Transmission Facilities: An Assessment of the Available Evidence*. Westborough: New England Hydro-Transmission Corporation, New England Hydro-Transmission Electric Company.
- Olden, K. ed. 1999. NIEHS Report on Health Effects from Exposure to Power-Line Frequency Electric and Magnetic Fields. Collingdale: DIANE Publishing.
- Picton, H. D., J. E. Canfield, and G. P. Nelson. 1985. *The Impact of a 500-Kv Transmission Line upon the North Boulder Winter Elk Range: Final Report*. USFS Contract No. 53-0398-30E-3.

 Bozeman: Montana State University, Department of Biology, Fish and Wildlife Management and Research.
- Portier, C. J., and M. S. Wolfe. 1998. "Assessment of Health Effects from Exposure to Power-Line Frequency Electric and Magnetic Fields." *National Institute of Health* 98: 3981.
- Rogers, L. E., J. L. Warren, K. A. Gano, N. R. Hinds, R. E. Fitzner, and R. O. Gilbert. 1980. *Environmental Studies of a 1100-kV Prototype Transmission Line: An Interim Report.* Prepared by Batelle Pacific Northwest Laboratories. Portland: BPA.
- Rogers, L. E., J. L. Warren, N. R. Hinds, K. A. Gano, R. E. Fitzner, and G. F. Piepel. 1981.

 Environmental Studies of a 1100-kV Prototype Transmission Line: Annual Report for the 1980 Study Period. Prepared by Batelle Pacific Northwest Laboratories. Portland: BPA.
- _____. 1982. Environmental Studies of a 1100-kV Prototype Transmission Line: An Annual Report for the 1981 Study Period. Prepared by Battelle Pacific Northwest Laboratories. Portland: BPA.



- U.S. Department of Energy (DOE) and Bonneville Power Administration (BPA). 1986. *Electrical and Biological Effects of Transmission Lines: A Review*. DOE/BP-524. Portland.
- DOE and BLM. 2008. Final Programmatic Environmental Impact Statement, Designation of Energy Corridors on Federal Land in the 11 Western States. DOE/EIS-0386. Washington, D.C.: Office of Electricity Delivery and Energy Reliability. http://corridoreis.anl.gov/documents/fpeis/index.cfm.

3.2.19 Intentional Acts of Destruction

No references.

3.3 CUMULATIVE EFFECTS

- Bureau of Land Management (BLM). 2015. Soda Fire Emergency Stabilization and Rehabilitation Plan. Vale: Boise and Vale District Offices. https://eplanning.blm.gov/epl-front-office/eplanning/planAndProjectSite.do?methodName=dispatchToPatternPage¤tPageId=68938.
- _____. n.d. GIS shapefile depicting historical wildfire perimeters. GIS data received August 7, 2015.
- Connelly, J. W., M. A. Schroeder, A. R. Sands, and C. E. Braun. 2000. "Guidelines to Manage Sage Grouse Populations and Their Habitats." *Wildlife Society Bulletin* 28: 967–985.
- Department of Environmental Conservation. n.d. "Question 8 Impact on Agricultural Resources Full EAF (Part 2)." *New York State.* Accessed May 2, 2016. http://www.dec.ny.gov/permits/91745.html.
- Drewitt, A. L., and R. H. W. Langston. 2008. "Collision Effects of Wind-power Generators and Other Obstacles on Birds." *New York Academy of Sciences Annals* 1134: 233–266.
- Miller, R. F., J. C. Chambers, D. A. Pyke, F. B. Pierson, and C. J. Williams. 2013. *A Review of Fire Effects on Vegetation and Soils in the Great Basin Region: Response and Ecological Site Characteristics*. General Technical Report No. RMRS-GTR-308. Fort Collins: USDA, USFS, Rocky Mountain Research Station. http://www.fs.fed.us/rm/pubs/rmrs_gtr308.pdf.
- National Marine Fisheries Service (NMFS). 2004a. Endangered Species Act Section 7 Consultation Biological Opinion and Magnuson-Stevens Fishery Conservation and Management Act Essential Fish Habitat Consultation for the City of Pendleton, Bob White Trail Project, Umatilla River Subbasin, Union County, Oregon.
- ______. 2004b. Endangered Species Act Section 7 Consultation Biological Opinion and Magnuson-Stevens Fishery Conservation and Management Act Essential Fish Habitat Consultation for the Grande Ronde River Streambank Stabilization Project, Upper Grande Ronde Subbasin, Union County, Oregon.
 - _____. 2014. Reinitiation of the Endangered Species Act Section 7 Formal Programmatic Conference and Biological Opinion and Magnuson-Stevens Fishery Conservation and Management Act Essential Fish Habitat Consultation for Revisions to Standard Local Operating Procedures for Endangered Species to Administer Maintenance or Improvement of Stormwater, Transportation or Utility Actions Authorized or Carried Out by the U.S. Army Corps of Engineers in Oregon.

- Oregon Department of Energy (ODOE). 2012a. "Shepherds Flat Central." Last modified August 9, 2012. http://www.oregon.gov/energy/Siting/Pages/SFC.aspx. . 2012b. "Shepherds Flat North." ODOE. Last modified February 20, 2012. http://www.oregon.gov/energy/Siting/Pages/SFN.aspx. . 2012c. "Shepherds Flat South." ODOE. Last modified July 17, 2012. http://www.oregon.gov/energy/Siting/Pages/SFS.aspx. . 2013a. "Boardman Coal Plant." ODOE. Last modified May 3, 2012. https://www.oregon.gov/energy/Siting/Pages/BCP.aspx. . 2013a. "Coyote Springs Cogeneration Project." ODOE. Last modified June 4, 2013. http://www.oregon.gov/energy/Siting/pages/coy.aspx. . 2015. "Perennial Wind Chaser Station." ODOE. Last modified September 18, 2015. http://www.oregon.gov/energy/Siting/Pages/PER.aspx. Oregon Natural Desert Association v. BLM. 2010. 9th Circuit. Docket No. 05-35931. Filed August 31, 2010. Scott, A. 2016. Personal communication between Renee Straub, BLM Boardman to Hemingway Project Coordinator, and Alvin Scott, Malheur County Planner, September 30, 2016. Sleeter, B. M., T. S. Wilson, and W. Acevedo, eds. 2012. Status and Trends of Land Change in the Western United States—1973 to 2000. Professional Paper No. 1794-A. USDI, USGS. http://pubs.usgs.gov/pp/1794/a/pp1794a.pdf. Tetra Tech. 2010. Final Biological Assessment: Meacham Creek Floodplain Restoration and In-stream Enhancement Project. Bothell. U.S. Department of the Navy (Navy). 2012. Naval Weapons Systems Training Facility Boardman Integrated Natural Resources Management Plan. Whidbey Island.
- U.S. Forest Service (USFS). 1990. Land and Resource Management Plan: Wallowa-Whitman National Forest. Baker City: Pacific Northwest Region, Wallowa-Whitman National Forest. http://www.fs.usda.gov/Internet/FSE_DOCUMENTS/stelprdb5260139.pdf.

. 2015. Military Readiness Activities at Naval Weapons Systems Training Facility Boardman:

http://nwstfboardmaneis.com/DocumentsandReferences/EISDocuments/FinalEnvironmentalImp

U.S. Geological Survey (USGS). 2016. "Geosciences and Environmental Change Science Center Outgoing Datasets." Last modified May 12, 2016. http://rmgsc.cr.usgs.gov/outgoing/GeoMAC/current_year_fire_data/.

3.4 PLAN AMENDMENTS

actStatement.aspx.

Final Environmental Impact Statement. Silverdale.

Bureau of Land Management (BLM). 1989. *Baker Resource Management Plan: Record of Decision, Rangeland Program Summary*. Baker City: Vale District Office, Baker Resource Area. http://www.blm.gov/or/plans/files/Baker_RMP.pdf.



BLM and USFS. 2010. "Revised Notice of Intent to Prepare an Environmental Impact Statement for to Boardman to Hemingway 500 Kilovolt Transmission Line Project in Idaho and Oregon and Possible Land Use Plan Amendments." <i>Federal Register</i> 75, no. 143: 44008–44010. http://www.gpo.gov/fdsys/pkg/FR-2010-07-27/pdf/2010-18220.pdf.	he
Idaho Power Company. 2007. Application for Transportation and Utility Systems and Facilities on Federal Lands, Standard Form 299. Submitted to BLM (OROR-065375).	
2008. Application for Transportation and Utility Systems and Facilities on Federal Lands, Standard Form 299. Submitted to USFS (FS 2700-4). Amended application.	
2010. Application for Transportation and Utility Systems and Facilities on Federal Lands, Standard Form 299. Revised application.	
APPENDIX A—GOVERNMENT-TO-GOVERNMENT TRIBAL CONSULTATION No references.	
APPENDIX B-Spatial and Seasonal Restrictions for Biological Resources	
Bureau of Land Management (BLM). 1999. <i>Owyhee Resource Management Plan</i> . Boise: Lower Sna River District, Boise Field Office. https://eplanning.blm.gov/epl-front-office/projects/lup/35607/41983/44484/Owyhee_RMP_ROD_1999.pdf.	ıke
2002. Southeastern Oregon Resource Management Plan and Record of Decision. BLM/OR/WA/GI-03/020+1792. Vale: Vale District Office. http://www.blm.gov/or/plans/files/SEORMP-ROD.pdf.	
BLM. 2011. Baker Field Office Draft Resource Management Plan and Environmental Impact Statement Baker City: Vale District Office, Baker Resource Area. http://www.blm.gov/or/districts/vale/plans/bakerrmp/draftrmp.php.	ent.
2015a. Idaho and Southwestern Montana Greater Sage-Grouse Approved Resource Management Plan Amendment and Environmental Impact Statement. Boise: Idaho State Offi https://eplanning.blm.gov/epl-front- office/eplanning/planAndProjectSite.do?methodName=dispatchToPatternPage¤tPage 42003.	
2015b. Oregon Greater Sage-Grouse Approved Resource Management Plan Amendment an Final Environmental Impact Statement. Portland: Oregon State Office. http://www.blm.gov/or/energy/opportunity/finaleis.php.	าd
Oregon Department of Fish and Wildlife (ODFW). 2008. <i>Oregon Guidelines for Timing of In-Water Water Protect Fish and Wildlife Resources</i> . Bend. http://www.dfw.state.or.us/lands/inwater/oregon_guidelines_for_timing_of_%20InWater_work 08.pdf.	

John Day: Pacific Northwest Region.

- ODFW. 2011. Greater Sage-Grouse Conservation Assessment and Strategy for Oregon: A Plan to Maintain and Enhance Populations and Habitat. Bend.
 http://www.dfw.state.or.us/wildlife/sagegrouse/docs/20110422_GRSG_April_Final%2052511.pd f.

 ______. 2015. Mitigation Framework for Indirect Road Impacts to Rocky Mountain Elk Habitat.
 U.S. Fish and Wildlife Service (USFWS). 2007. National Bald Eagle Management Guidelines.
- https://www.fws.gov/migratorybirds/pdf/management/nationalbaldeaglenanagementguidelines.pdf.
 U.S. Forest Service (USFS). 1990. *Land and Resource Management Plan: Malheur National Forest*.
 - http://www.fs.usda.gov/detail/malheur/landmanagement/?cid=fsbdev3_033814.
- ——. 1995. Decision Notice for the Revised Continuation of Interim Management Direction Establishing Riparian, Ecosystem and Wildlife Standards for Timber Sales. Region 6. http://www.fs.usda.gov/Internet/FSE_DOCUMENTS/fsbdev3_033053.pdf.

APPENDIX C—FRAMEWORK FOR COMPENSATORY MITIGATION PLAN See Appendix C for references.

Appendix D-Supporting Data for Vegetation Resources

- Atwood. D. 1997. Inventory for Least Phacelia (Phacelia minutissima): A Bureau of Land Management Special Status Plant. Boise: BLM. http://www.blm.gov/style/medialib/blm/id/publications/technical_bulletins.Par.84269.File.dat/TB %2097-6.pdf
- Bureau of Land Management (BLM). 2008. *Manual 6840: Special Status Species Management*. Washington, D.C. http://www.blm.gov/style/medialib/blm/wo/Information_Resources_Management/policy/blm_manual.Par.43545.File.dat/6840.pdf.
- Camp, P., and J. Gamon, eds. 2011. *Field Guide to the Rare Plants of Washington*. Seattle: University of Washington Press.
- Consortium of Pacific Northwest Herbaria (CPNH). 2012. "Specimen Databases." *University of Washington Herbarium*. Accessed 2012. http://www.pnwherbaria.org/data/search.php. . 2013. "Specimen Databases." *University of Washington Herbarium*. Accessed 2013.
- http://www.pnwherbaria.org/data/search.php
- Davis, C. 2003. *Plant Species of the Deep Creek Mountains*. Technical Bulletin No. 03-5. Boise: BLM. http://www.blm.gov/style/medialib/blm/id/publications/technical_bulletins.Par.51600.File.dat/TB %2003-5.pdf.
- Eriogonum Society. 2010. Eriogonum Society Newsletter 2, no.2.
- Idaho Fish and Wildlife Information System (IFWIS). 2016. "Idaho Species Catalog: Species Conservation Status." Accessed May 16, 2016. https://idfg.idaho.gov/species/taxa/list.

- Idaho Native Plant Society (INPS). 2000. "Douglas' clover (*Trifolium douglasii*) Receives Formal Status in Idaho." *Sage Notes* 22, no. 2.
- Intermountain Regional Herbarium Network (IRHN). 2013. "Collections Database." Accessed 2013. http://www.intermountainbiota.org/portal/collections/harvestparams.php
- Kofranek, D. 2014. Rare Moss and Lichen Surveys of BLM Vale District North Umatilla Co., OR: Aloina bifrons, Bryoerythrophyllum columbianum, and Texosporium sancti-jacobi. Baker City: BLM. http://www.fs.fed.us/r6/sfpnw/issssp/documents3/inv-rpt-br-li-vale-blm-201404.pdf.
- Lorain, C. 1993. Conservation Assessment for Mimulus clivicola (Bank monkeyflower). Boise: IDFG.
- Moseley, R. K., and M. Mancuso. 1990. Field Investigations of Three Sensitive Plant Species on the Payette National Forest: Allium tolmiei var. persimile, Castilleja oresbia, and Penstemon elegantulus. Boise: IDFG. https://fishandgame.idaho.gov/ifwis/idnhp/cdc_pdf/moser90e.pdf.
- NatureServe. 2012. "NatureServe Explorer: An Online Encyclopedia of Life. Version 7.1." Accessed 2012. http://www.natureserve.org/explorer.
- _____. 2013. "NatureServe Explorer: An Online Encyclopedia of Life. Version 7.1." Accessed October 18, 2013. http://www.natureserve.org/explorer.
- Oregon Biodiversity Information Center (ORBIC). 2010a. *Field Guide to Threatened and Endangered Plants of Oregon*. Portland: Institute for Natural Resources, Portland State University. http://orbic.pdx.edu/plants/view_plants2.php.
- _____. 2010b. Rare, Threatened, and Endangered Species in Oregon. Portland: Institute for Natural Resources, Portland State University.
- ORBIC. 2013. *Rare, Threatened, and Endangered Species in Oregon*. Portland: Institute for Natural Resources, Portland State University.
- Oregon Department of Agriculture (ODA) 2011. "Lawrence's Milk-Vetch, Species Description." http://www.oregon.gov/ODA/PLANT/CONSERVATION/pages/profile_ascola.aspx.
 ______. 2012a. "Oregon Semaphore Grass, Species Description."
- http://www.oregon.gov/ODA/PLANT/CONSERVATION/pages/profile_plor.aspx.

 . 2012b. "Smooth Mentzelia, Species Description."
- http://www.oregon.gov/ODA/PLANT/CONSERVATION/pages/profile_memo.aspx.
- Oregon Flora Project (OFP). 2012. "The Oregon Plant Atlas." *Oregon State University Herbarium*. Accessed 2012. http://www.oregonflora.org/atlas.php.
- Tetra Tech. 2011. Boardman to Hemingway Transmission Line Project: 2011 Special Status Plant Surveys. Boise.
- U.S. Department of Agriculture (USDA). 2012. "PLANTS Database." USDA, NRCS. Accessed 2012. http://plants.usda.gov/java/.
- _____. 2013. "PLANTS Database." USDA, NRCS. Accessed 2013. http://plants.usda.gov/java/

- U.S. Fish and Wildlife Service (USFWS). 2002. Recovery Plan for Howell's Spectacular Thelypody (Thelypodium howellii ssp. spectabilis). Portland
- _____. 2010. Howell's spectacular thelypody (Thelypodium howellii ssp. spectabilis): 5-Year Review: Summary and Evaluation. Portland.
- Welsh, S. L, N. D. Atwood, S. Goodrich, and L. C. Higgins. 2008. *A Utah Flora*. 4th ed. Provo: Brigham Young University.
- Wigglesworth, G. 2012. *Group 2 Special Status Plants Specialist Report*. Owyhee: BLM, Owyhee Field Office.
- Yates, Gene. 2010. "Rare *Carex* Inventory: Final Report." Unpublished final report, Wallowa-Whitman National Forest.

APPENDIX E-Supporting Data for Wildlife Resources

- Atkinson, E. C. 1991. *Distribution and Status of Harlequin Ducks (Histrionicus histrionicus) and Common Loons (Gavia immer) on the Targhee National Forest*. Boise: Conservation Data Center, IDFG.
- Bull, E. L., and J. A. Jackson. 2011. "Pileated Woodpecker (*Dryocopus pileatus*)." In *The Birds of North America Online*, edited by A. Poole. Ithaca: Cornell Lab of Ornithology. http://bna.birds.cornell.edu/bna/species/148.
- Clarke, A. H. 1981. *The Freshwater Molluscs of Canada*. Ottawa: National Museum of Natural Sciences, National Museums of Canada.
- Csuti, B., T. A. O'Neil, M. M. Shaughnessy, E. P. Gaines, and J. C. Hak. 2001. *Atlas of Oregon Wildlife: Distribution, Habitat, and Natural History*. 2nd ed. Corvallis: Oregon State University Press.
- Duncan, N. 2009. "Species Fact Sheet: Fir pinwheel." *USFS*. Last modified February 2009. http://www.fs.fed.us/r6/sfpnw/issssp/documents/planning-docs/sfs-ig-radiodiscusabietum-2009-02.doc.
- Hershler, R., T. J. Frest, E. J. Johannes, P. A. Bowler, and F. G. Thompson. 1994. Two New Genera of Hydrobiid Snails (*Prosobranchia: Rissooidea*) from the Northwestern United States. *Veliger* 37, no. 3: 221–243.
- Idaho Department of Fish and Game (IDFG). 2005. Comprehensive Wildlife Conservation Strategy. Boise. https://idfg.idaho.gov/wildlife/comprehensive-wildlife-strategy.
- _____. 2015. "Idaho State Wildlife Action Plan Revised Draft." Last modified December 29, 2015. https://idfg.idaho.gov/swap/2015-revision-draft.
- Interagency Special Status and Sensitive Species Program (ISSSP). 2011. "Species Fact Sheet: Shiny tightcoil." Last modified August 2011. http://www.fs.fed.us/r6/sfpnw/issssp/planning-documents/species-guides.shtml.
- _____. 2013. "Species Fact Sheet: Columbia pebblesnail." Last modified February 2013. http://www.fs.fed.us/r6/sfpnw/issssp/planning-documents/species-guides.shtml.

- ISSSP. 2015. "Species Fact Sheet: Blue mountainsnail." Last modified February 2015. http://www.fs.fed.us/r6/sfpnw/issssp/documents3/sfs-ig-oreohelix-strigosa-delicata-2015-05-508.pdf.
- NatureServe. 2009. "NatureServe Explorer: An Online Encyclopedia of Life. Version 7.1." Accessed 2009. http://www.natureserve.org/explorer.
- _____. 2013. "NatureServe Explorer: An Online Encyclopedia of Life." Accessed October 18, 2013. http://www.natureserve.org/explorer.
- _____. 2016. "NatureServe Explorer: An Online Encyclopedia of Life." Accessed May 23, 2016. http://www.natureserve.org/explorer.
- Neitzel, D. A., and T. J. Frest. 1990. "Survey of Columbia River Basin Streams for Columbia Pebblesnail and Shortface Lanx." *Fisheries* 15, no. 2: 2–3.
- Nedeau, E. J., A. K. Smith, J. Stone, and S. Jepsen. 2009. *Freshwater Mussels of the Pacific Northwest, Second Edition*. Portland: The Xerces Society for Invertebrate Conservation.
- Oregon Department of Fish and Wildlife (ODFW). 2016. *Oregon Wolf Conservation and Management:* 2015 Annual Report. Salem. http://dfw.state.or.us/Wolves/docs/oregon_wolf_program/2015_Annual_Wolf_Report_3-18-16_FINAL.pdf.
- Oregon Forest Resources Institute (OFRI). 2006. *Identifying Priority Plants & Animals and Their Habitats: A Guidebook for Forest Landowners*. Portland. http://extension.oregonstate.edu/sorec/sites/default/files/id_priority_species.pdf.
- Parsons, K. C., and T. L. Master. 2000. "Snowy Egret (*Egretta thula*)." In *The Birds of North America Online*, edited by A. Poole. Ithaca: Cornell Lab of Ornithology. http://bna.birds.cornell.edu/bna/species/489/articles/introduction.
- Reynolds, T. D., T. D. Rich, and D. A. Stephens. 1999. "Sage Thrasher (*Oreoscoptes montanus*)." In *The Birds of North America Online*, edited by A Poole. Ithaca: Cornell Lab of Ornithology. http://bna.birds.cornell.edu/bna/species/463/articles/introduction.
- Stone, T. 2011. "Species Fact Sheet: Hells Canyon land snail." Last modified July, 2011. http://www.fs.fed.us/r6/sfpnw/issssp/documents/planning-docs/sfs-ig-cryptomastix-populi-2010-11.
- Taylor, D. W. 1981. "Freshwater Mollusks of California: A Distributional Checklist." *California Fish and Game* 67: 140–163.
- Vasquez, M., and L. Spicer. 2005. *American Marten (Martes americana) Species Assessment*. Delta: Grand Mesa, Uncompahgre, and Gunnison National Forest. http://www.fs.usda.gov/Internet/FSE_DOCUMENTS/stelprdb5199823.pdf.
- Vaughn, C. C., S. J. Nichols, and D. E. Spooner. 2008. "Community and Foodweb Ecology of Freshwater Mussels." *Journal of the North American Benthological Society* 27, no. 2: 409–423.

- Wiggins, D. A., D. W. Holt, and S. M. Leasure. 2006. "Short-eared Owl (*Asio flammeus*)." In *The Birds of North America Online*, edited by A. Poole. Ithaca: Cornell Lab of Ornithology. http://bna.birds.cornell.edu/bna/species/062/articles/introduction.
- Xerces Society. 2015. Conservation Assessment for Cryptomastix hendersoni, Columbia Oregonian. Portland: Xerces Society. http://www.fs.fed.us/r6/sfpnw/issssp/documents3/ca-ig-cryptomastix-hendersoni-201504-508.pdf.

APPENDIX F-U.S. FOREST SERVICE MANAGEMENT INDICATOR SPECIES REPORTS

- Bender, L. C., Cook, J. G. 2005. "Nutritional Condition of Elk in Rocky Mountain National Park." Western North American Naturalist 65: 329–334.
- Cook, J. G., L. L. Irwan, L. D. Bryant, R. A. Riggs, and J. W. Thomas. 1998. "Relations of Forest Cover and Condition of Elk: A Test of the Thermal Cover Hypothesis on Summer and Winter." *Wildlife Monographs* 141: 1–61.
- Landres, P. B., P. Morgan, F. J. Swanson. 1999. "Overview of the Use of Natural Variability Concepts in Managing Ecological Systems." *Ecological Applications* 9: 1179–1188.
- Leckenby, D. A. 1984. Elk Use and Availability of Cover and Forage Habitat Components in the Blue Mountains, Northeast Oregon 1976–1982. Wildlife Research Report No. 14. Portland: ODFW.
- Mellen, K., B. G. Marcot, J. L. Ohmann, K. L. Waddell, E. A. Wilhite, B. B. Hostetler, S. A. Livingston, et al. 2002. "DecAID: A Decaying Wood Advisory Model for Oregon and Washington." In *Proceedings of the Symposium on the Ecology and Management of Dead Wood in Western Forests*, edited by W. F. Laudenslayer Jr., P. J. Shea, B. E. Valentine, C. P. Weatherspoon, and T. E. Lisle, 527–533. USFS General Technical Report No. PSW-GTR-181. Albany: USFS.
- Mellen-McLean, K, B. G. Marcot, J. L. Ohmann, K. Waddell, S. A. Livingston, E. A. Willhite, B. B. Hostetler, et al. 2012. "DecAID. Version 2.20." *USFS Pacific Northwest Region and Pacific Northwest Research Station, USDI Fish and Wildlife Service, Oregon State Office*. http://www.fs.fed.us/r6/nr/wildlife/decaid/index.shtml.
- Penninger, M., K. Keown. 2011a. *Draft: American Marten Management Indicator Species Assessment.*Baker City: USFS, Wallowa-Whitman National Forest.

 _____. 2011b. *Draft: Northern Goshawk Management Indicator Species Assessment*. Baker City: USFS, Wallowa-Whitman National Forest.
- _____. 2011c. *Draft: Pileated Woodpecker Management Indicator Species Assessment*. Baker City: USFS, Wallowa-Whitman National Forest.
- Rosgen, D. 1996. Applied River Morphology. Pagosa Springs: Wildland Hydrology.
- Snow Basin EA. 2012. Full reference information to be provided by the USFS.
- StreamNet. 2016. "StreamNet: Fish Data for the Northwest." Accessed March 2016. http://www.streamnet.org/.

- Thomas, J. W. 1979. Wildlife Habitats in Managed Forests: The Blue Mountains of Oregon and Washington. Agriculture Handbook No. 553. Washington, D.C.: USFS.
- Thomas, J. W., D.A. Leckenby, M. Henjum, R. J. Pederson, and L. D. Bryant. 1988. *Habitat Effectiveness Index for Elk on Blue Mountain Winter Ranges*. General Technical Report No. PNW-GTR-128. Portland: USFS.
- Trail EA. 2012. Full reference information to be provided by the USFS.
- U.S. Forest Service (USFS). 1990. Land and Resource Management Plan: Wallowa-Whitman National Forest. Baker City: Pacific Northwest Region, Wallowa-Whitman National Forest. http://www.fs.usda.gov/Internet/FSE_DOCUMENTS/stelprdb5260139.pdf.
 _____. 2014. Region 6 Stream Inventory Handbook, Level II, Version 2.14.

____. 2015. "USFS Region 6 Fish Distribution database." http://fsweb-drm.r6.fs.fed.us/webmaps/fd/.

- Wales, B. C., K. Mellen-McClean, W. L. Gaines, and L. Suring. 2011. "Focal Species Assessment of Current Condition and the Proposed Action (Alternative B) for the Blue Mountain Forest Plan Revision." Unpublished report, USFS, Wallowa-Whitman National Forest.
- Wisdom, M. J., Holthausen, R. S., Wales, B. C., Hargis, C. D., Saab, V. A., Lee, D. C., Hann, et al. 2000. Source Habitat for Terrestrial Vertebrates of Focus in the Interior Columbia Basin: Broad-Scale Trends and Management Implications. General Technical Report No. PNW-GTR-485. Portland: USFS, Pacific Northwest Research Station.

APPENDIX G—SUPPORTING DATA FOR GRAZING ALLOTMENTS No references.

APPENDIX H—SUPPORTING DATA FOR VISUAL RESOURCES No references.

APPENDIX I—PROGRAMMATIC AGREEMENT No references.

APPENDIX J—SUPPORTING DATA FOR PUBLIC HEALTH No references.

APPENDIX K-PUBLIC COMMENTS ON THE DRAFT EIS AND AGENCY RESPONSES

No references.

