

New Access Roads

Page

2 of 113

Existing Public or Private Roads to be Improved

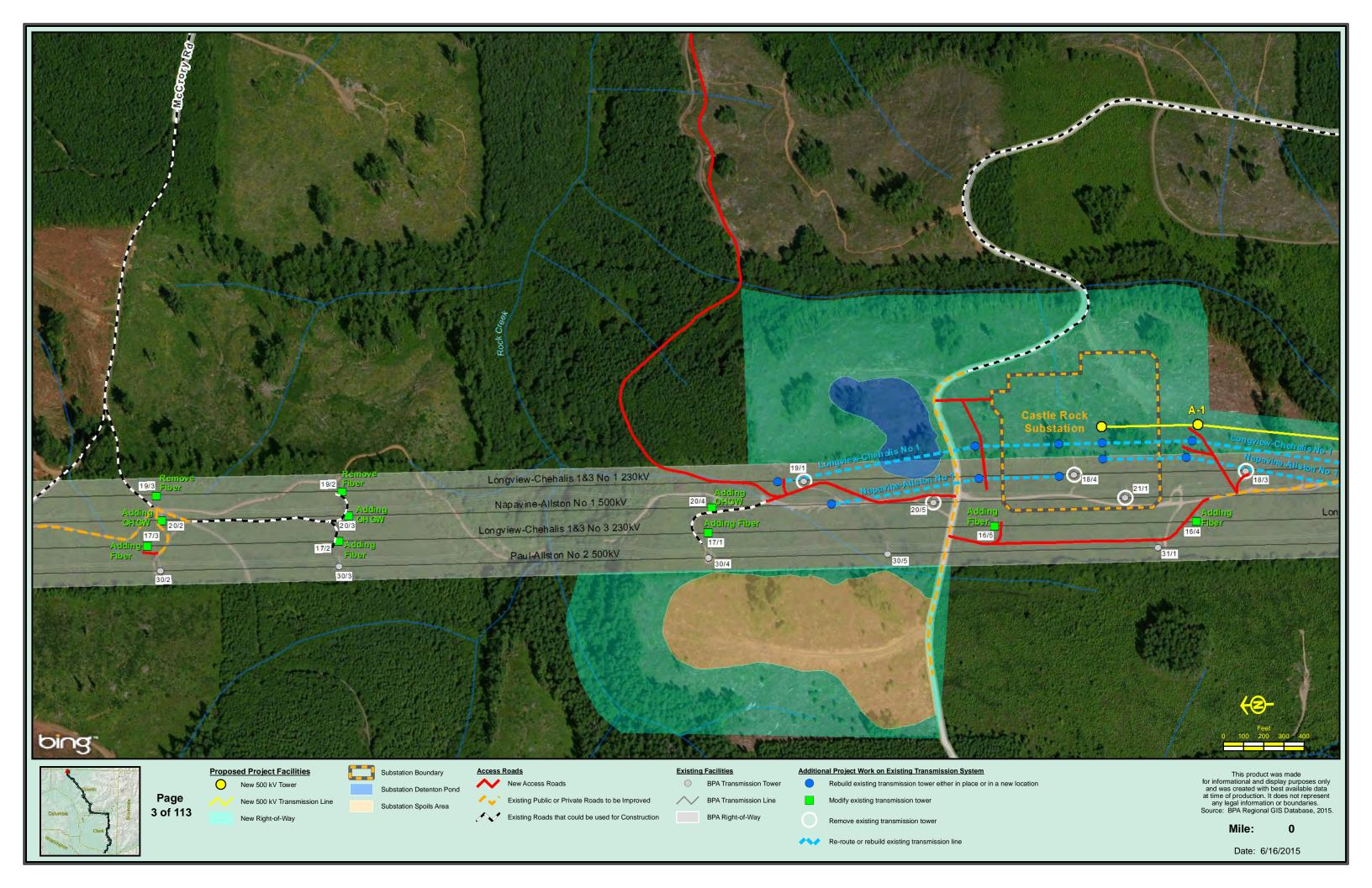
Existing Roads that could be used for Construction

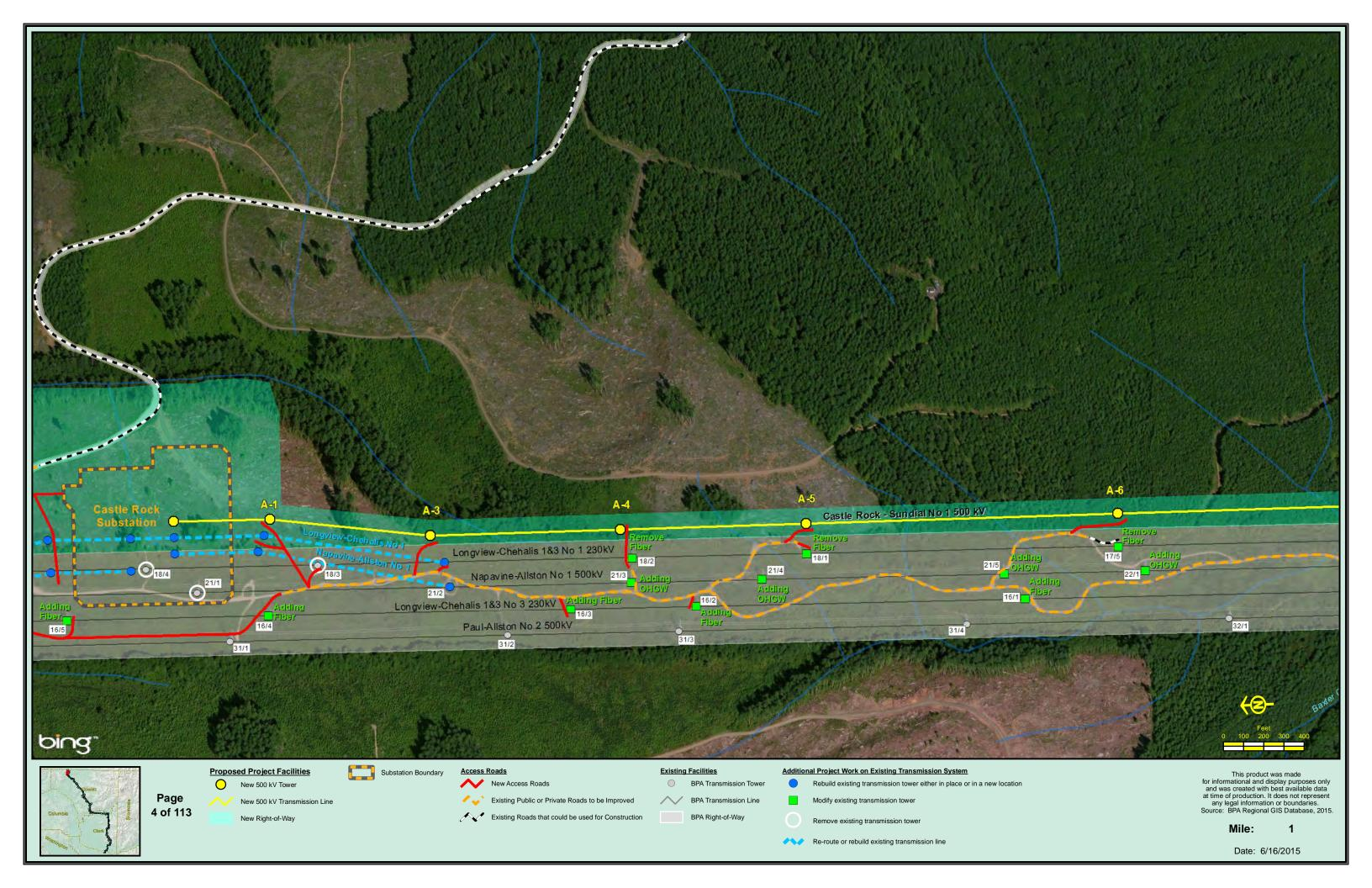
This product was made for informational and display purposes only and was created with best available data at time of production. It does not represent any legal information or boundaries.

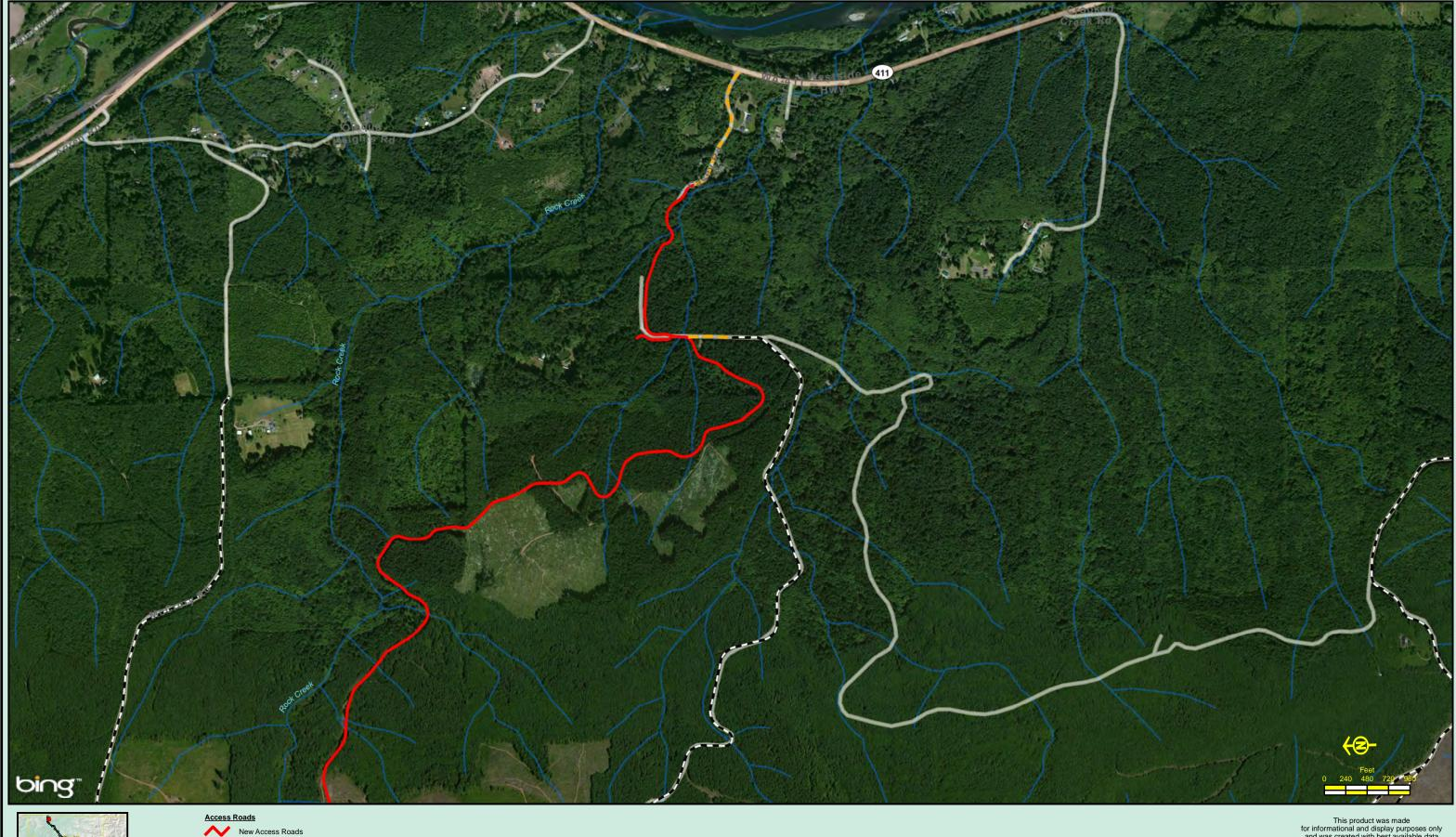
Source: BPA Regional GIS Database, 2015.

Mile:

Date: 6/22/2015







Page

5 of 113

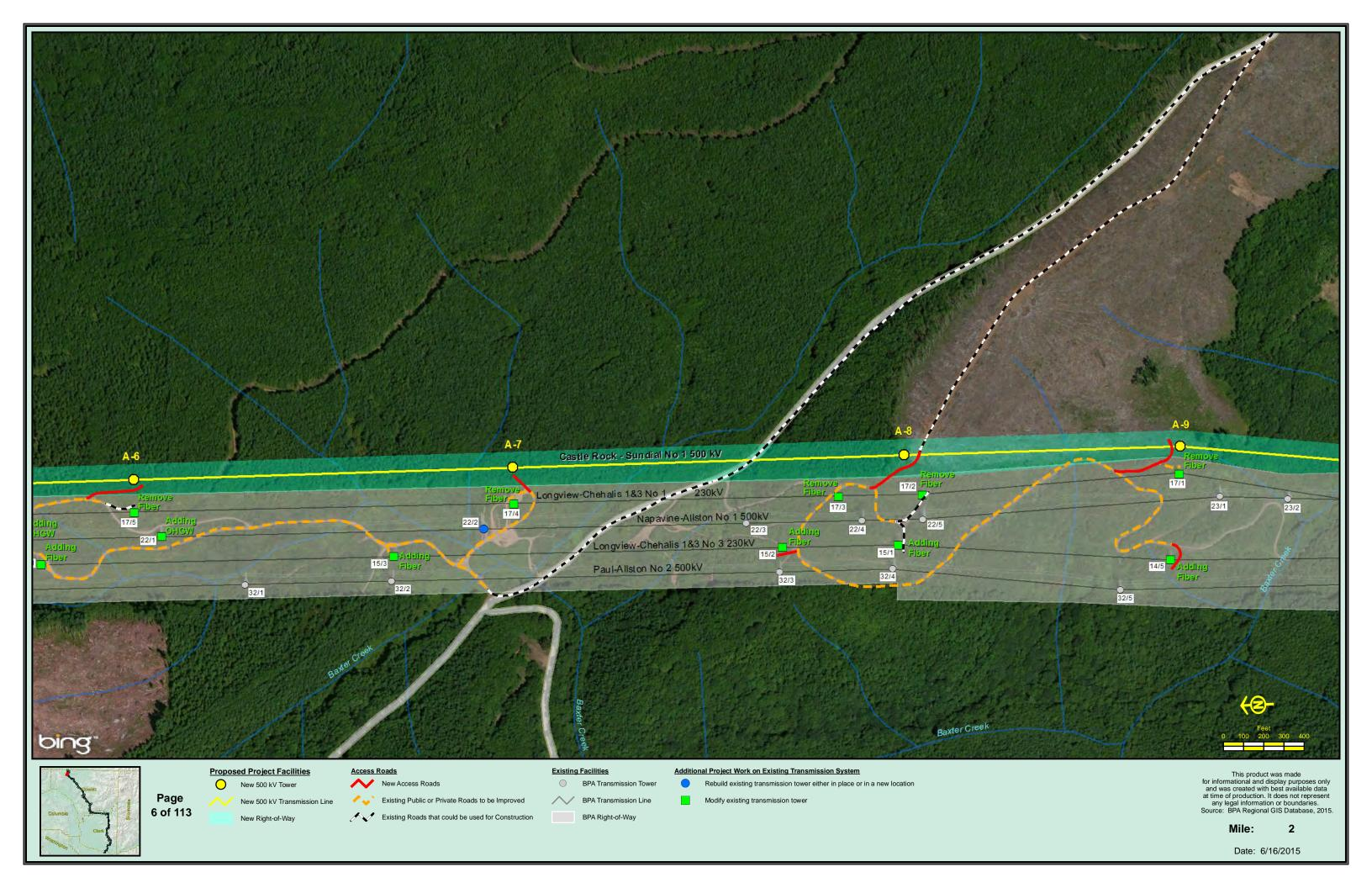
Existing Public or Private Roads to be Improved

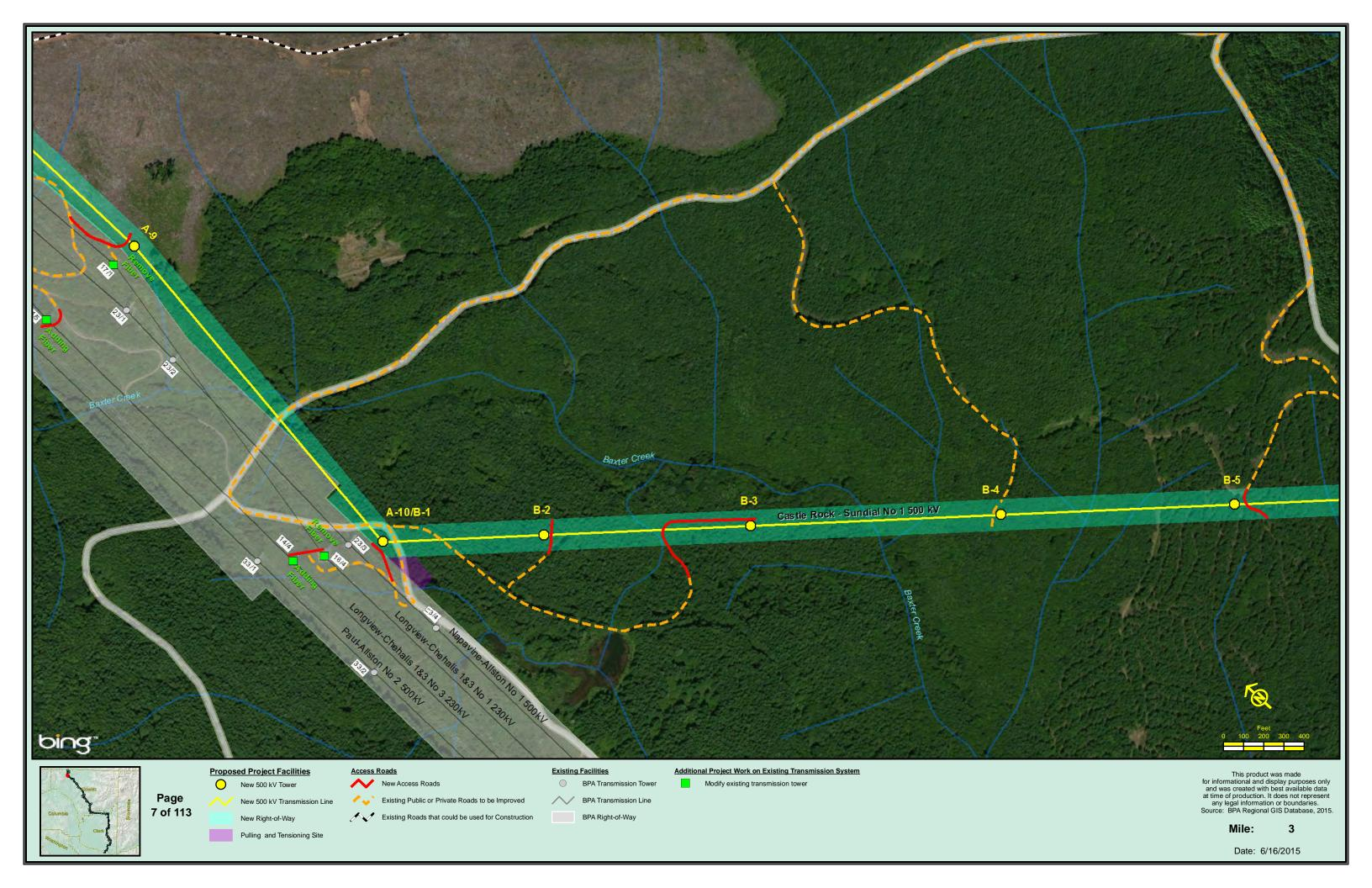
Existing Roads that could be used for Construction

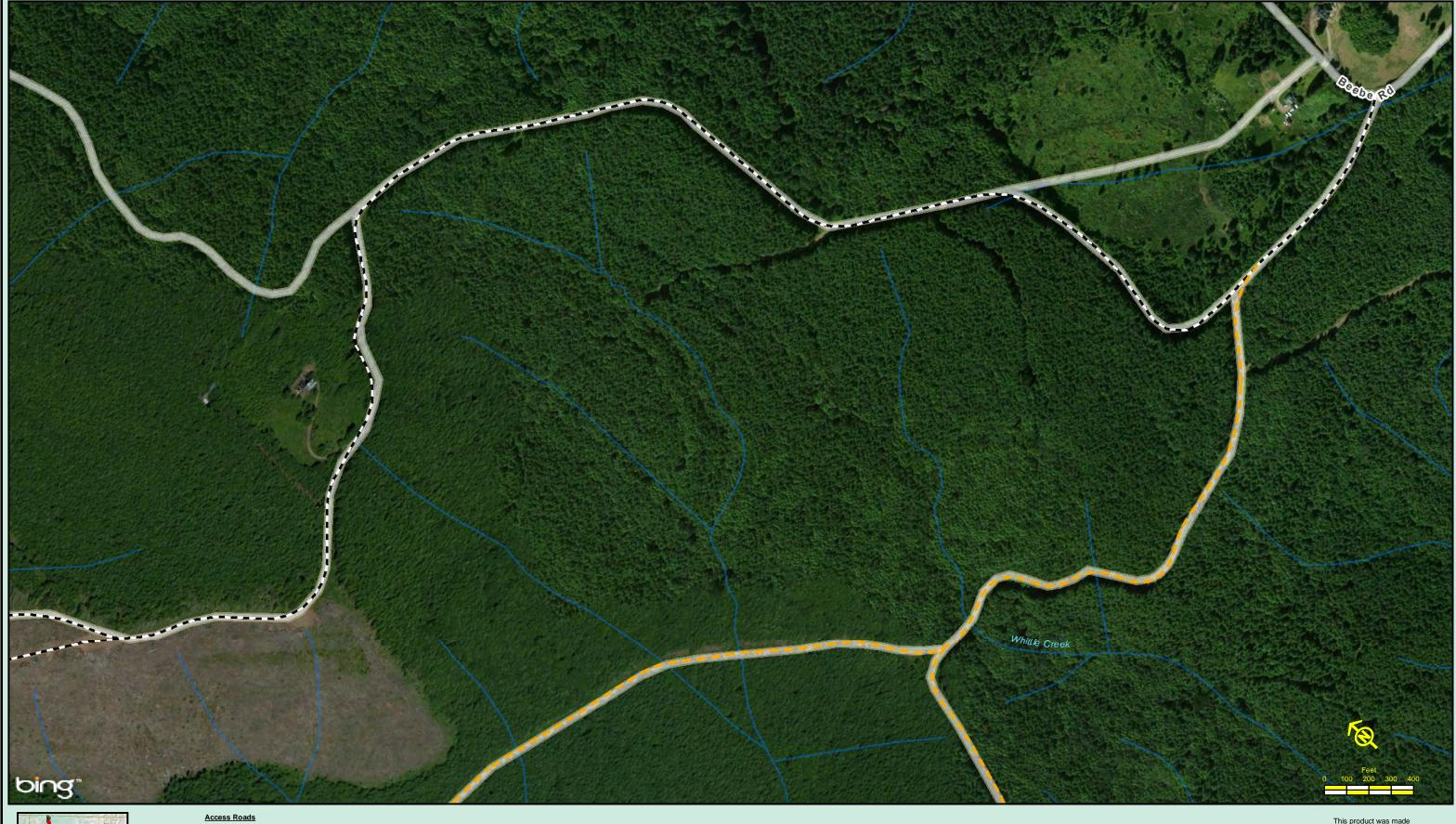
This product was made for informational and display purposes only and was created with best available data at time of production. It does not represent any legal information or boundaries. Source: BPA Regional GIS Database, 2015.

Mile:

Date: 6/22/2015









Page

8 of 113

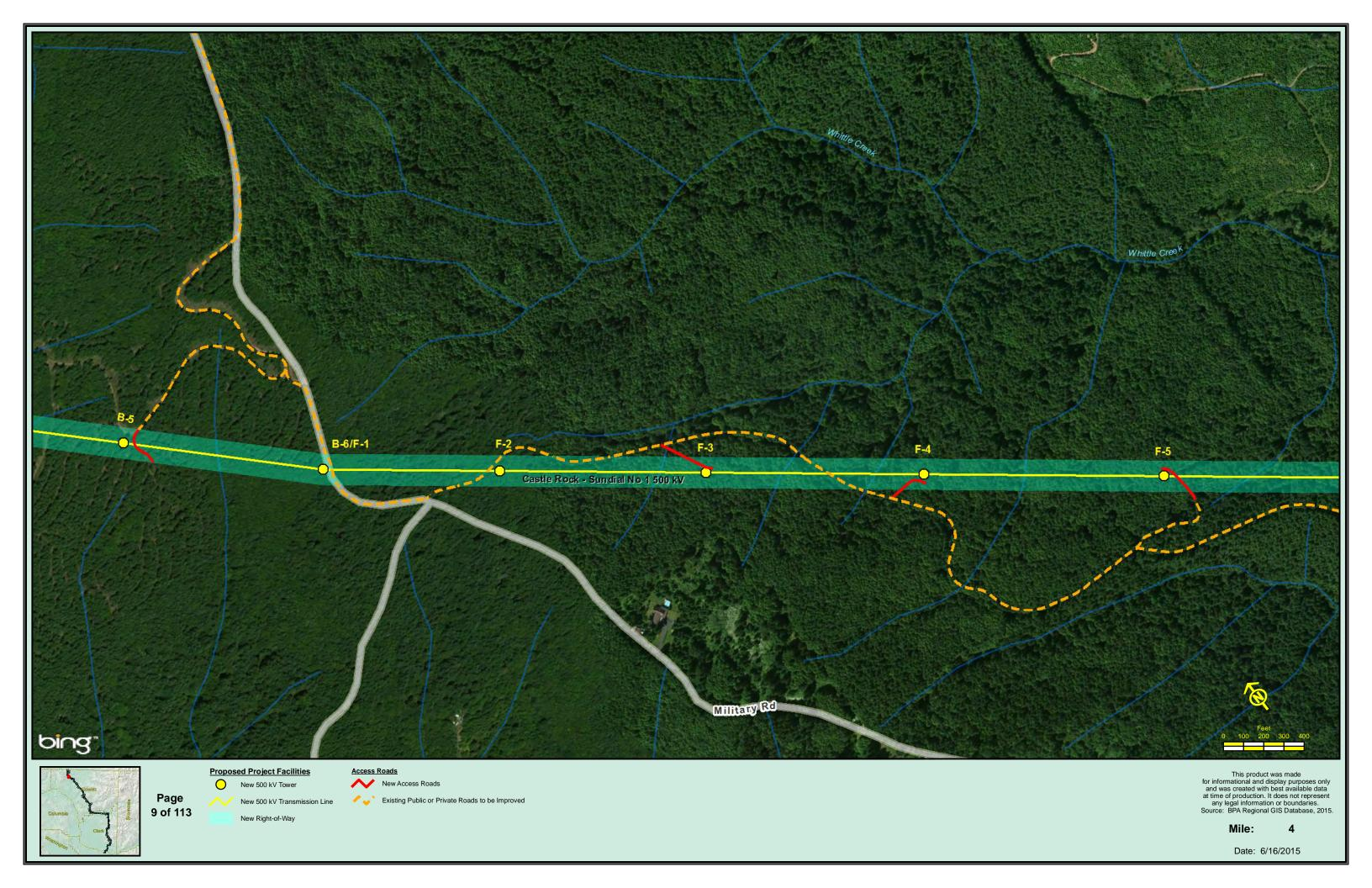
Existing Public or Private Roads to be Improved

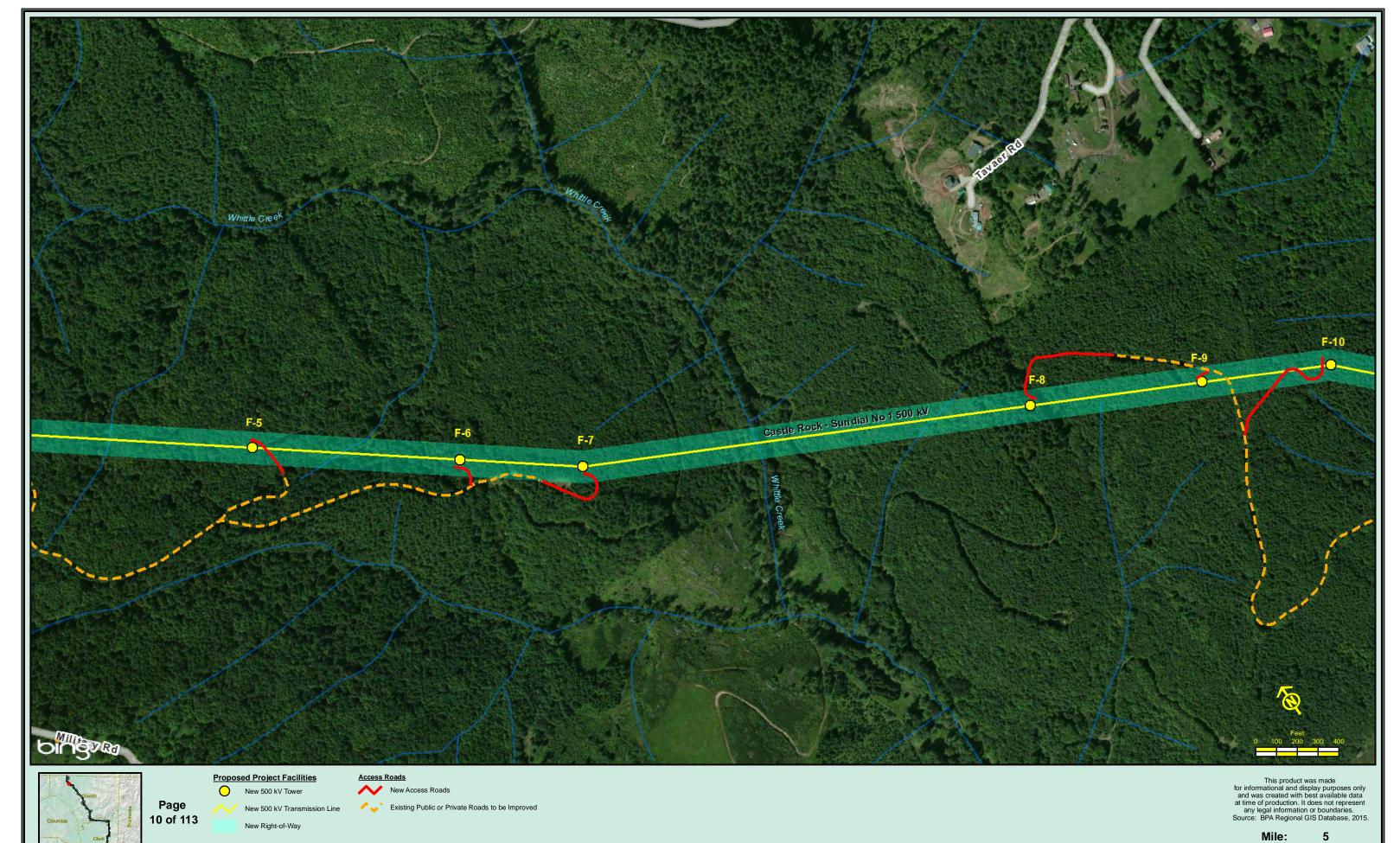
Existing Roads that could be used for Construction

This product was made for informational and display purposes only and was created with best available data at time of production. It does not represent any legal information or boundaries.

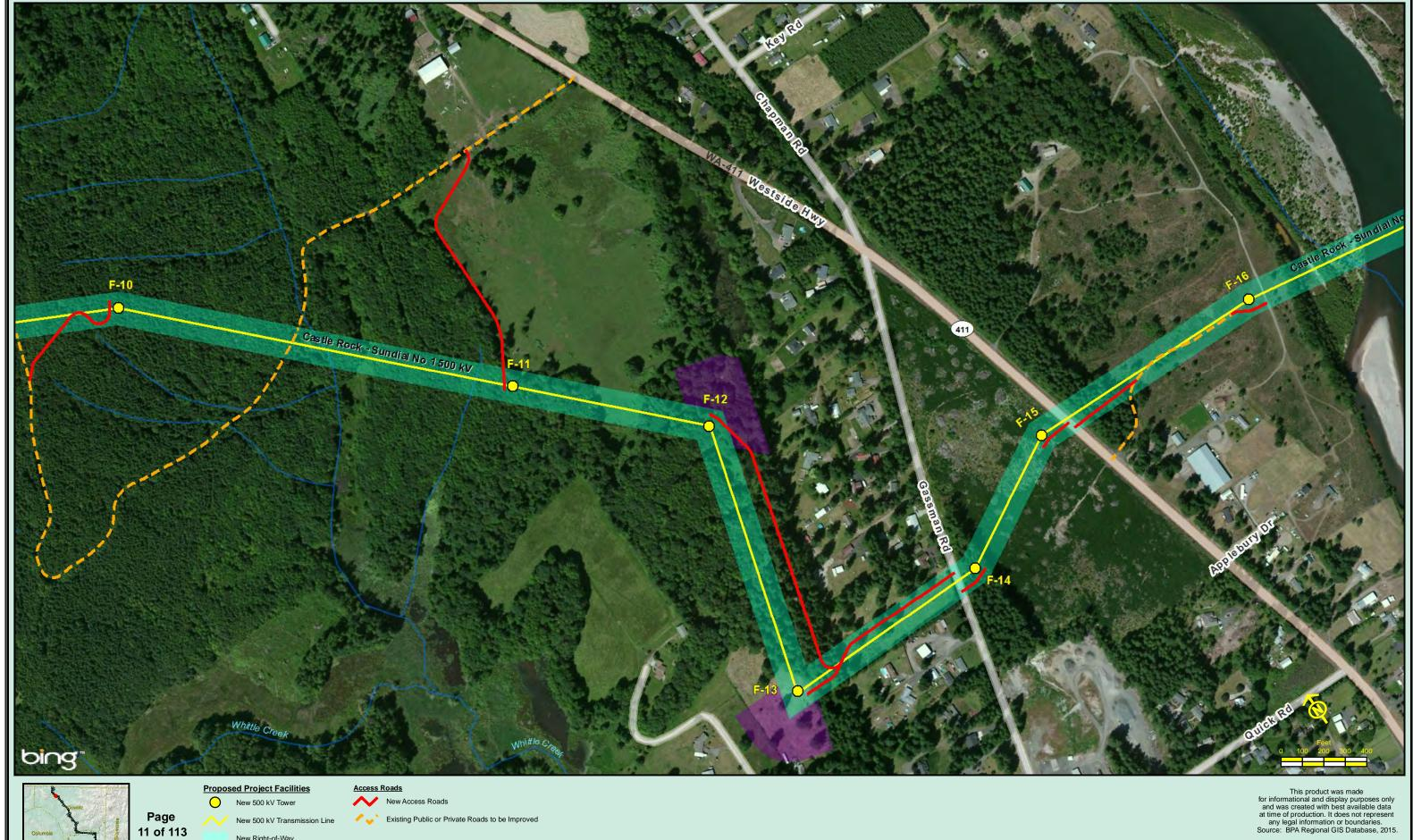
Source: BPA Regional GIS Database, 2015.

Mile:





iie: :

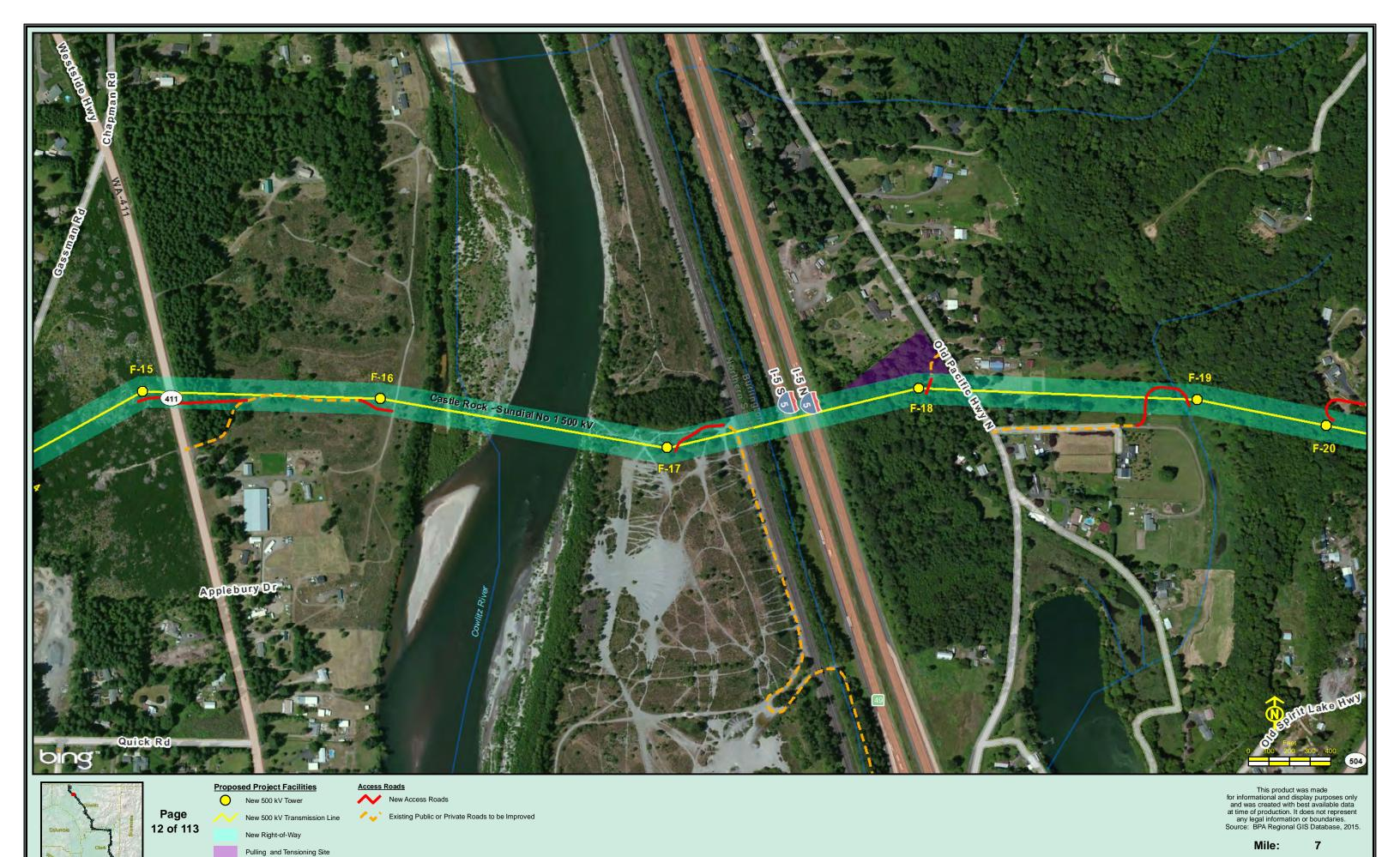


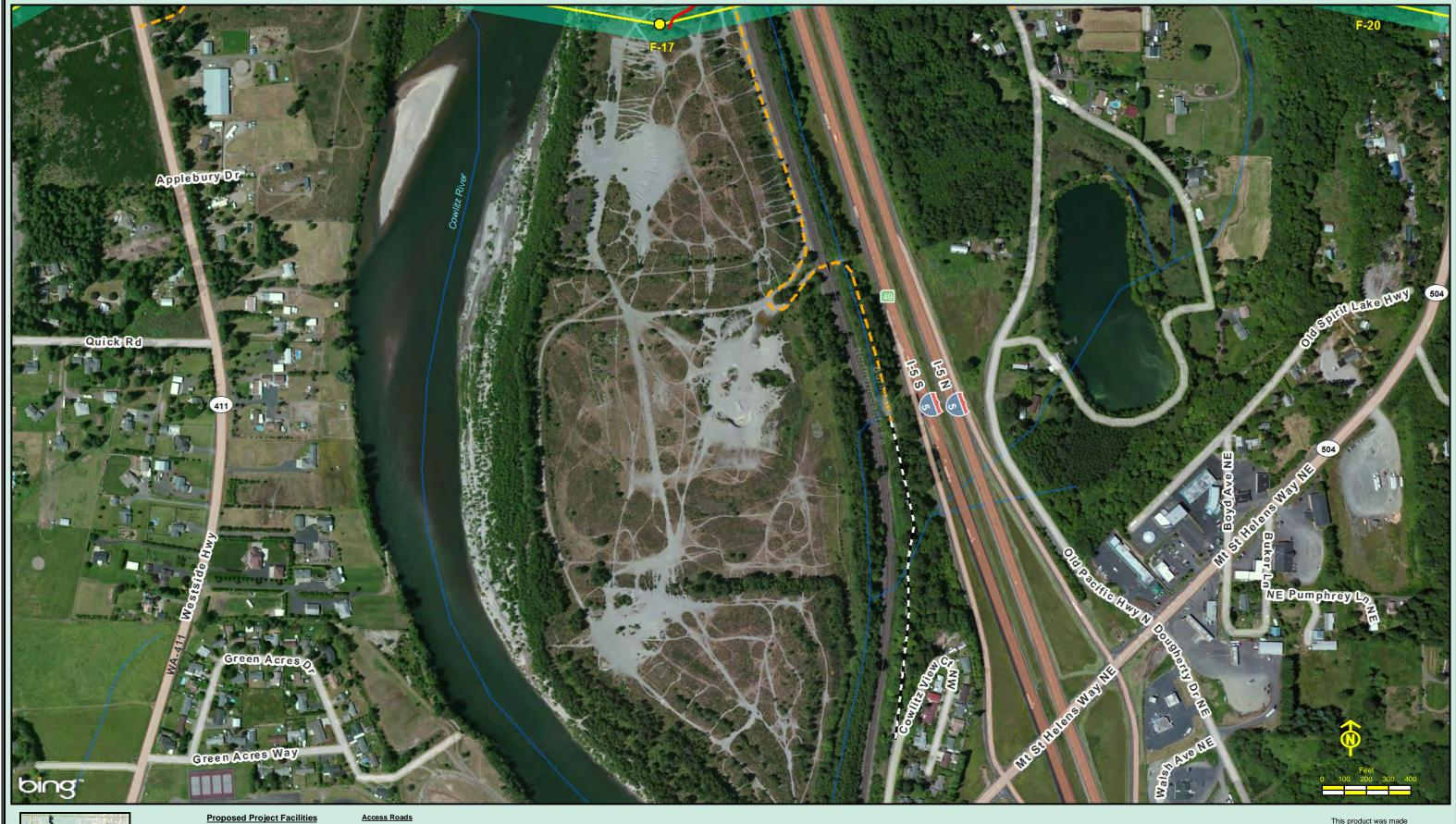
11 of 113

New Right-of-Way

Pulling and Tensioning Site

Mile:







New 500 kV Tower

Page

13 of 113

New 500 kV Transmission Line New Right-of-Way

New Access Roads

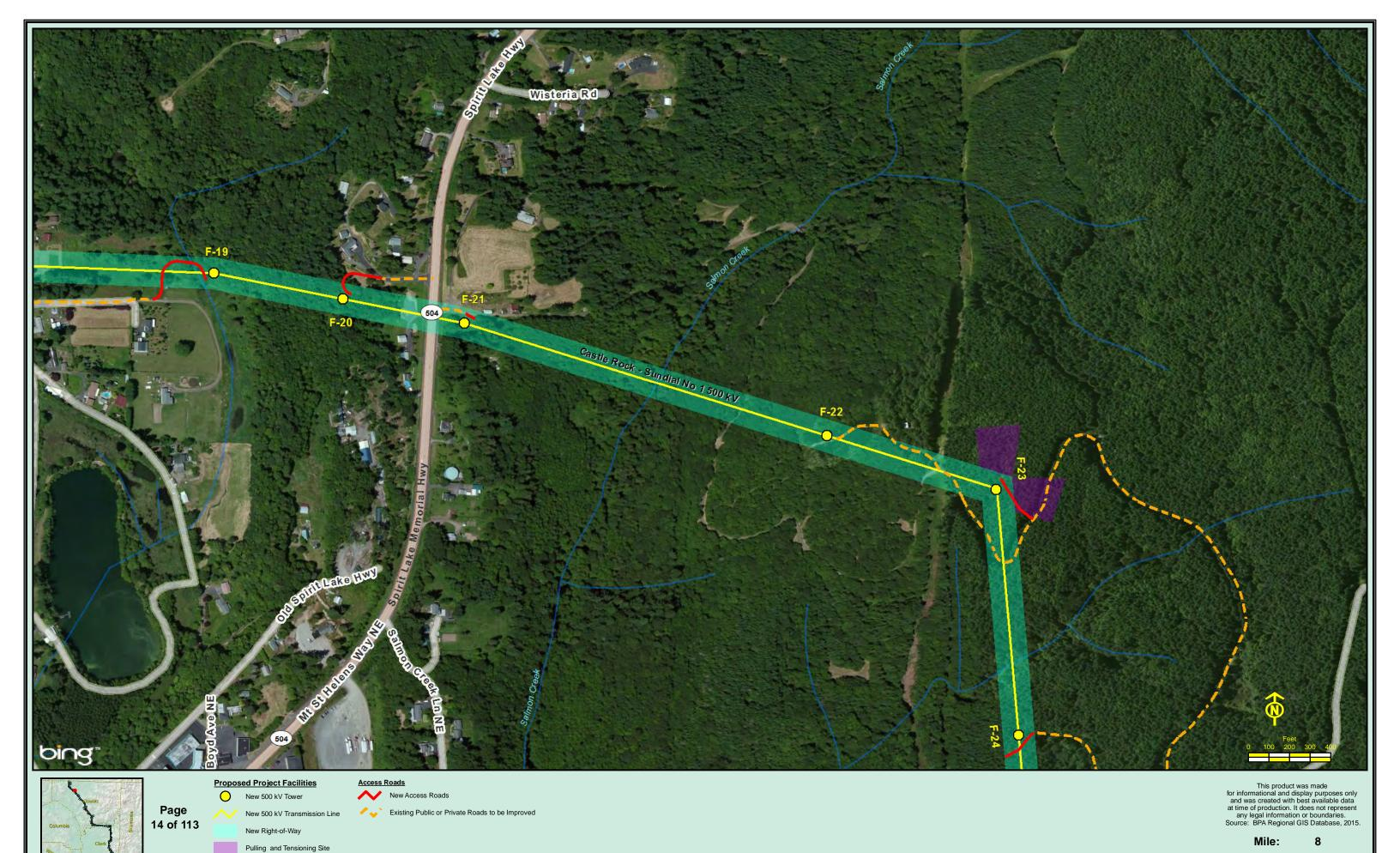
Existing Public or Private Roads to be Improved

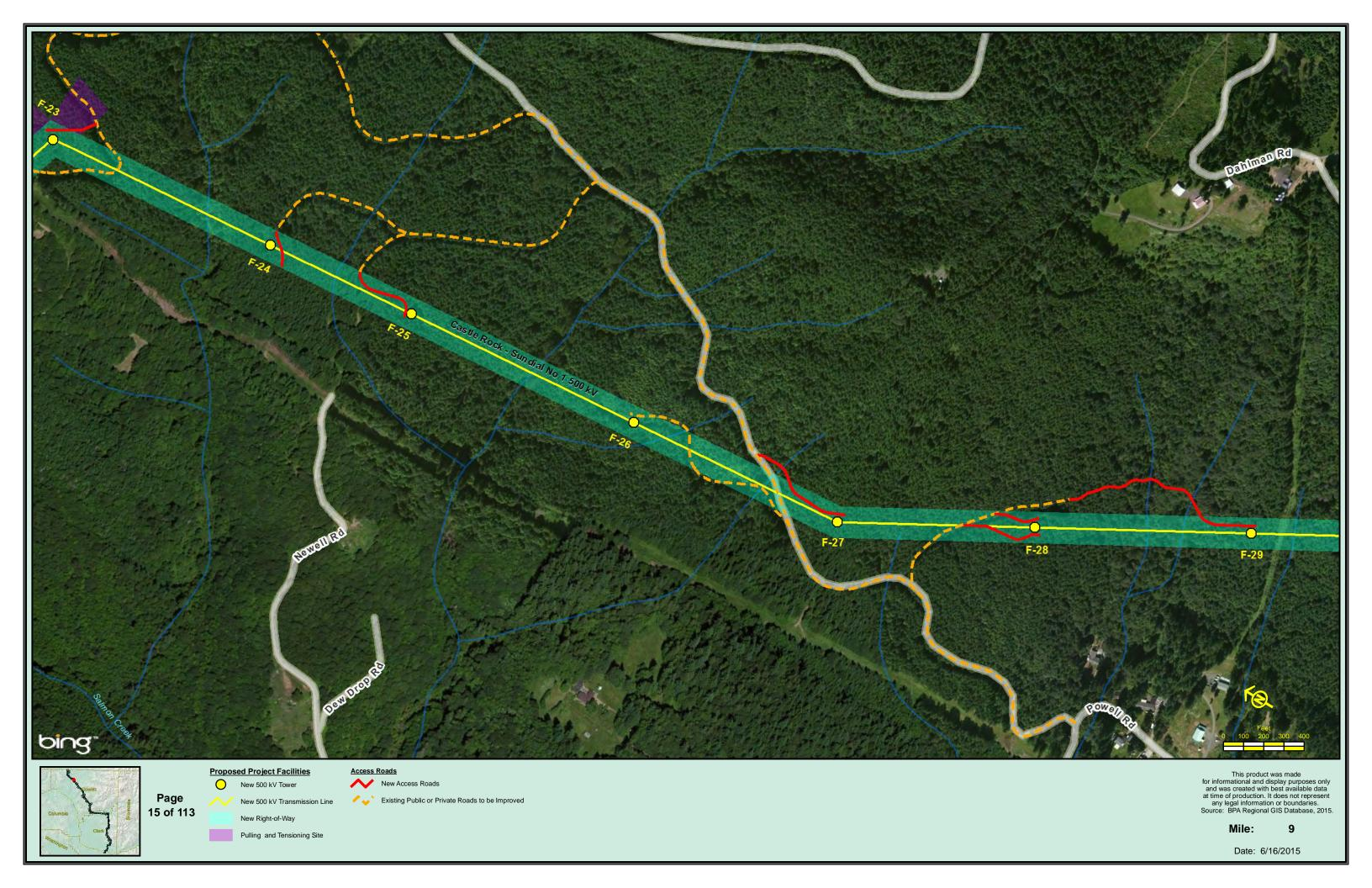
Existing Roads that could be used for Construction

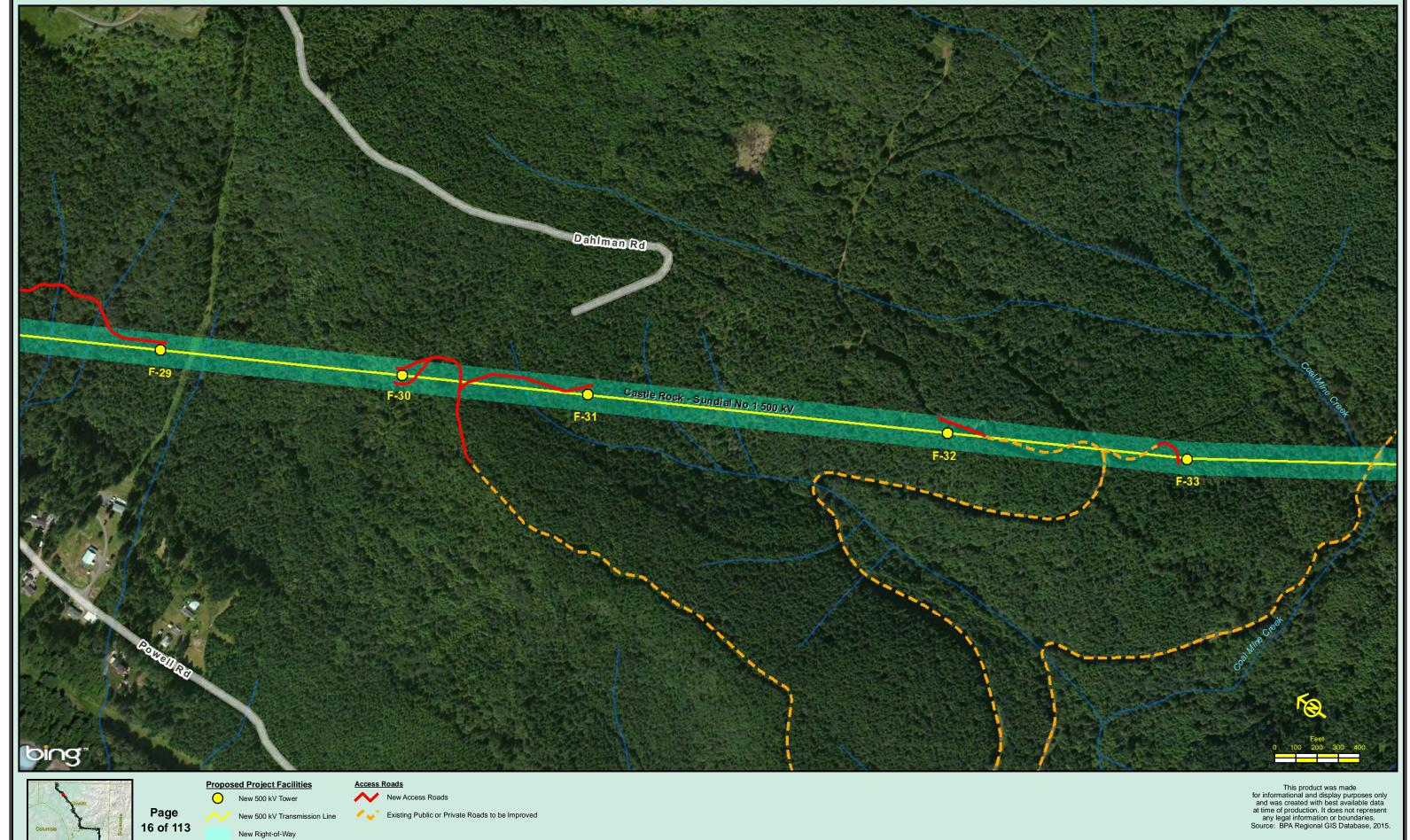
This product was made for informational and display purposes only and was created with best available data at time of production. It does not represent any legal information or boundaries.

Source: BPA Regional GIS Database, 2015.

Mile:







Mile: 10





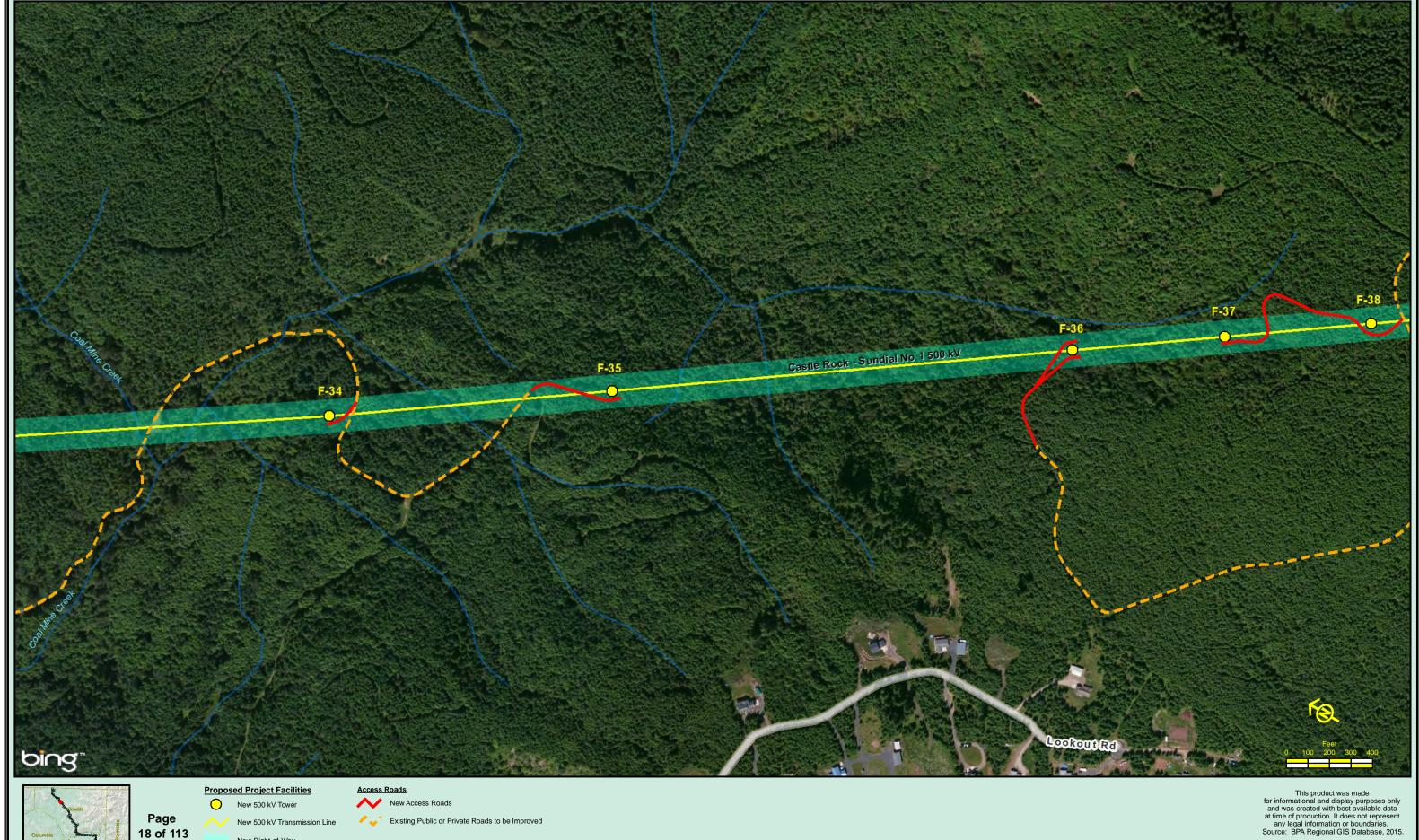
Page

Existing Public or Private Roads to be Improved

This product was made for informational and display purposes only and was created with best available data at time of production. It does not represent any legal information or boundaries.

Source: BPA Regional GIS Database, 2015.

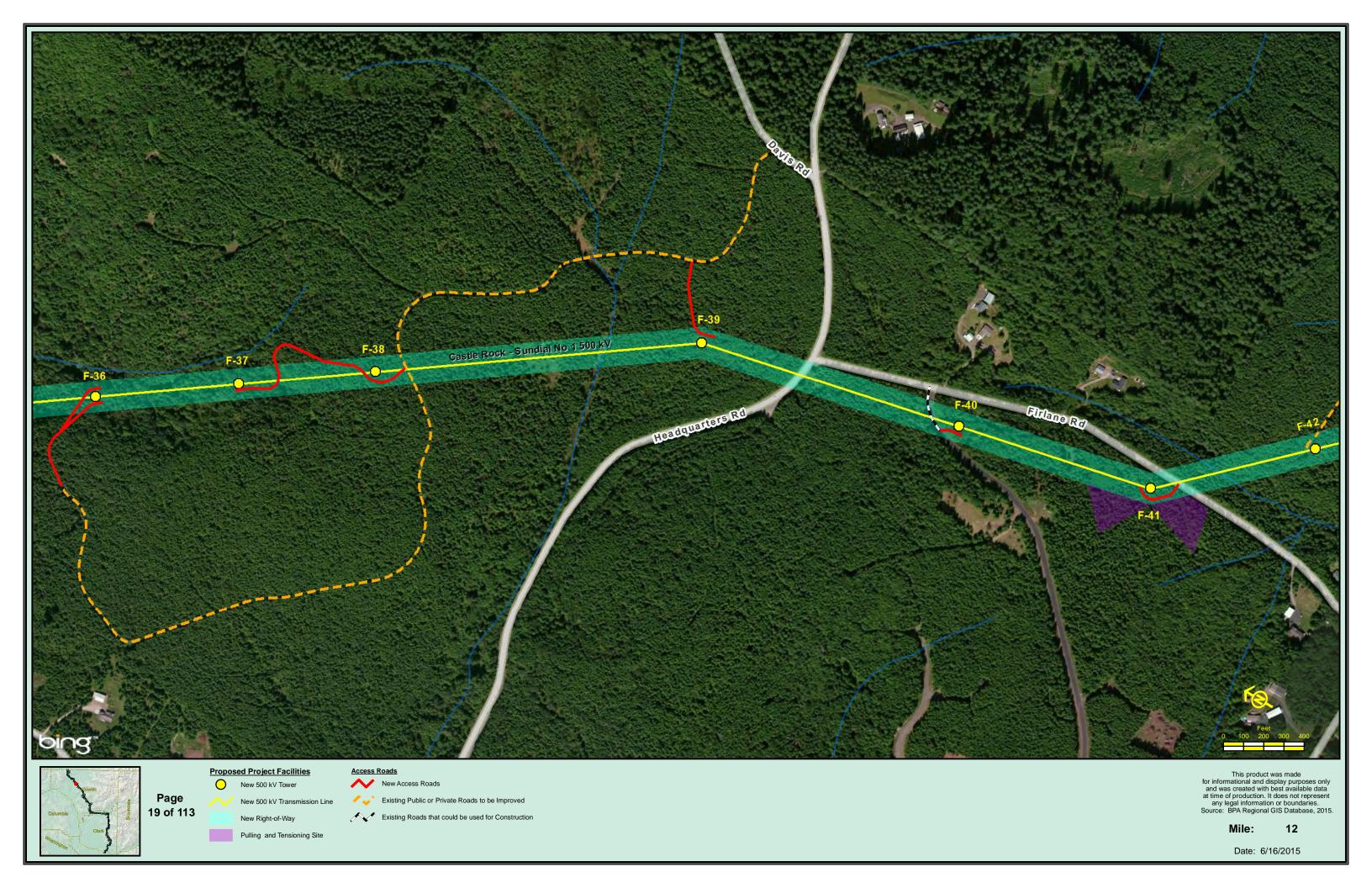
Mile: 10

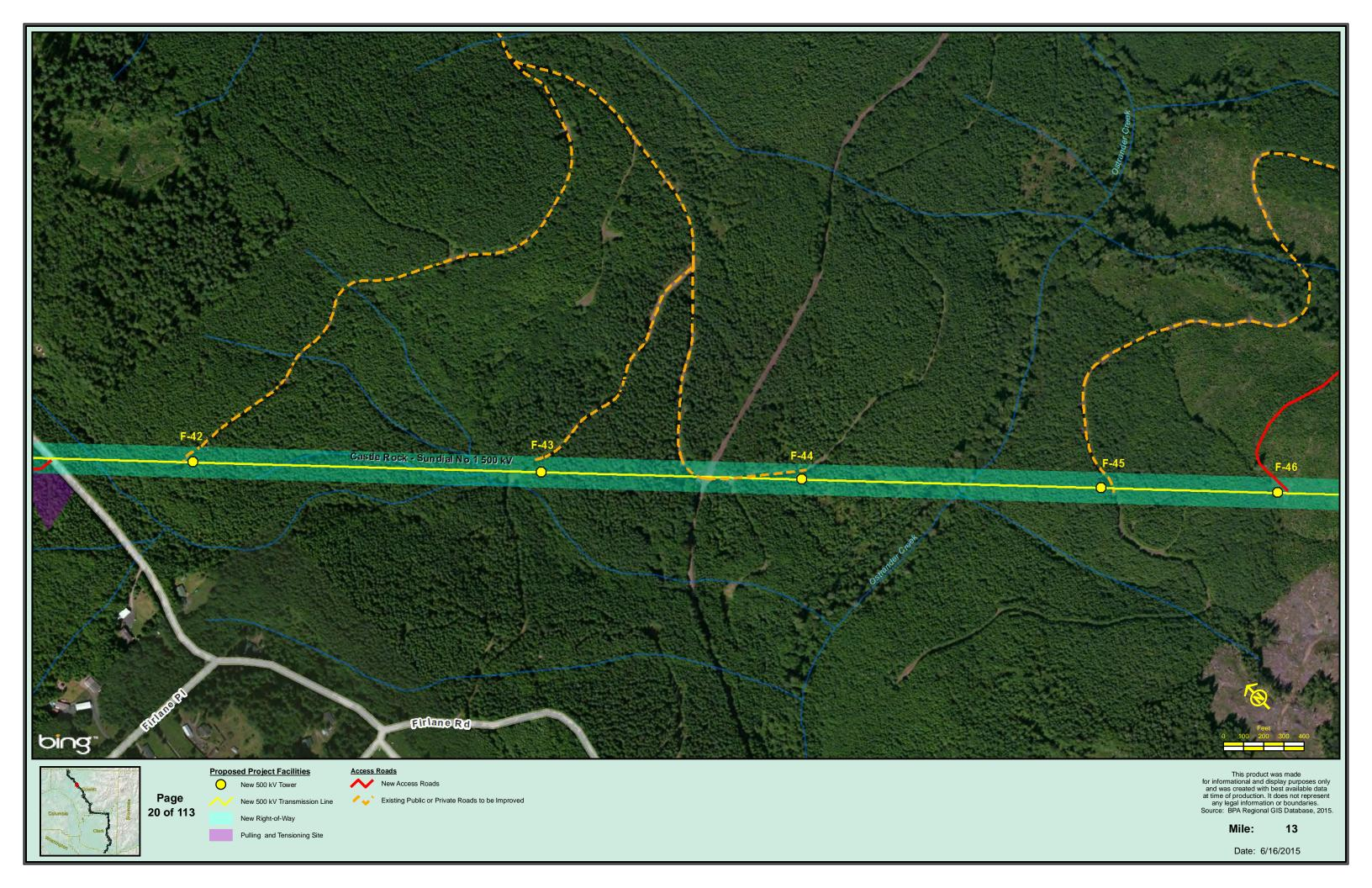


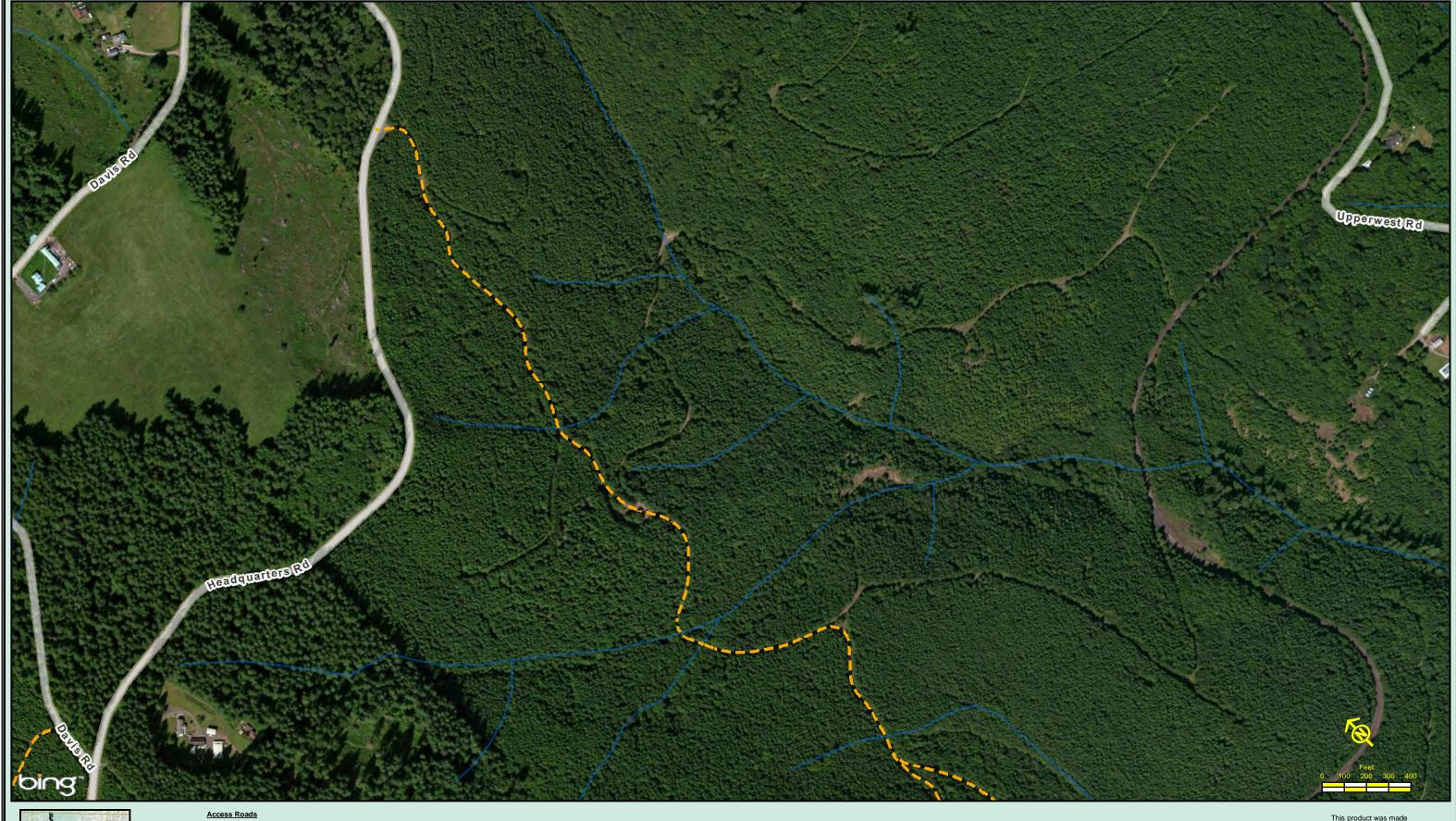
18 of 113

New Right-of-Way

Mile: 11







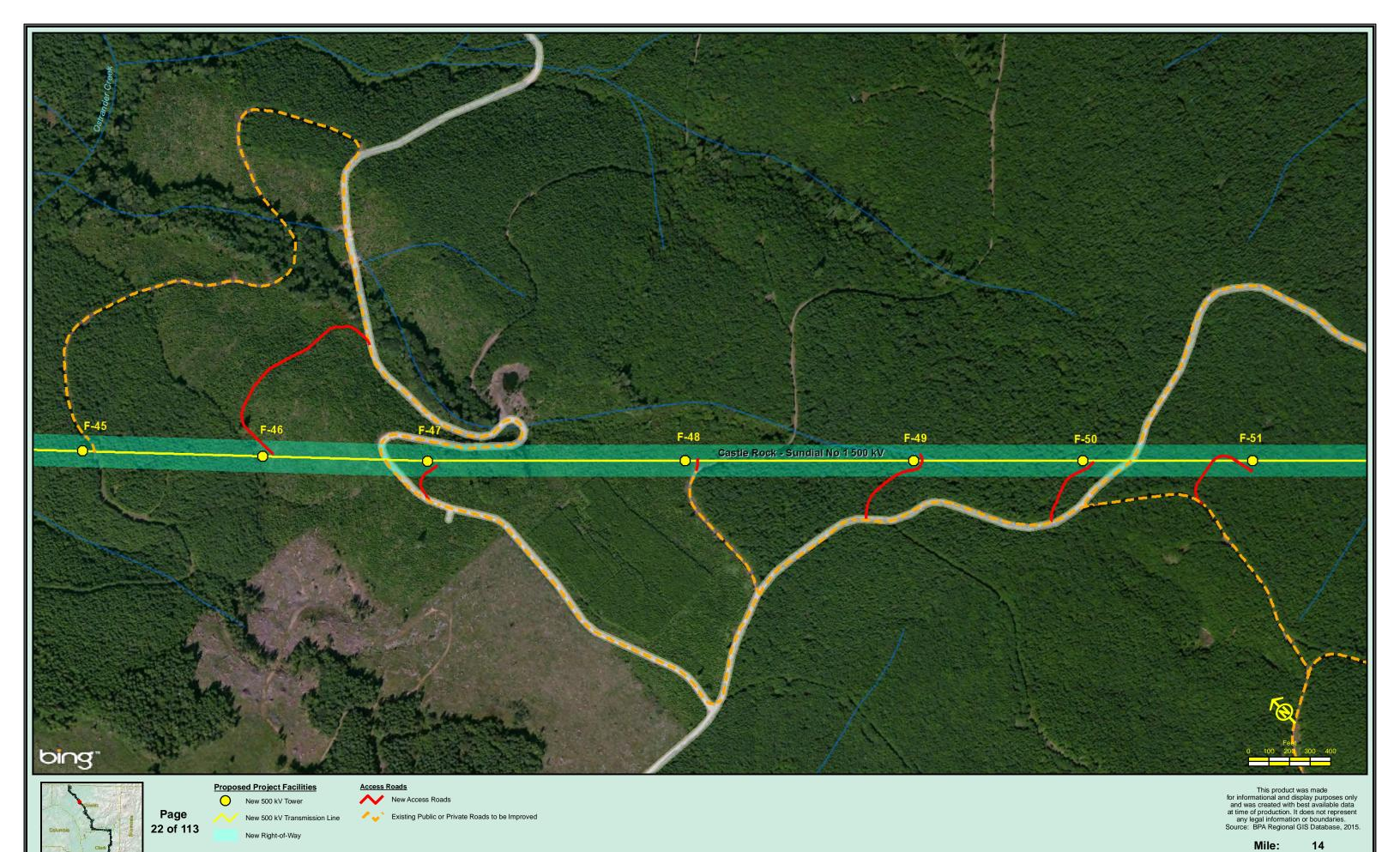


Existing Public or Private Roads to be Improved

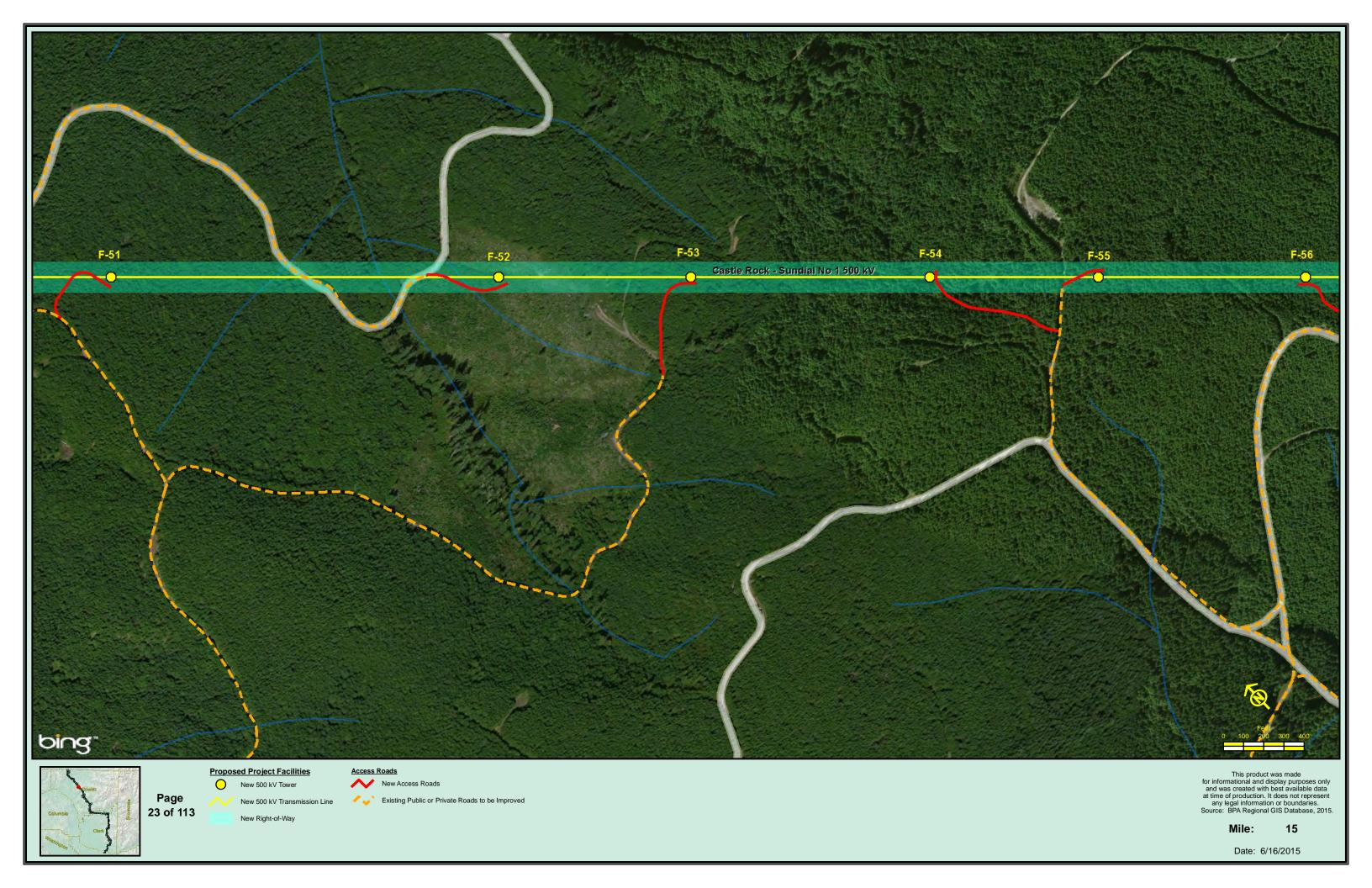
This product was made for informational and display purposes only and was created with best available data at time of production. It does not represent any legal information or boundaries.

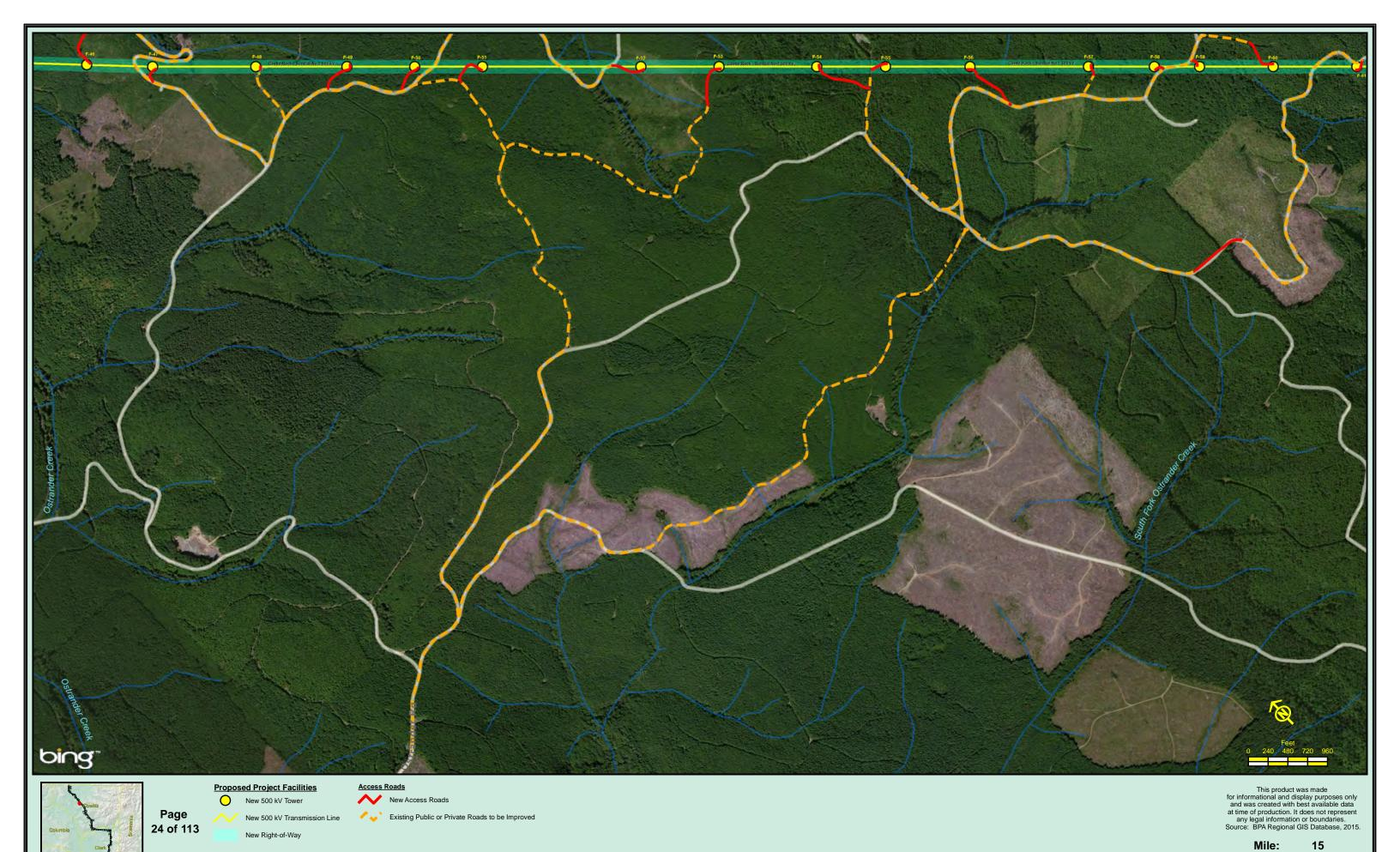
Source: BPA Regional GIS Database, 2015.

Mile: 13

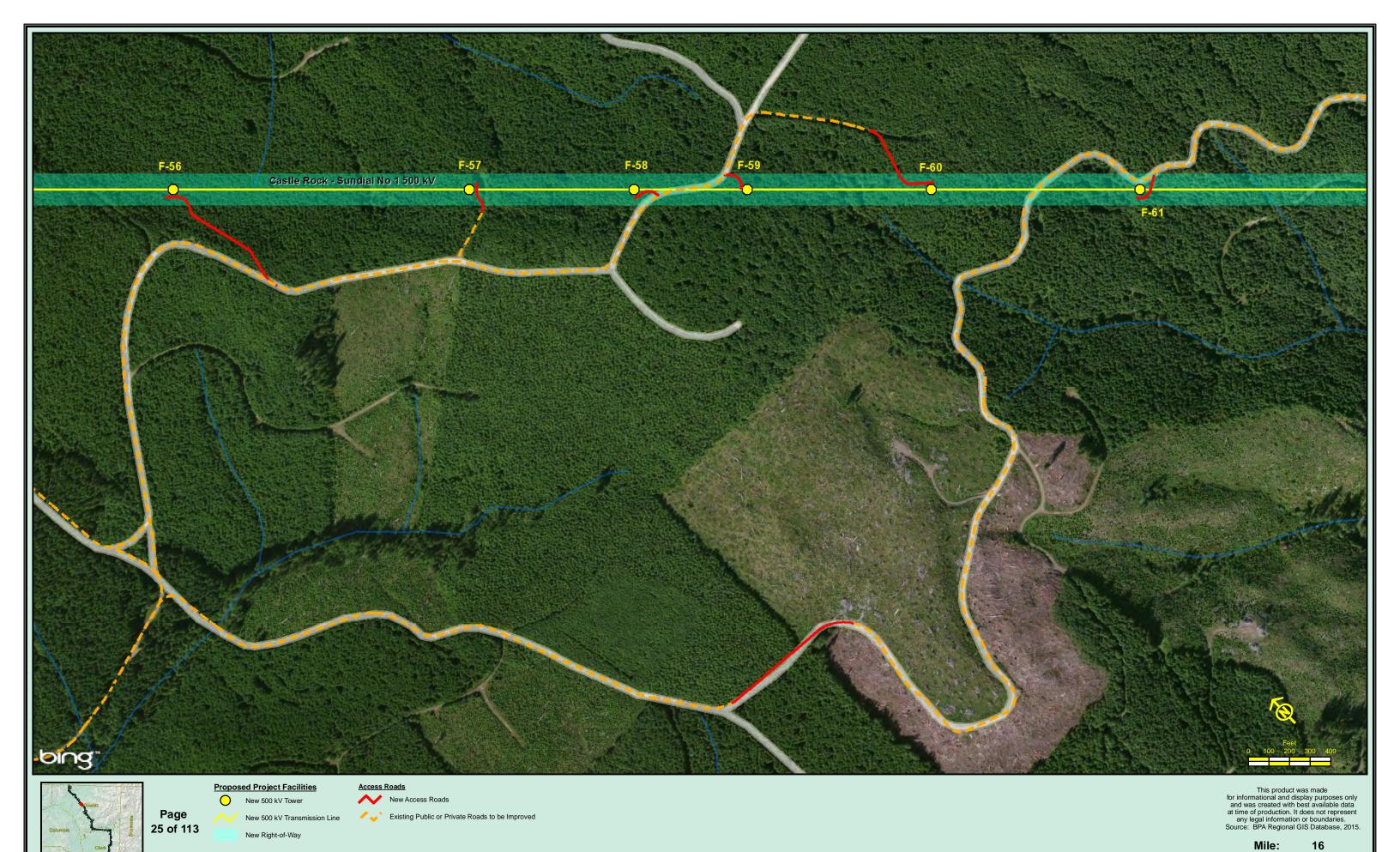


e: 14

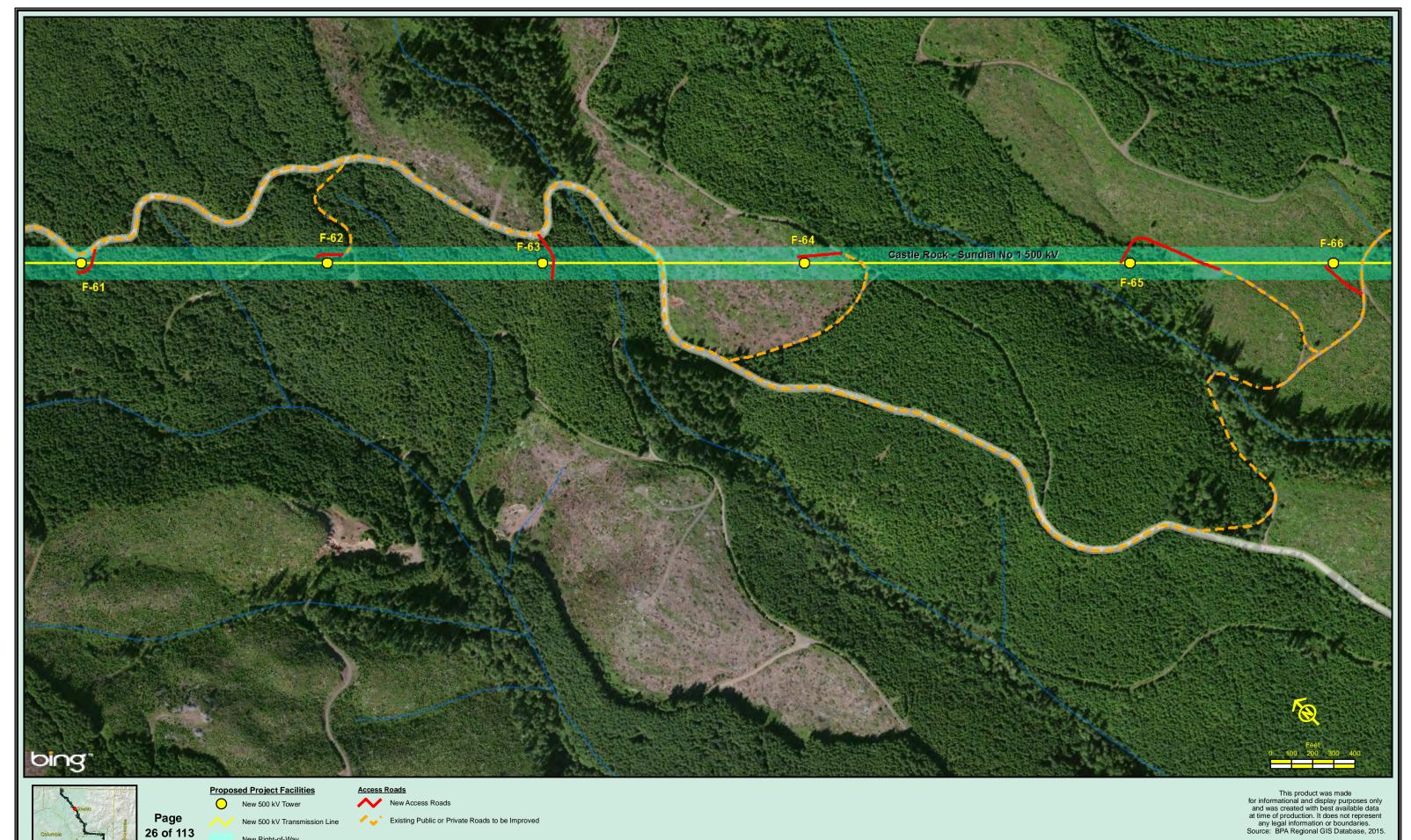




Date: 6/22/2015



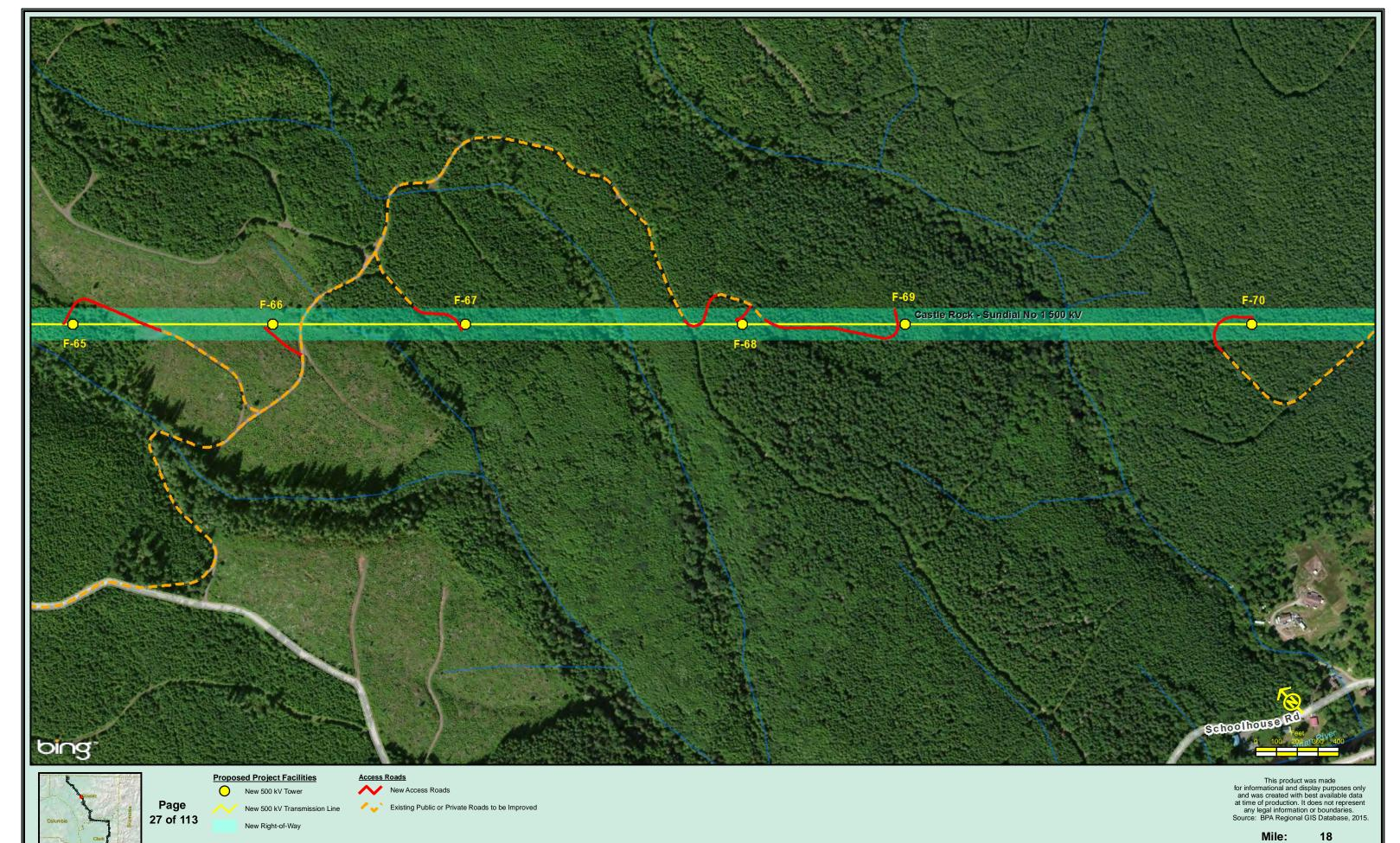
ie: 1



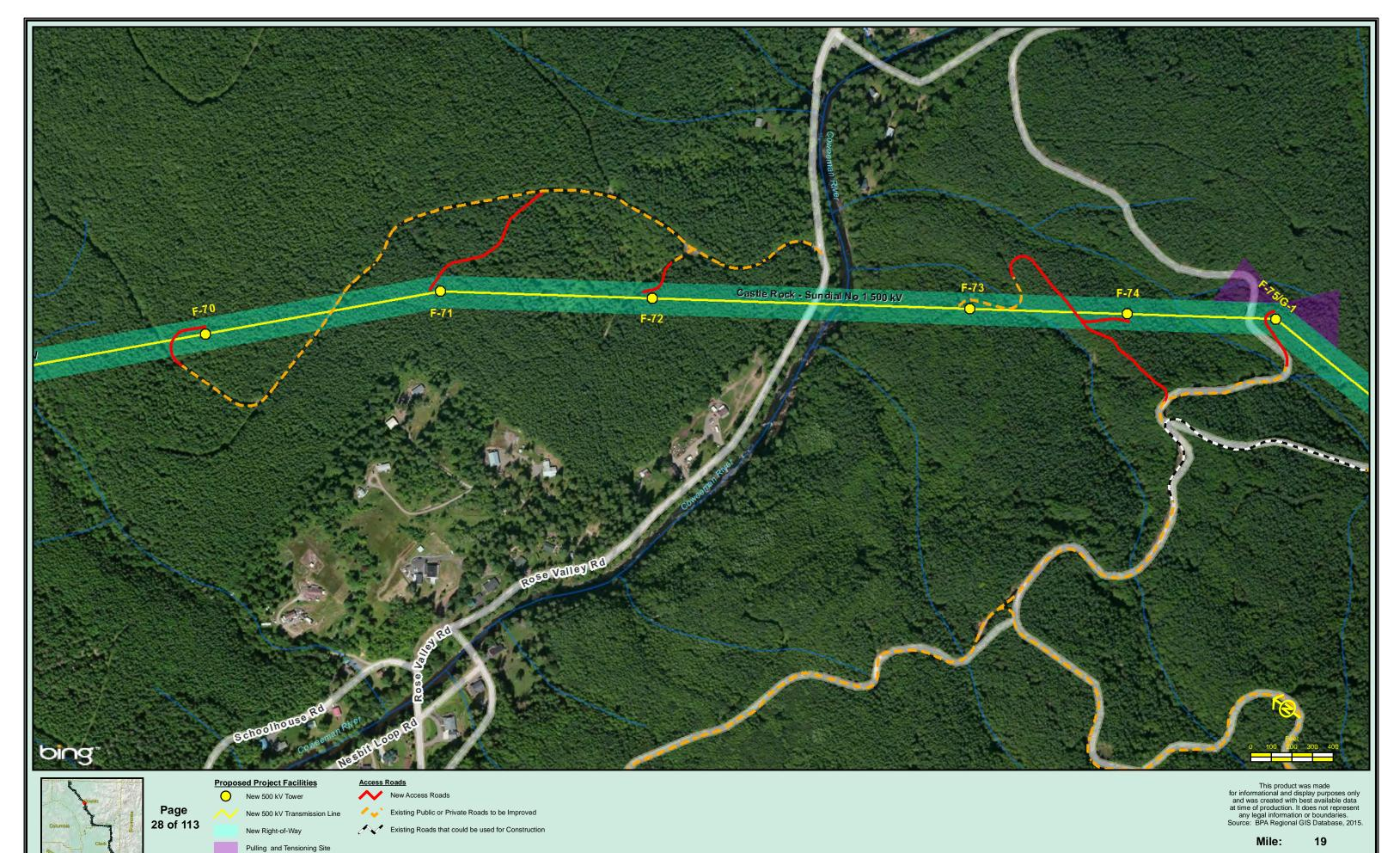
26 of 113

New Right-of-Way

Mile: 17



iie: 1







Page 29 of 113

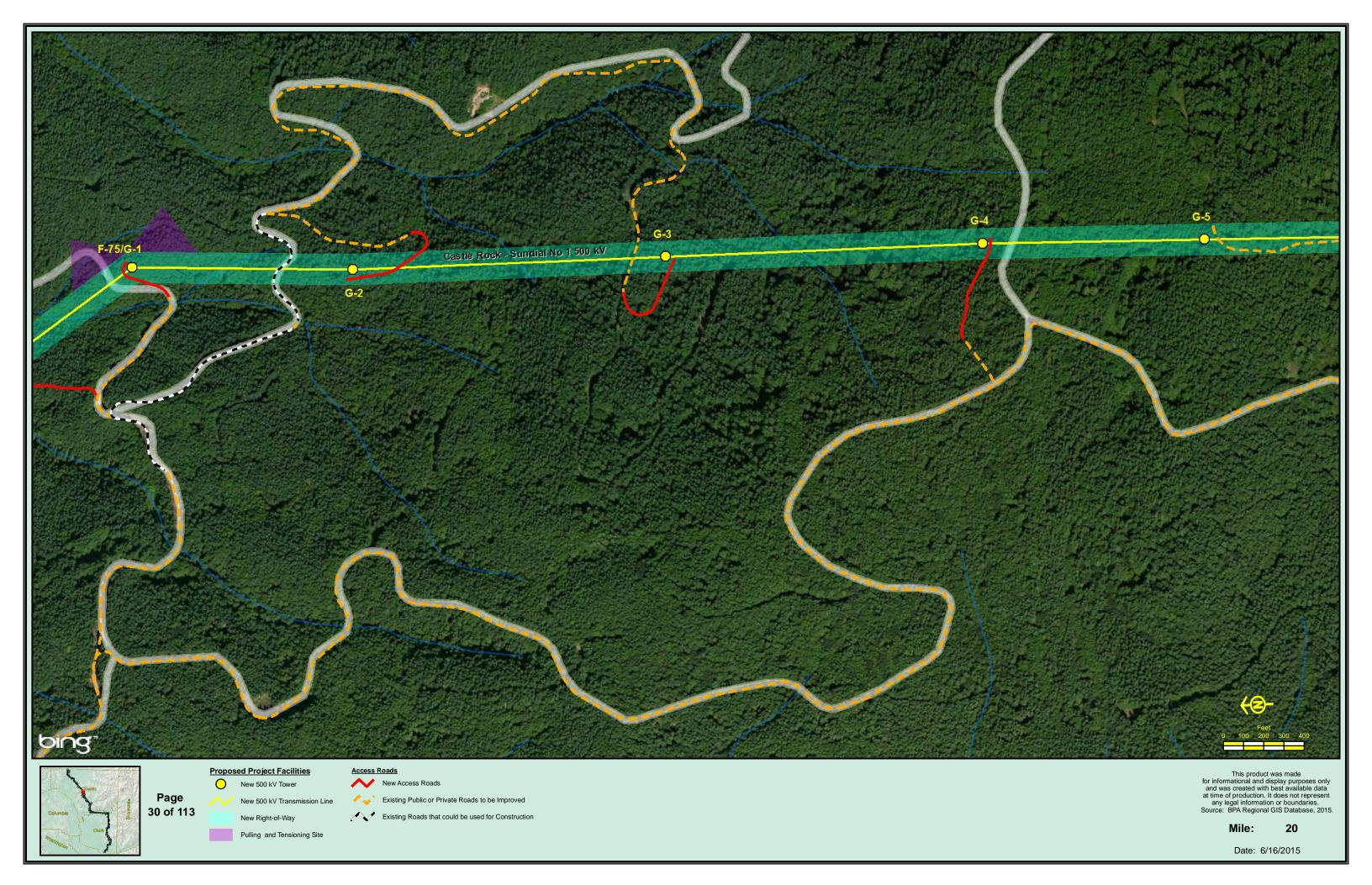
Existing Public or Private Roads to be Improved

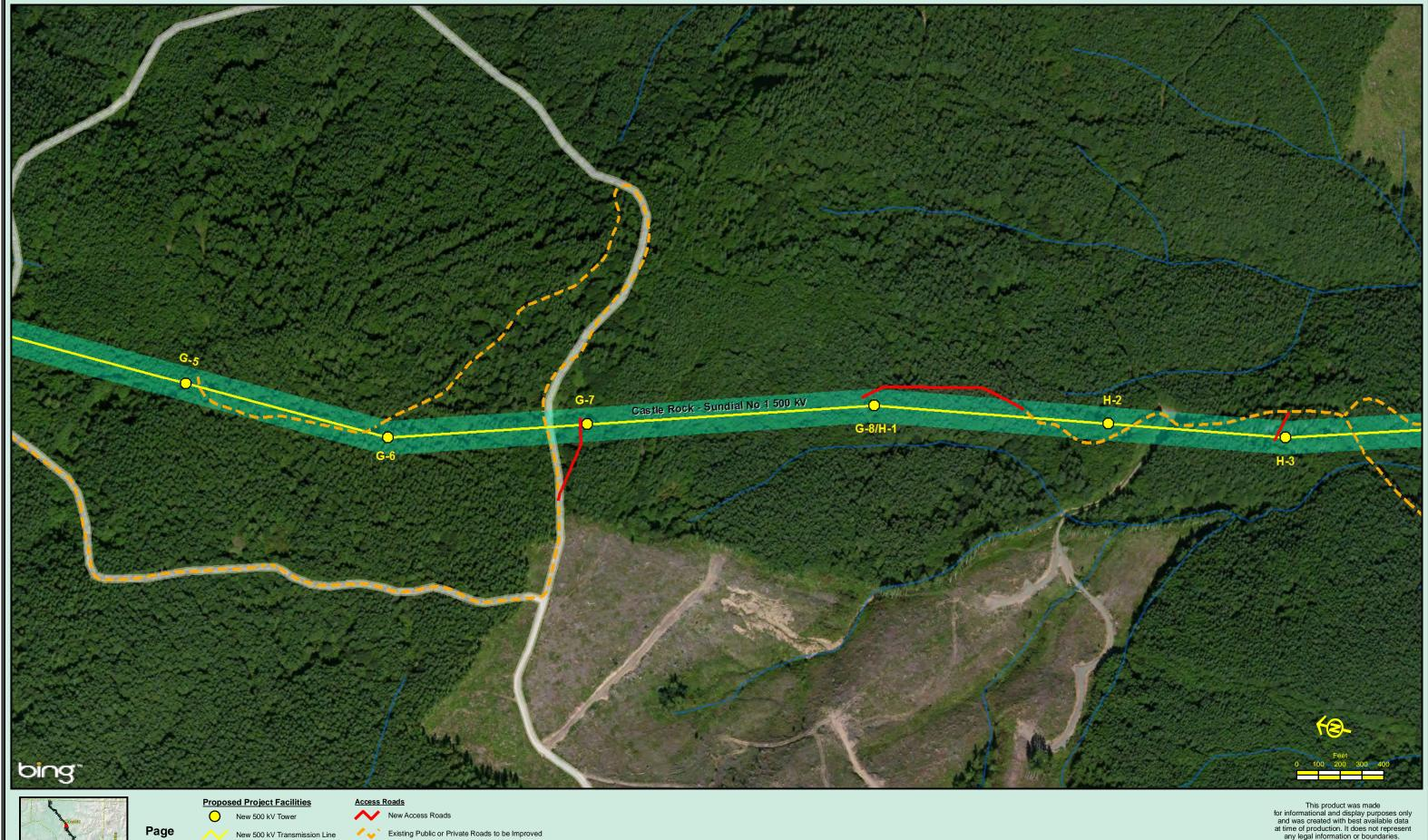
Existing Roads that could be used for Construction

This product was made for informational and display purposes only and was created with best available data at time of production. It does not represent any legal information or boundaries.

Source: BPA Regional GIS Database, 2015.

Mile: 19





Existing Public or Private Roads to be Improved

New 500 kV Transmission Line

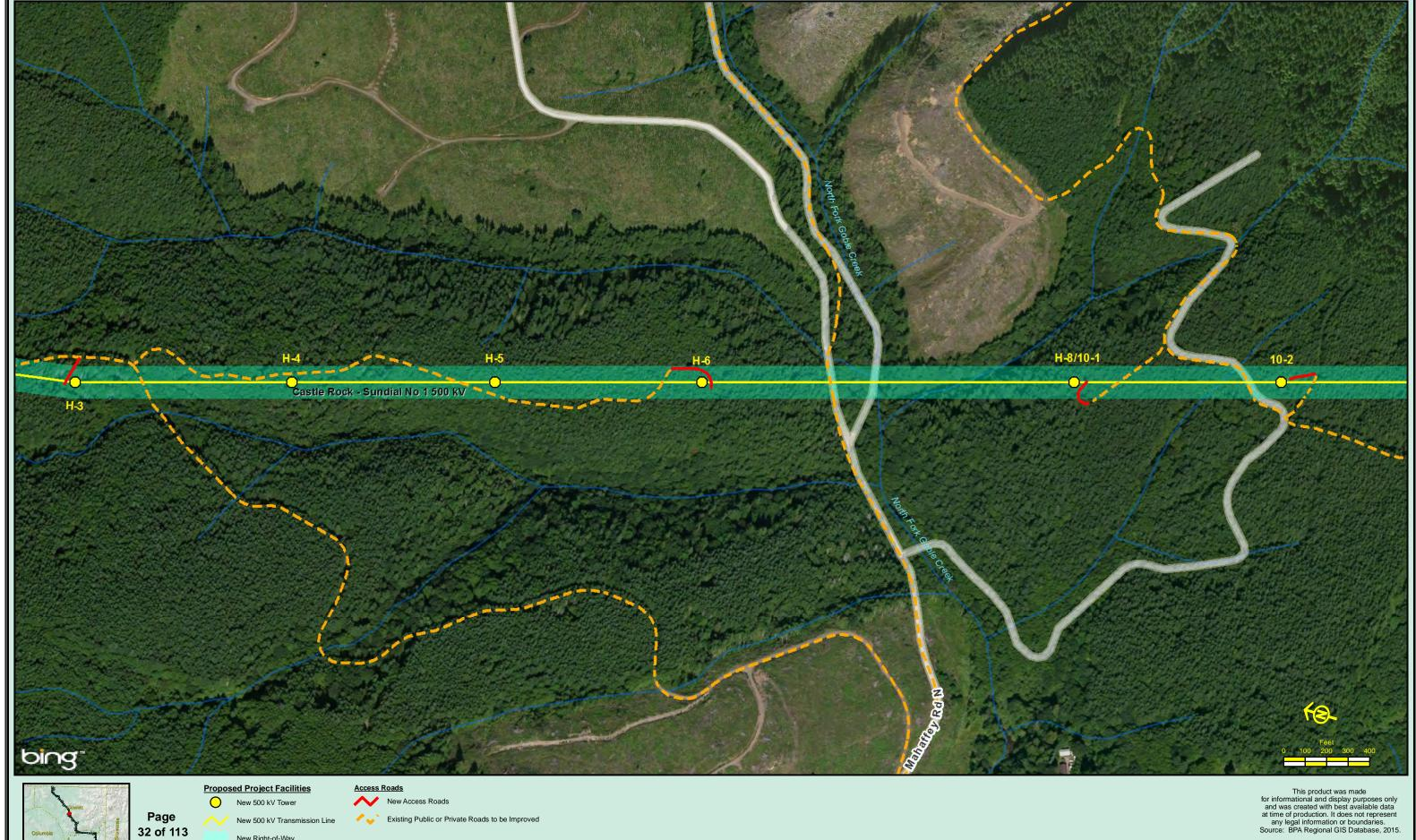
New Right-of-Way

31 of 113

This product was made for informational and display purposes only and was created with best available data at time of production. It does not represent any legal information or boundaries.

Source: BPA Regional GIS Database, 2015.

Mile: 21



New Right-of-Way

Mile: 22



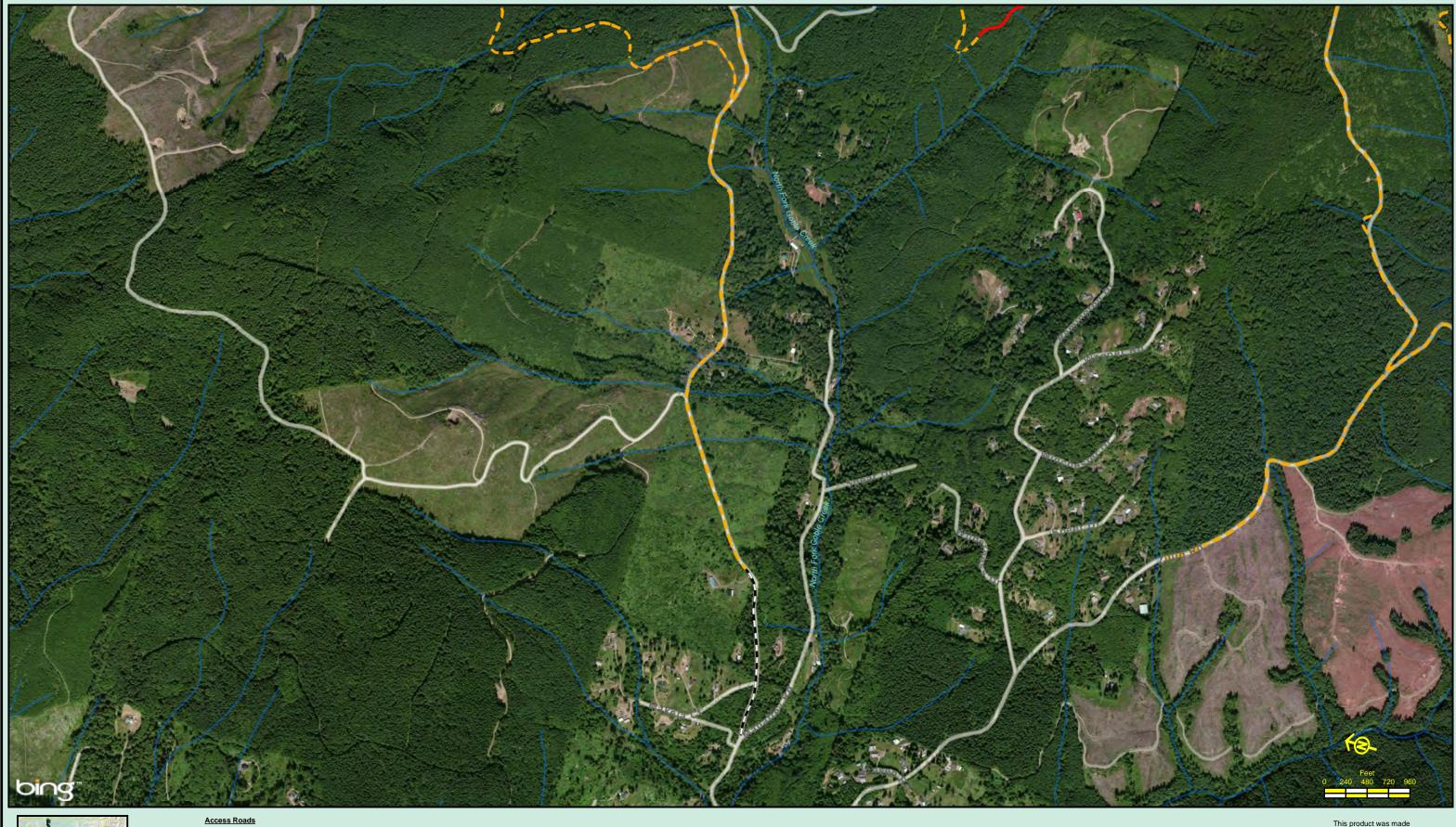


Existing Public or Private Roads to be Improved

This product was made for informational and display purposes only and was created with best available data at time of production. It does not represent any legal information or boundaries.

Source: BPA Regional GIS Database, 2015.

Mile: 22



New Access Roads

Page

Existing Public or Private Roads to be Improved

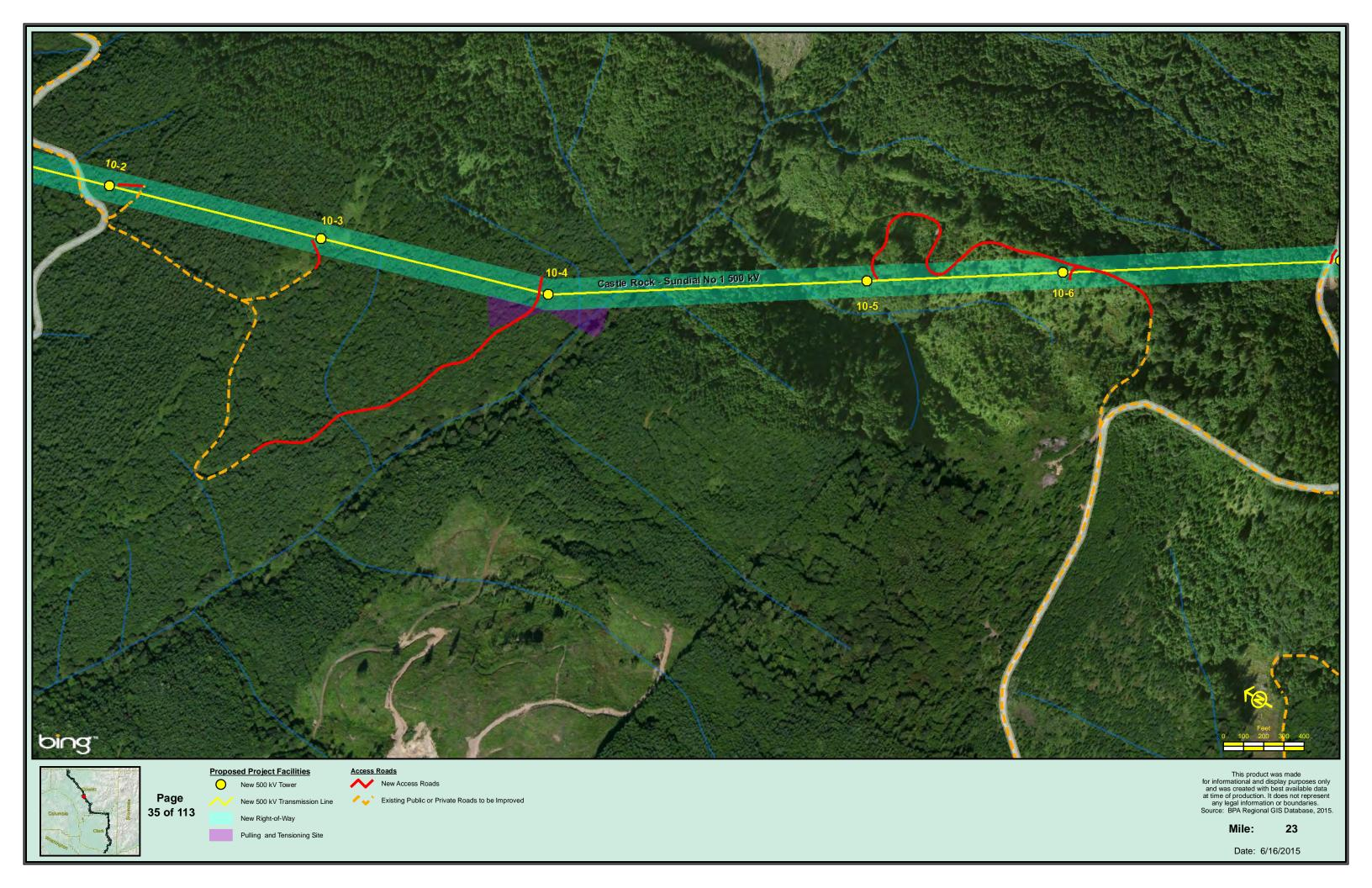
34 of 113 Existing Roads that could be used for Construction

This product was made for informational and display purposes only and was created with best available data at time of production. It does not represent any legal information or boundaries.

Source: BPA Regional GIS Database, 2015.

Mile: 22

Date: 6/22/2015







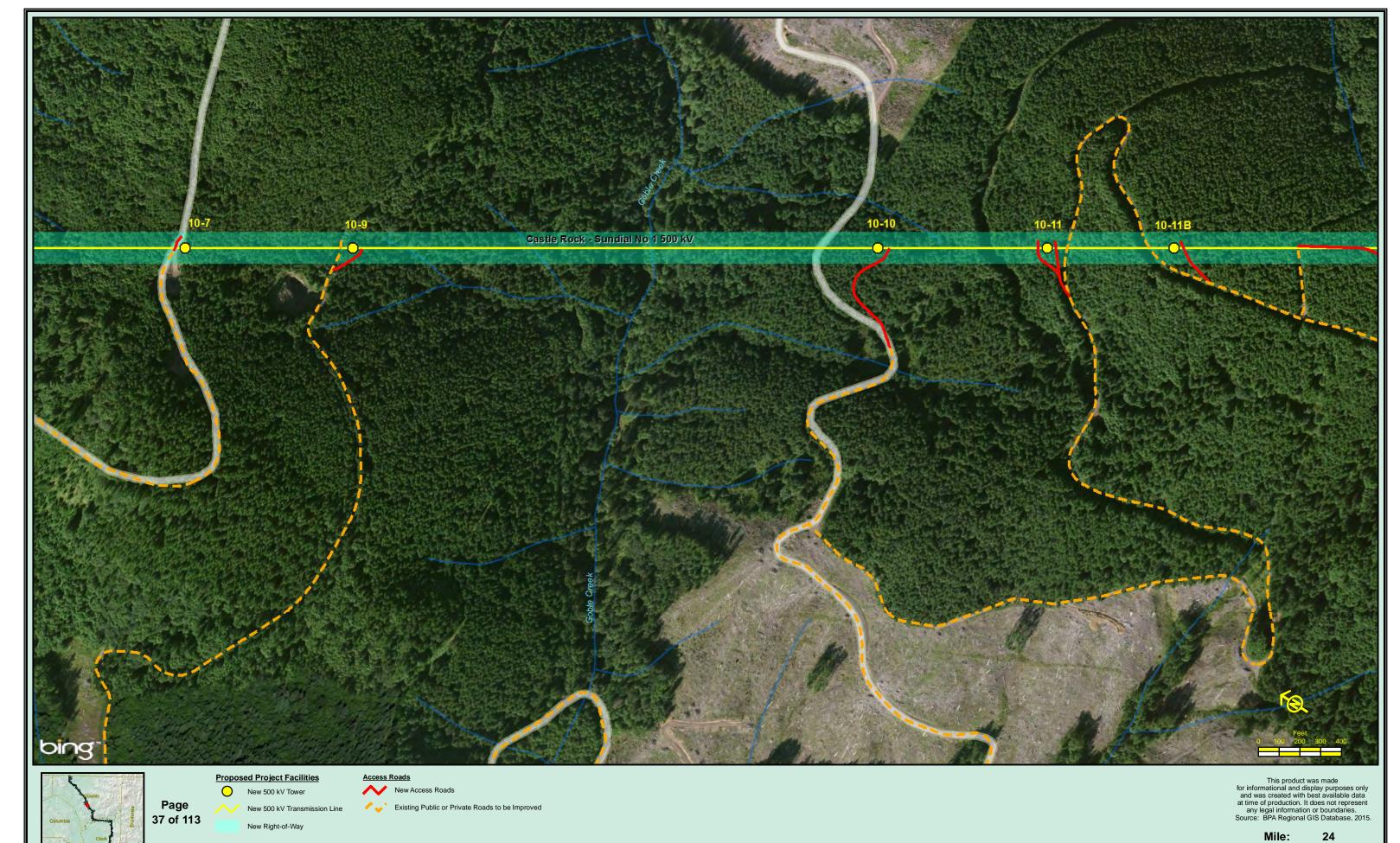
Access Roads

Page 36 of 113 Existing Public or Private Roads to be Improved

This product was made for informational and display purposes only and was created with best available data at time of production. It does not represent any legal information or boundaries.

Source: BPA Regional GIS Database, 2015.

Mile: 23



. . .





Access Roads

Page

Existing Public or Private Roads to be Improved

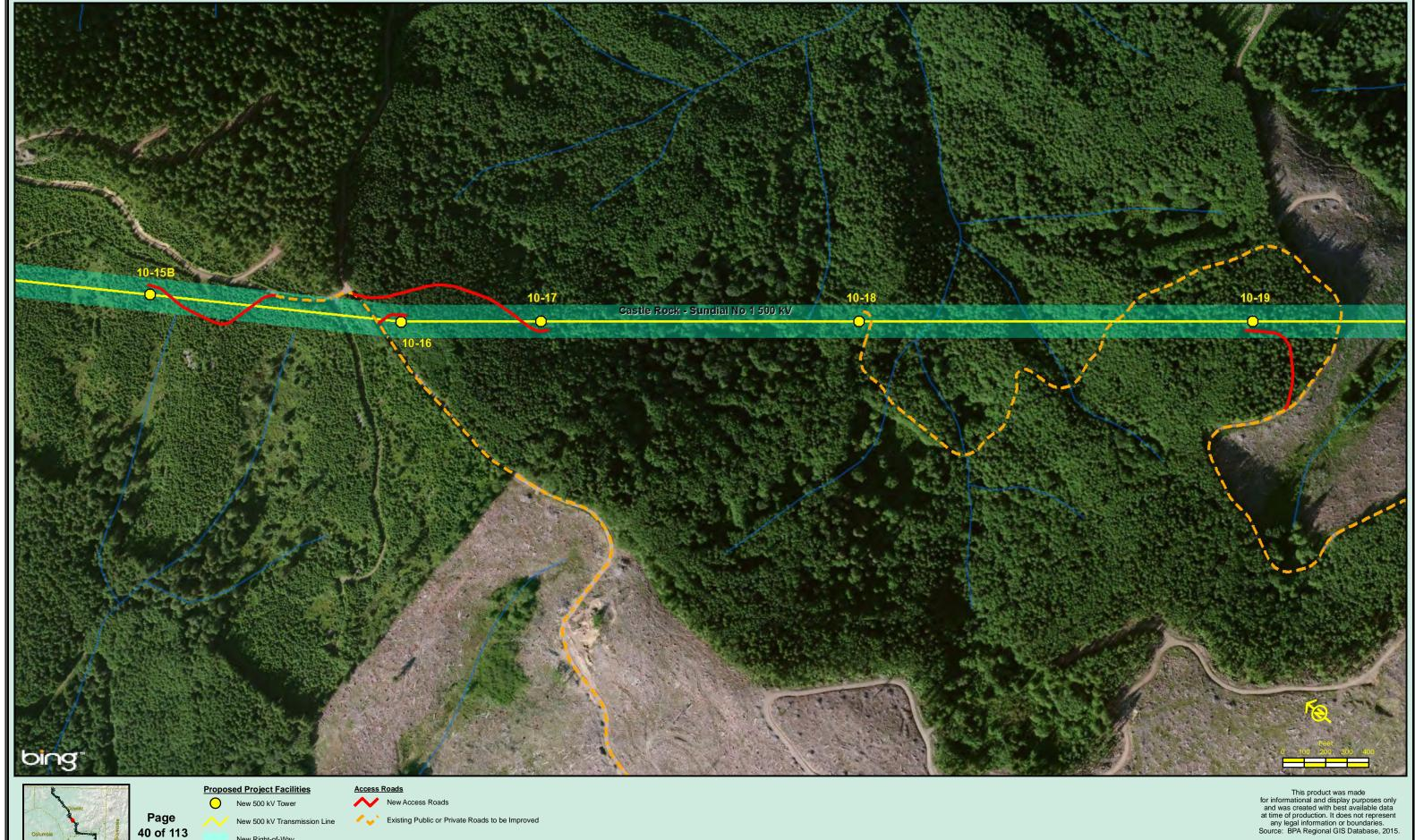
This product was made for informational and display purposes only and was created with best available data at time of production. It does not represent any legal information or boundaries.

Source: BPA Regional GIS Database, 2015.

Mile: 24



25



New Right-of-Way

Mile: 26



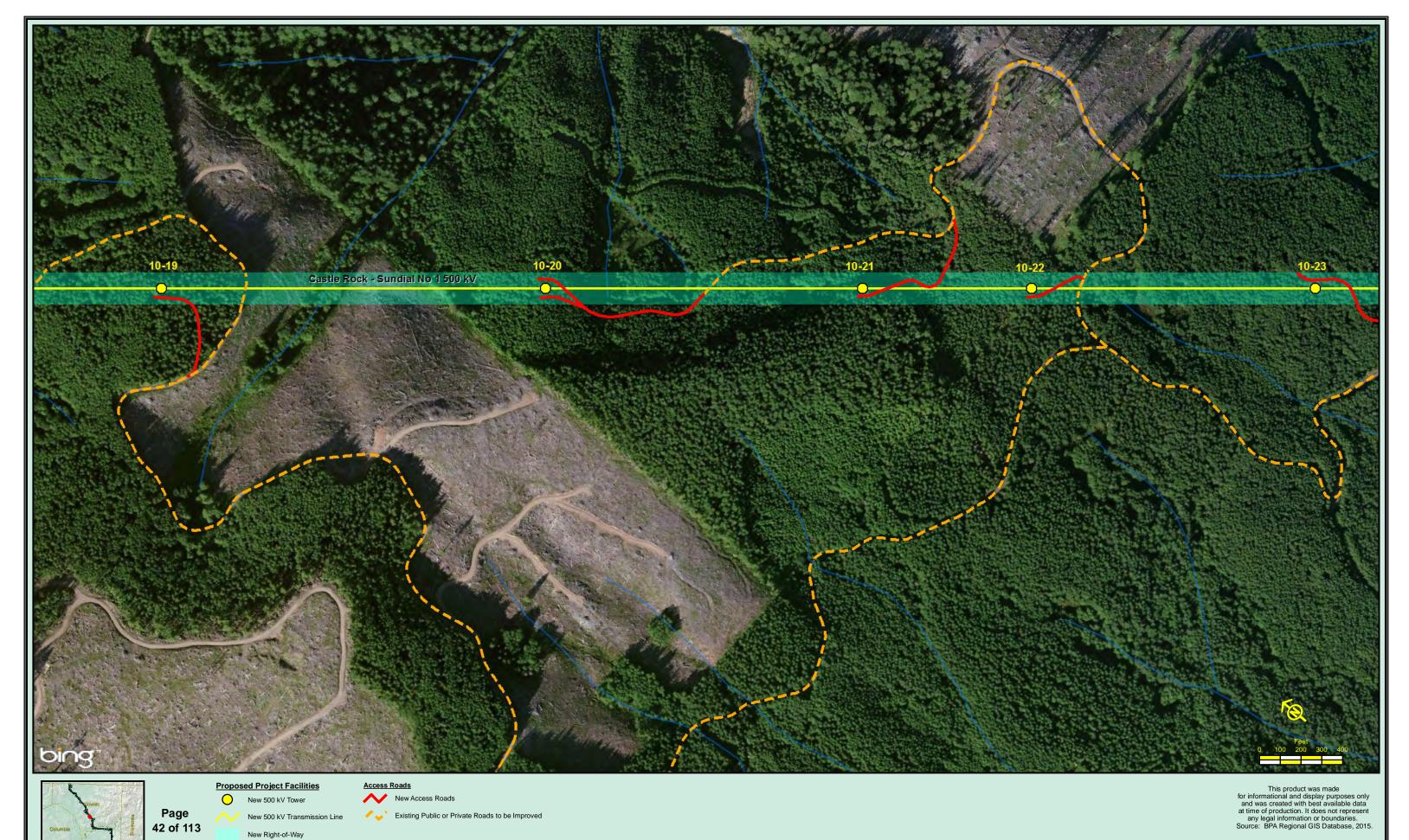


Existing Public or Private Roads to be Improved

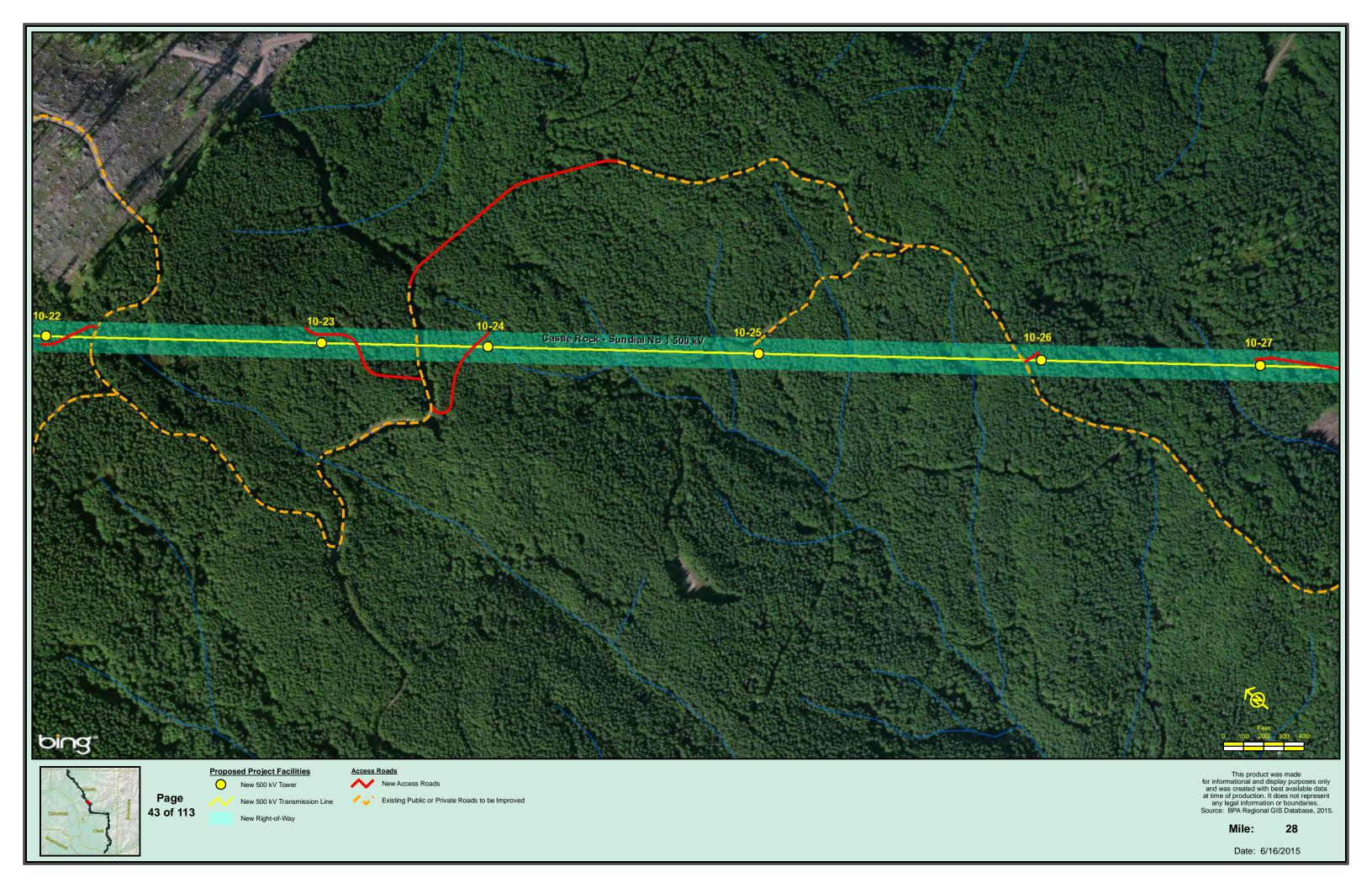
This product was made for informational and display purposes only and was created with best available data at time of production. It does not represent any legal information or boundaries.

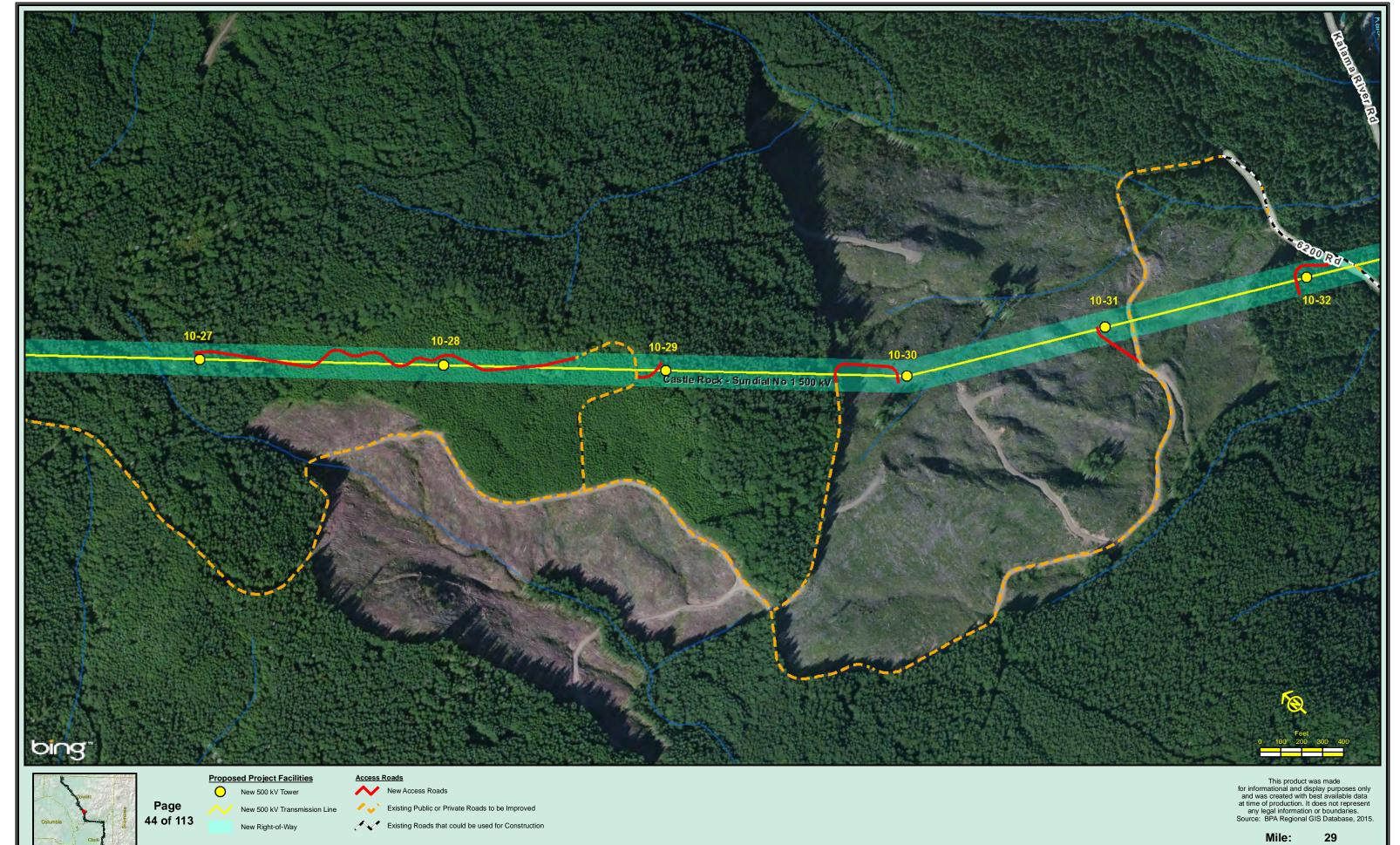
Source: BPA Regional GIS Database, 2015.

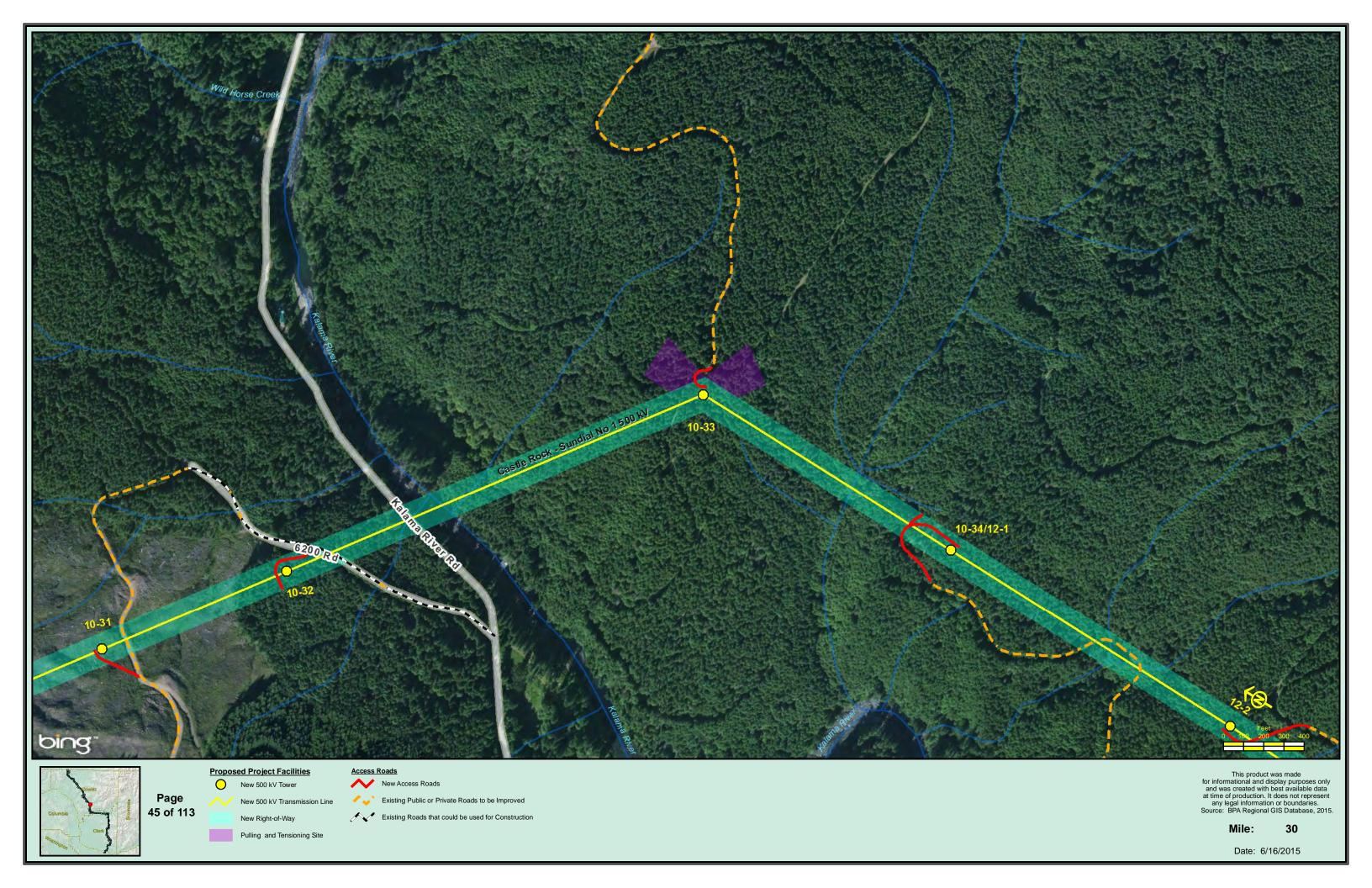
Mile: 26

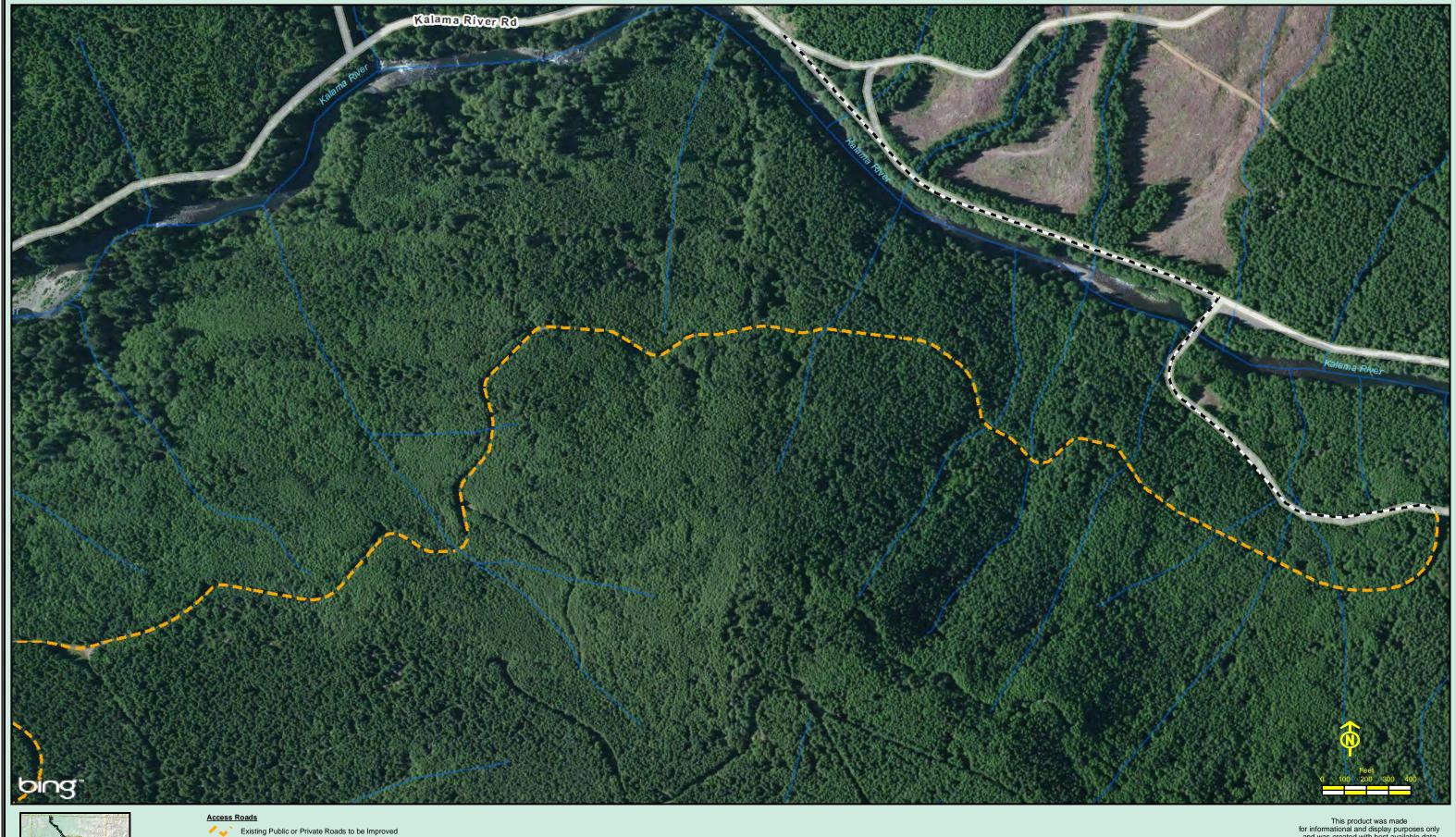


Mile: 27









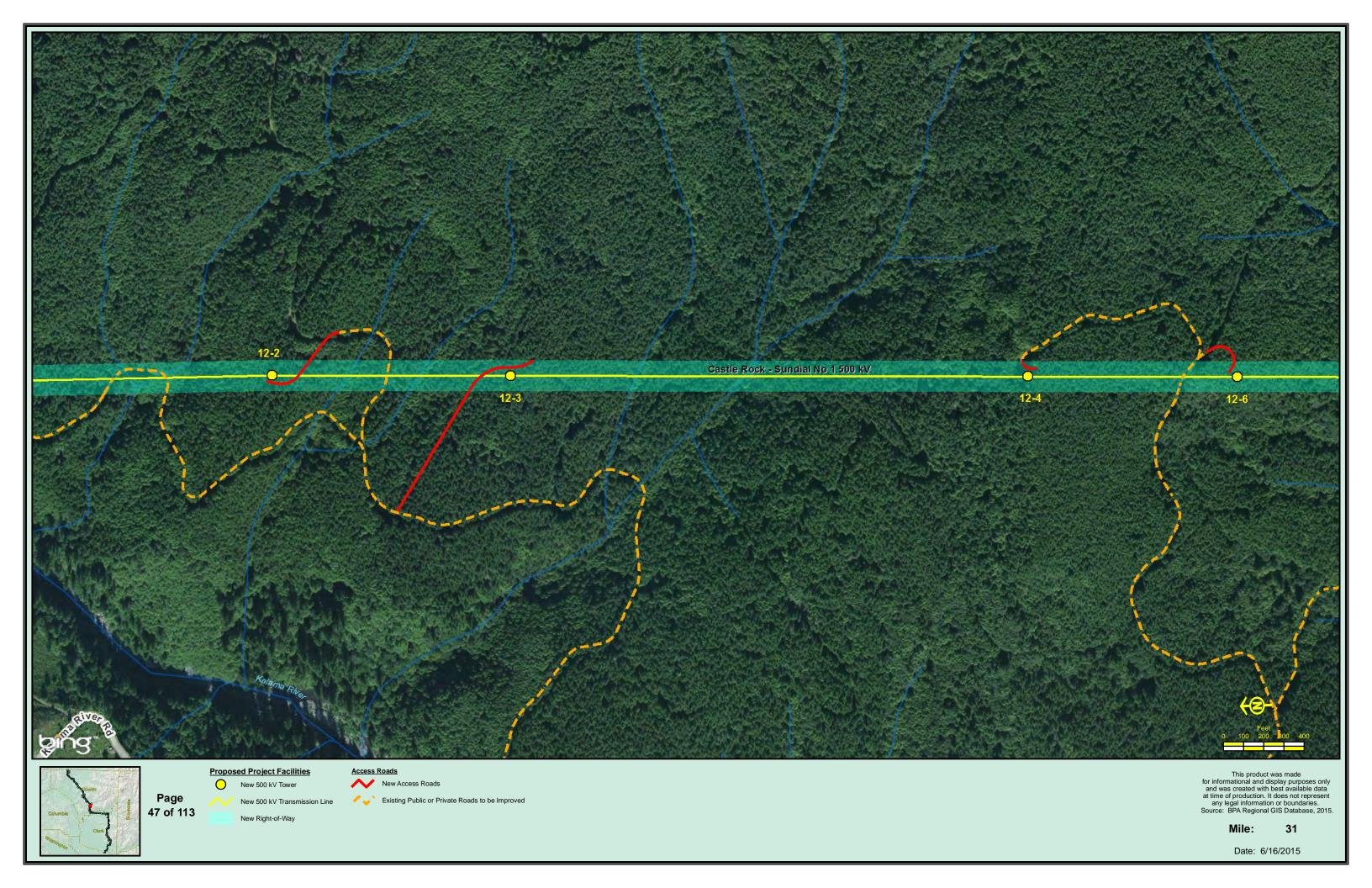
Page

Existing Roads that could be used for Construction

This product was made for informational and display purposes only and was created with best available data at time of production. It does not represent any legal information or boundaries.

Source: BPA Regional GIS Database, 2015.

Mile: 30





Page

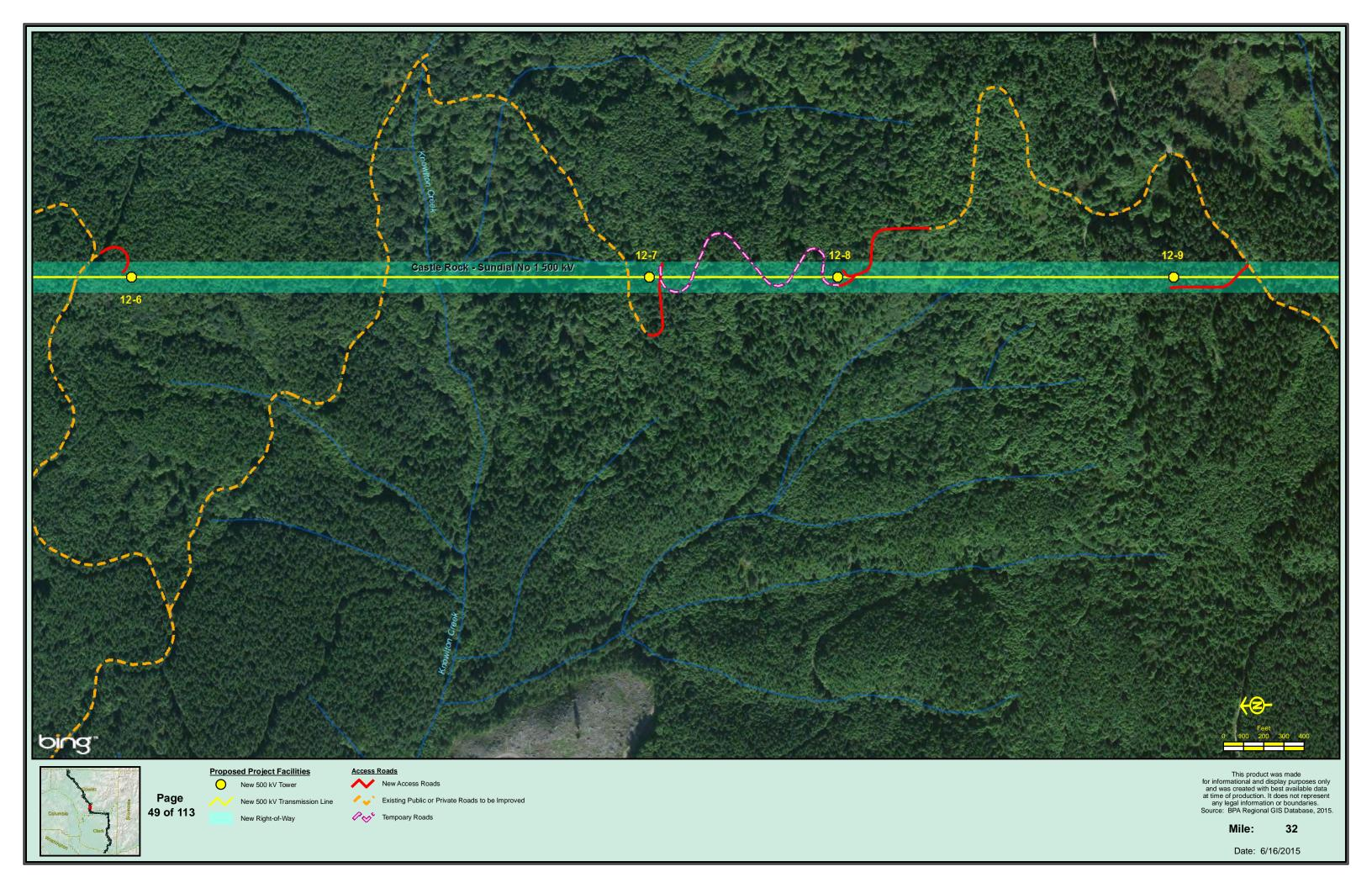
Existing Public or Private Roads to be Improved

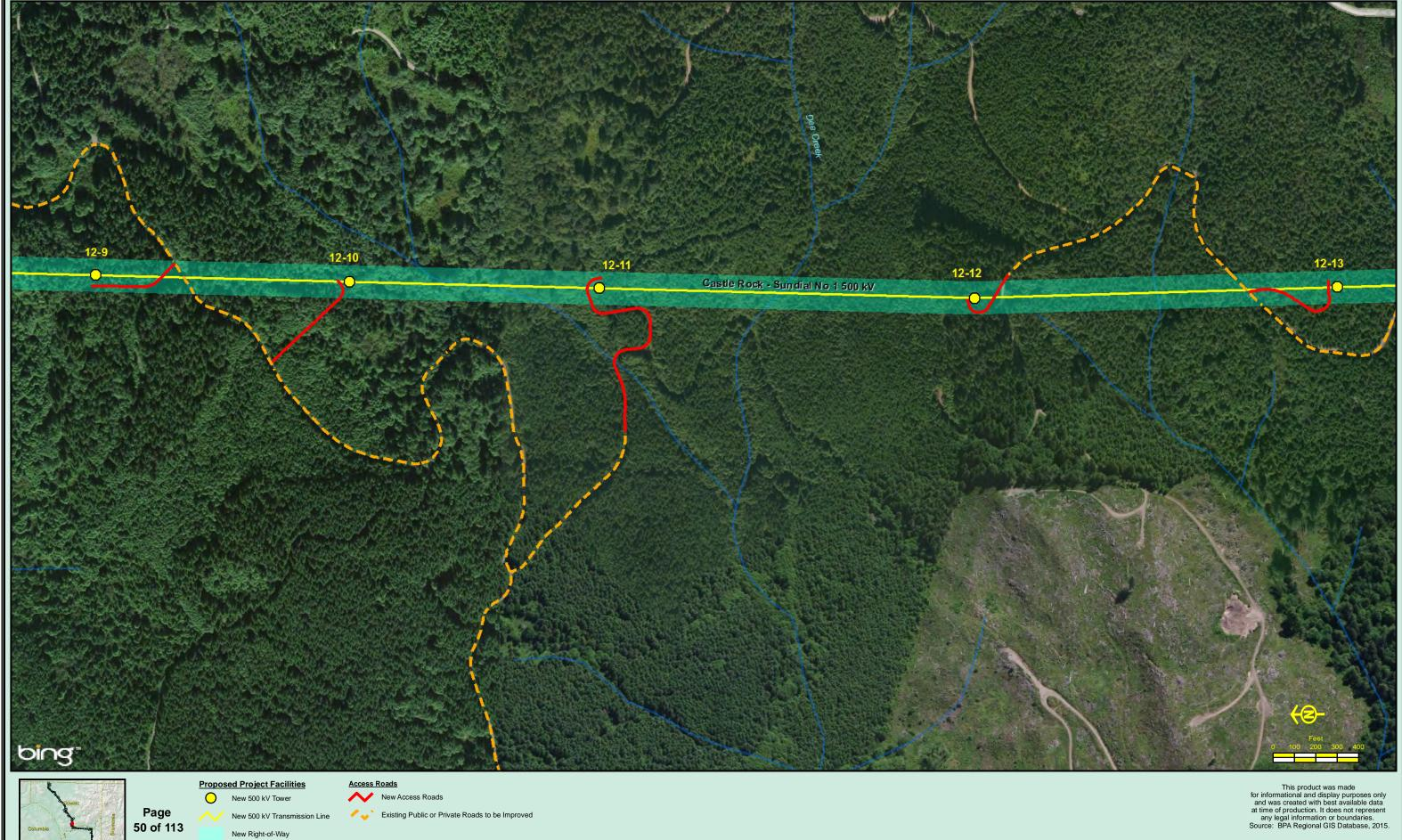
Existing Roads that could be used for Construction

This product was made for informational and display purposes only and was created with best available data at time of production. It does not represent any legal information or boundaries.

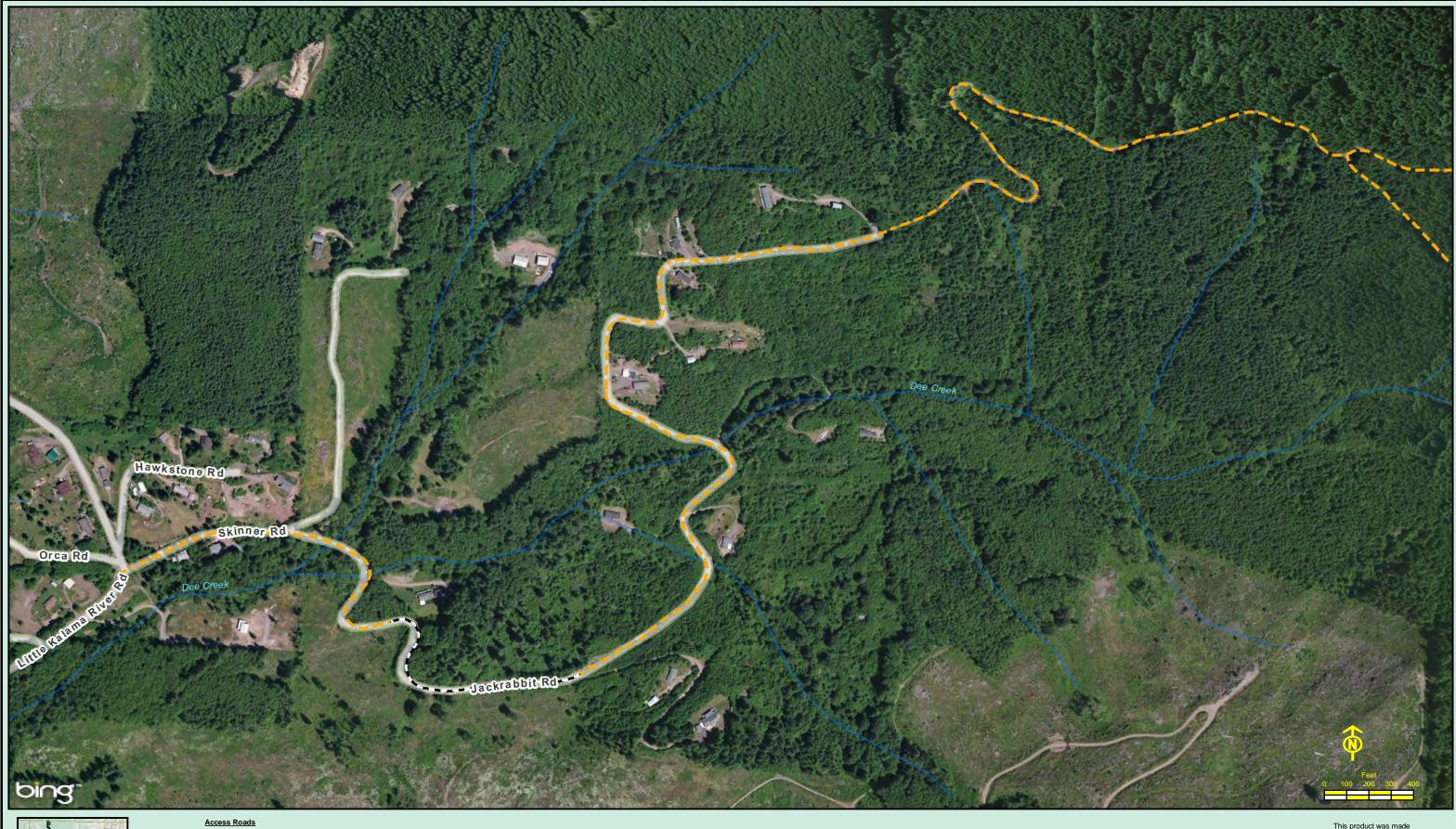
Source: BPA Regional GIS Database, 2015.

Mile: 31





Mile: 33





Existing Public or Private Roads to be Improved

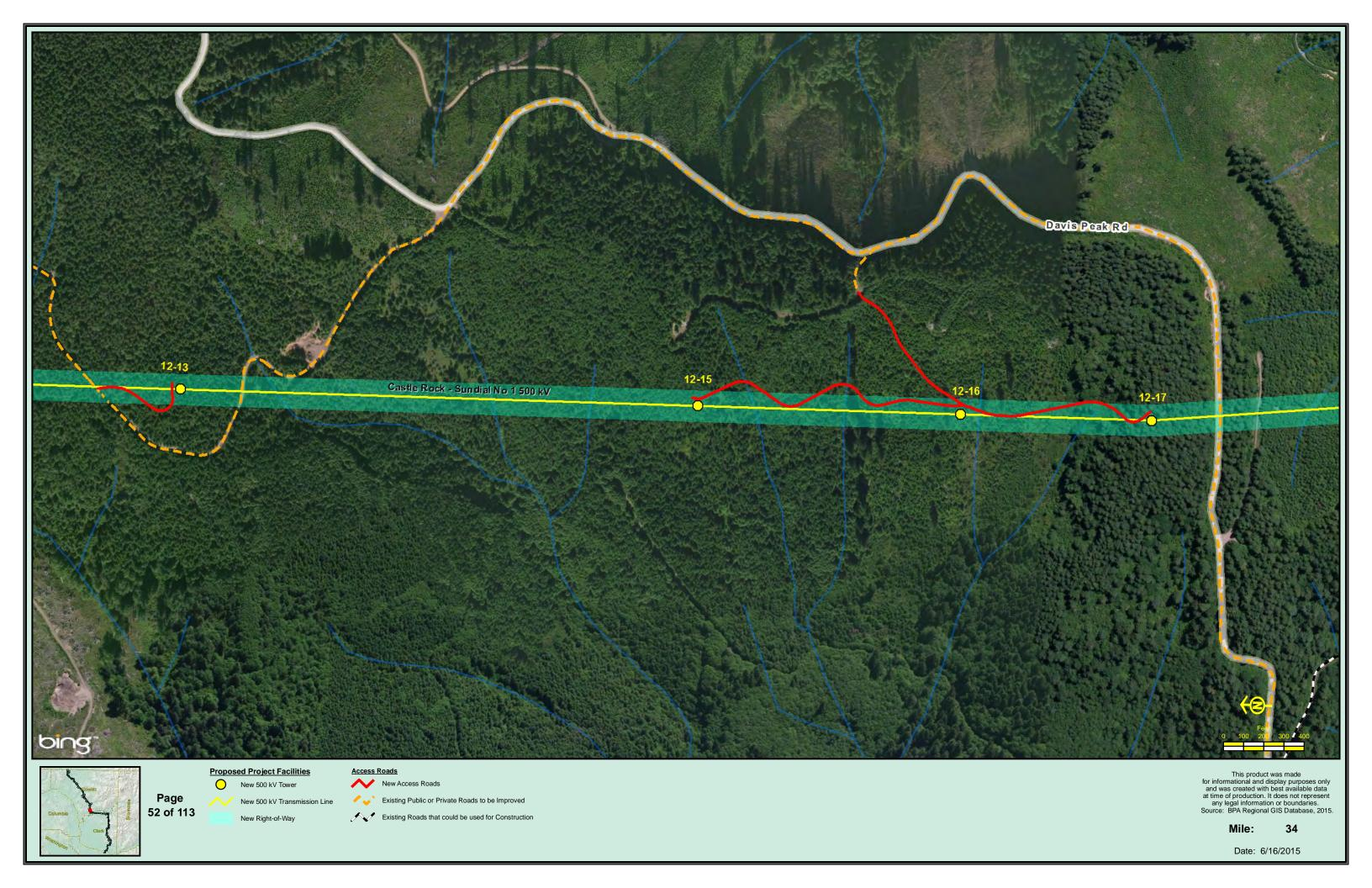
Page

Existing Roads that could be used for Construction

This product was made for informational and display purposes only and was created with best available data at time of production. It does not represent any legal information or boundaries.

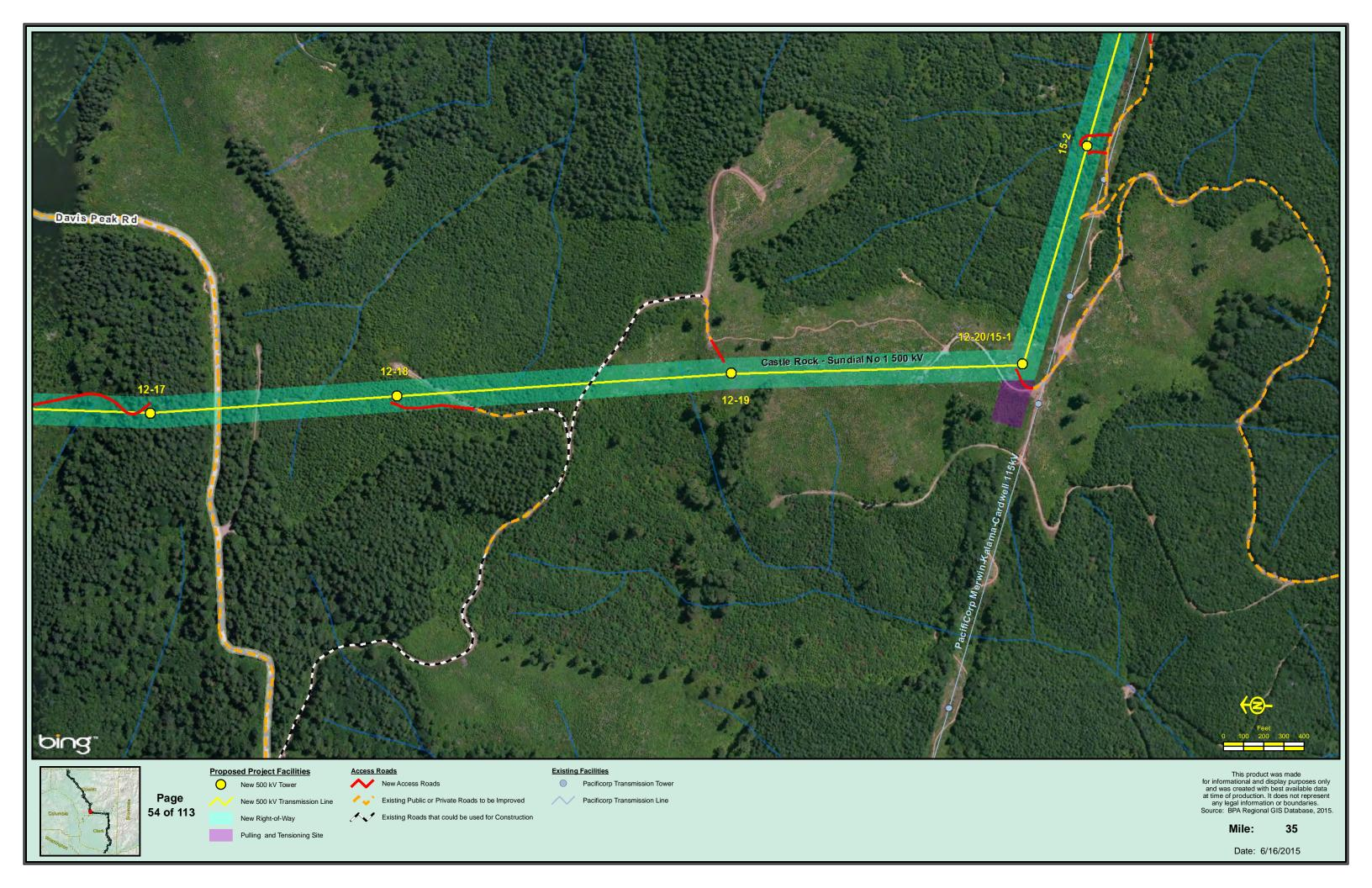
Source: BPA Regional GIS Database, 2015.

Mile: 33





Mile: 34





Mile: 35

